

on the second

ار •



the Propriat Celorgs le V.// M. Willie no Somini 072

#### THE

# PROPRIETORS' RECORDS

OF THE

# TOWN OF LUNENBURG

MASSACHUSETTS

# A PORTION OF ASHBY

1729-1833

BEING A COMPLETE TRANSCRIPT OF THE PROPRIETORS' RECORDS
AS PRESERVED IN A VOLUME OWNED BY THE TOWN OF
LUNENBURG, AND GIVEN BY WILLIAM CLARK,
ESQ., OF BOSTON, MERCHANT,
MARCH 24, 1736

COMPLED BY

WALTER A. DAVIS, CITY CLERK

FITCHBURG
PUBLISHED BY AUTHORITY OF THE CITY COUNCIL
1897

Clay

1.

## SENTINEL PRINTING COMPANY

7777

YEARELEDEELE SHIFT TO MOTERIA TOYTO

#### CITY OF FITCHBURG, MASS.

IN CITY COUNCIL, Feb. 18, 1896.

The joint standing committee on printing, to whom was referred so much of the recommendations contained in the Mayor's inaugural as relates to the appropriation of eight hundred dollars (\$800) for completing the old town records, have attended to the business committed to them, and present the following report, and would recommend that eight hundred dollars (\$800) be appropriated for the same, said sum to include the expense of copying and of printing and binding two hundred copies, and the expense of the same to be charged to incidentals.

HENRY F. ROCKWELL, Committee CHARLES H. BLOOD, FRANK C. HOYT, Printing.

In Board of Aldermen, Feb. 18, 1896.

Report read and accepted. Sent down for concurrence. Walter A. Davis, Clerk.

In Common Council, Feb. 18, 1896.

Read and accepted. In concurrence.


FRANCIS MCMURRAY, Clerk.

Mayor's Office, Fitchburg, Mass., Feb. 19, 1896. Approved.

HENRY F. ROCKWELL, Mayor.

A true copy. Attest:

WALTER A. DAVIS, City Clerk.



#### CITY CLERK'S OFFICE,

FITCHBURG, MASS., April, 1897.

Previous to the incorporation of this town, under the name of Fitchburg, in 1764, it formed a part of Lunenburg.

To begin, then, at the beginning, and acquire a knowledge of our origin, it is necessary to search into the early records of Lunenburg, in the transactions and events of which town the people who inhabited what is now Fitchburg had an equal interest and an equal share.

In Whitney's "History of Worcester County," the account of Lunenburg commences as follows:

"On the 4th of November, 1719, the General Court, at the request of a number of gentlemen, made a grant to them of this territory for a valuable consideration," etc. Who these "gentlemen" were is not known, but it is presumed they were among those whose names are preserved in the proprietors' books as the earliest settlers. The "valuable consideration" above mentioned will be made known by the terms of the grant.

Furthermore, this order, or grant of the General Court, is of great importance, for it is not only the foundation of our municipal rights, but it is the basis upon which rest all the titles to real estate in this town and Lunenburg. An exact copy of the original grant here referred to is to be found on page 7 of "The Early Records of the Town of Lunenburg," a book previously published by this city.

These two townships were designated by the committee appointed to allot and grant them out as the north and south townships. The former was afterwards incorporated by the name of Townsend, in the county of Middlesex. The south township included the present towns of Lunenburg, Fitchburg and a portion of Ashby.

The work of copying these "Proprietors' Records"

has been performed by Miss Lucy A. Hayward, assisted by Miss Edith L. Davis.

The work was necessarily somewhat delayed on account of the difficulty in translating the writing, some of which is very nearly obliterated.

In this connection I desire to extend my sincere thanks to Mrs. George W. Stone of Boston, Mass., for having rendered the cause much assistance by copying and forwarding to me the petition and bill to confirm the titles of land in Lunenburg and Fitchburg. I give these in full for the benefit of all who may be interested.

What this volume may lack in interest will be atoned for by bearing in mind that the names here recorded and the lots described are those of the original settlers of Lunenburg and Fitchburg. As such it will be a valuable companion book for "The Early Records of the Town of Lunenburg."

Among the names of the original settlers we find the name of Walter Beath, which in the other book, "The Early Records," was given as Walter Bees. The last letter was without doubt meant for an "f," being mistaken for an old-fashioned "s," and the Beef was meant for Beath, written as it sounded to the clerk.

The use of both kinds of the letter "s" in the same book and at the same time is liable to be confusing unless great care is exercised.

We believe that this book will be found to be of much service as a reference book to all persons interested in ancient records, and as showing the great amount of labor required of the early settlers in opening up this territory for civilization.

I think that all who take the trouble to read it will realize in a small degree the careful work required to copy it.

City Clerk.

Massachusetts Archives, Vol. 118, Pages 636 to 638.

Province of the Massachusetts Bay)

To his Excellency Thomas Hutchinson Esq. Captain General and Governor in chief The Honble his Majesty's Council and Honble House of Representatives of the Province aforesaid in General Court assembled.

John Taylor Representative of Lunenbourg and Fitchbourg, for and in the behalf of said Towns Humbly Sheweth,

That the Great and General Court or Assembly of said Province did on the fourth day of November 1719, Grant a Township called Turkey Hills lying South of North Town.

That the said Great and General Court did on the Seventh day of December 1719 appoint and fully Impower William Tayor, Samuel Thaxter, Francis Fullam Esqr-Capt. John Sheple, and Mr. Benjamin Whittemore a Committee to allot and grant out the Lands in said New Township called Turkey hills — and to make return of their proceedings.

That said Comtee did afterwards agreable to the order of said Court allot and grant out said New Township called Turkey hills — The said Comtee also transfered Sixty three House lotts in said Township now called Lunenburg and Fitchburg, and made return of their proceedings into the Secretary's office as appears from the Proprietors Book under the Committees own hand.

That the Return of some part of said Comtees proceedings are not now to be found in said Secretary's office, and are Supposed to have been consumed by Fire when the Court house was burnt, whereby the property of some Hundreds of the good People of this Province is rendered in some measure precarious, as they have Improved, Sold, and wholly conducted themselves by the

Copy of said Com<sup>tees</sup> proceedings as they left the same in the hands of said Proprietors Clerk and unless something further is done by this Great and General Court, to Confirm & establish the proceedings of the Com<sup>tee</sup> aforesaid agreable to their return it is greatly feared that in some future time not only the Inhabitants of said Towns but many others more remotely concerned may be led into very great difficulties & expences.

Your pet, therefore in behalf of said Towns most humbly prays your Excellency and honors would be pleased to take their case into your wise and serious consideration, and that you would be pleased to Confirm and Establish the Transfers made by the General Courts Committee aforesaid and all other their proceedings respecting said Township called Turkey hills, now called Lunenburg & Fitchburg; or otherwise grant relief in such way and manner as your Excellency and honors in your known goodness shall seem meet.

And as in duty bound shall ever pray &c.

JOHN TAYLOR in the behalf of the Towns of Lunenburg & Fitchburg.

Lunenburg 20th of June 1772.

In the House of Representatives June 22<sup>nd</sup> 1772. Read and ordered that Mr. Phillips, Col. Gerrish, Cap Farley & Cap Searl with such as the Honle Board shall join be a Committee to take this Petition into Consideration and report

Sent up for Concurrance

T. Cushing  $Spk^{\underline{r}}$ .

In Council June 22<sup>nd</sup> 1772, read and concurred, and James Otis, Sam! Dexter & Artemas Ward Esq<sup>s</sup> are joined.

Thos. Flucker Secy.

In Council Jan: 27th 1773, Read again and no answer being made to the petition ordered that James Otis, Samuel Dexter, and Artemas Ward Esq<sup>s.</sup> be a Committee to consider and report what they may judge necessary to be done thereon.

Thos. Flucker Secy

In Council January 27th 1773.

Resolved, on the Petition of John Taylor Representing Lunenbourg and Fitchbourg for and in Behalf of said Towns, that the Prayer of the Petition be so far granted as that the Proceedings of the Committee of the General Court appointed December 7th 1719, respecting the Alotment of Lands to the original Settlers and the Subsequent Transfers in Said Town, then known by the Name of South Town, be fully confirmed, and that the Petitioner have leave to bring in a bill for that Purpose.

Sent down for Concurrence Thos. Flucker Sec<sup>v</sup>

In the House of Representatives Jany. 30, 1773.

Read and Concurred. T. Cushing Spkr.

Massachusetts Archives, Vol. 118, Pages 674 to 675.

Anno Regni Regis Georgii Tertii Decimo Tertio —

An Act for Confirming the Titles & Quieting the Possessions of the Proprietors of the Towns of Lunenburge and Fitchburge. —

Whereas the Great and General Court or Assembly of this Province did on the fourth day of December Seventeen Hundred and Nineteen Grant a New Township at a Place Called Turkey Hills then Called South Town, now Lunenburge & Fitchburge which at that time was a frontier Town of Six miles Square & Said Court did on the Seventh Day of December Seventeen Hundred and Nineteen appoint and fully Impower William Taylor, Sam!! Thaxter Francis Fullam Esqr. Capt. John Shelpe & Mr. Benj. Whittemore a Committee to Allot & Grant out the Lands in Said New Town which Committee did afterwards agreable to the order of Said Court allot and Grant out said New Township & make Return

of their Proceedings into the Secretarys office as appears by the Return of the Committee under their own hands on the Proprietors Book But the Plan of Each Lot with the then possessors & Proprietors Names that had the Land Confirmed to them is not to be now found in the Secretarys office nor Elsewhere but is supposed to be Burnt among the files when the Late Court House in Boston was Consumed by fire by which means the Property of Some Hundreds of the Good People of this Province is Rendered Precarious as the Same Lands have been Brought too out of a State of Nature and been Improved between forty & fifty years and have Passed by Sales through a Great Number of hands So that without the Interposition of this Court the Present Possessors and others were in Danger of the Gratest Difficulties, Distresses and Losses Relative to their Properties in Said Towns.

For the Preventing of which

Be it Enacted by the Governor Council and House of Representatives that Said Committes Proceedings in Alloting out and Granting Said Lands in Said Newtownship now Lunenburge & Fitchburge with the Records and Transfers of Lots in Said Towns which were Delivered up to said Proprietors by order of the General Court be and are hereby Confirmed with the said Proprietors proceedings thereon Ever Since and are hereby made valid in Law to all Intents and Purposes whatsoever.

In the House of Representatives Febr. 3d 1773 Read a first time a second time Febr. 4th 1773 Read a Third time & passed to be Engrossed. Sent up for Concurance

T. Cushing  $Spk^r$ 

In Council Feby 8th 1773 Read a first & second time & passed a Concurrance to be Engrossed

JNº COTTON D. Secry

#### ERRATA.

- Page 5, fifth line. After "five Degrees and a half" insert "fouth."
- Page 9, Meadow Lot No. 2, seventh line. After "making an Angle" insert "and runing North 3 degrees Eaft 13 rod to a ftake there making an Angle."
- Page 10, Second Division No. 4. The distance on the land of John and Timothy Poole should be 160 rods, instead of 165.
- Page 17, third line. After "the House Lott" insert "and ranging on the House Lott."
- Page 18, tenth line. For "twenty five rod" read "twenty fix rod."
- Page 22. "Jonas Gibson" should be "Jonas Gilson."
- Page 32, Meadow Lot No. 2. For "faid way" read "ford way."
- Page 41, eighth line. For "30 degrees" read "30 minits."
- Page 51, Third Division, fourteenth line. For "northwest corner" read "northeast corner."
- Page 62. Timothy Gibson's house lot should be No. 33, instead of No. 38.
- Page 63, fifteenth line. For "fouth 18 deg East" read "fouth 5 deg East." The last word of the next to last line should be "fore" instead of "five."
- Page 67. The date of recording Second Division No. 71 should be "1732/3" instead of "1722/3."
- Page 76, twenty-sixth line. After "degrees" insert "Eaft."
- Page 80. "Jonas Gibson" should be "Jonas Gilson." In the last line, "24 degrees" should be "21 degrees."

## PROPRIETORS' RECORDS

OF THE

#### TOWN OF LUNENBURG.

[Folio 1]

The Minister of the Town of Lunenburgh The Reverend Mr Andrew Gardner

[Folio 12] Lunenburg November the 20th 1729.

Survayed the fecond Division No 80 belongNo 80. ing to the Ministers Lott. Begining at a pillar
of Stones Erected for the SowEast Corner and runing
north 17 degree East 125 rod to a stake there making
an Angle and runing West 11 degrees North 82 rod to
a pillar of Stones there making an Angle and runing south
12 degrees West 123 rod to a pillar of Stones there making an Angle and runing East 11 degrees south 72 rod to
Where it Began

Survayed by Nathan Haywood and approved of by the Committee viz Jofiah Willard Edward Hartwell Nathan Heywood and Jonathan Willard recorded may the 7<sup>th</sup> annoque Domini 1731

T Edward Hartwell Clerk.

Lunenburg May the 6: 1748

Meadow then furvay for Mr Andrew Gardner mead-No 3. ow Lott No three in pearl Hill meadow fo Called Containing five acres being the moft Wefterly Lott in faid meadow belonging to the ministers House Lott No one begining at a Certain pitch pine tree marked for the east Corner of faid meadow Lott and runs West thirty two Degs north twenty feven rod on Land of M<sup>r</sup> Allen and ten rod on the Land of the Honourable Andrew Oliver Esq<sup>r</sup> then it runs fouth ten Degs Weft on faid olivers Land twenty Eight rod to a ftak then it runs Eaft thirty Degs fouth on faid Allins Land twenty feven rod then it runs north thirty two Degs Eaft Chifly on the pine ridge twenty five to where it began

P Nathan Haywood Survayer

Approved of by the Committee viz Edward Hartwell Nathan Heywood and Jonathan Willard.

Recorded May the 7th 1748

7 Edward Hartwell proprietors Clerk.

#### [2] HILKIAH BOYNTON

Granted to Hilkiah Boynton by the Com-House Lot No 2 mittee appointed by the Greate and General a Lott and Grant out the Lands Within the Court to Lunenburg to Granttees House Lott Number town of Meadow Lott Number one in Lower Mulpus two and Sd meadow belongs to House Lott Number Meadow thirty fix and all the after grants and Divi-Lot No 1 fions of Land that Shall arife from faid House in Lower Mulpus. Lott No 36 from and after the feeond Division Nº 31, which 2d Division the General Courts Committee granted to James Jewell.

#### [3] EBENEZER SPRAGE of

House Granted to Ebenezer Sprage by the Com-Lot No 3 mittee appointed by the Greate and General Court to aLott and grant out the Land Within the town of Lunenburgh to Granttees fourty one acres and one Hundred and thirty rod within faid town for a house Lot bareing Number three to gether with all the rights and Divisions of Land BeLonging thereunto Begining at a stake set up for the south Corner and Runing East twenty nine Degr north one Hundred and sifty seven Rod on Lott number sour there making an Angle and Runing north twenty nine Degr West sourty sive rod there making an angle and Runing West thirty degr thirty minnits fouth one Hundred and fifty feven rod on Lot number two. there making an angle and runing fouth twenty nine Degrees Eaft fourty two rod to where it Began Survayed By Nathan Heywood and Recorded By order of the Committee viz Johah Willard Edward Hartwell Johna Hutchins Nathan Heywood Recorded March the twenty fifth day In the year of our Lord one thousand feven Hundred and thirty pr Edward Hartwell Clerk

#### Lunenburgh March the 25 1730.

2d Divition Survayed for Ebenezer Sprage a fecond Division Number fifteen the Contents of Which No. 15 is fifty nine Acres. Begining at a ftak and a heap of ftones Erected for the fouth Corner and runing north thirty three Degr Eaft on Jonathan Wheelers Lott No fourteen one hundred and fifty Rod to a heap of ftones there making an Angle and runings West thirty one Deg thirty mini north on the north town Line fixty three Rod to a ftake there making an Angle and Runing fouth thirty three deg. thirty minits West one hundred and fifty rod on Lott No 16 and fince Laid to Jonathan Dows Esqr to a Stake there making an Angle and runing East thirty one Degree thirty minits South 63 rod to where it began. Survayed by Nathan Heywood and approved of by the Committee to Witt Nathan Heywood Edward Hartwell Ionathan Willard and Josiah Willard.

Recorded December the twenty forth Day in the year of our Lord one thousand seven hundred and thirty 't' Edwd Hartwell Clerk

#### [3<sup>2</sup>] Lunenburg April the 8<sup>th</sup> 1731.

Medow Survayed for Benjamin Hutchens Claimer Lott Meadow Lott No 8 in Lower Mulpus meadows the Contents of Which is four acres and three quarters begining at a ftake which is the Northeafterly Corner of faid Lott ftanding by the brook and runing West one degree north on meadow Lott No: 9: 24 rod and a half to a ftake there making an Angle and runing fouth one degree West on Land of Walter Beeth

17 rod to a stake there making an Angle and runing East on meadow Lott No: 7: 67: rod to a stake by the brook there turning and running up the Brook to Where it began surveyed by Nathan Heywood and approved of by the Committee Josiah Willard Edward Hartwell Jonathan Willard and Nathan Heywood.

Recorded June the 14<sup>th</sup> annoque Domini 1731 † Edward Hartwell Clerk.

# [4] Samuel Johnson of

Lunenburg December the 22d 1729.

House furvayed for Samuell Johnson two House
Lotts Lotts Number sour and five the Contents of
both being ninty one acres and a quarter begining at a Pillar of stones and a stak set up for the
south Corner and runs East twenty nine degrees north
one hundred and sifty seven rod on Lott Number Six to a
Black oak tree there making an Angle and runing north
twenty nine degrees West ninty three rod there making an
Angle and runing West twenty nine degrees fouth one hundred and sifty seven rods on Lott Number three there
making an Angle and runing south twenty nine degrees
East ninty three rod on the Highway to where it began

Survayed by Nathan Heywood and approved of by the Committee Josiah Willard Jonathan Willard Edward Hartwell and Nathan Heywood

Recorded January the 23d 1770.

pr me Edward Hartwell proprietors Clerk.

### [5] John Heywood of

House Granted unto John Heywood By the ComLot No 6. mittee appointed by the Greate and General
Court to aLott and Grant out the Lands Within the
Township of Lunenburgh to Grantees Acres of
Land Within said town for a House Lott bearing number
fix together Withall the Rights and Divisions of Land belonging thereunto or shall aRise therefrom —

#### Lunenburg February the 12th 17367

Second Surveyed for John Heywood 2<sup>d</sup> Division Division No 72 Containing 62 acres Begining at a ftake set up for the southeast Corner of said Lott and runs west five Degrees and a half on his own Land 61 rod and a half to a Chesnut tree then Runs North four degrees West on land of Nathan Heywood 163 rods to a pillar of stones then Runs East 5 deg north on the Land of Edward Hartwell Esqr: 60: rod to a dry white pine tree then runs south sour Deg and a half East on Land of Benja Cory 163 rod to where it began by Nathan Heywood Surveyer approved of by the

by Nathan Heywood Surveyer approved of by the Committee viz Jofiah Willard Jonathan Willard Nathan Heywood and Edward Hartwell

Recorded February the 26th 1736/7

P Edward Hartwell Clerk

### Lunenburg Apriel the 24th 1730

3d Division Laid out by the Committee appointed 92 No 6 acres and a half of Land for a third Division for John Heywood Arifeing from House Loott No: 6: on the Southerly fide of the River. Begining at A stake set up for the Southefterly Corner by the River and Runing West 15 degs fouth 169 rod on Common Land there making an Angle and runing north 15 Degrees West 58 rod on Common Land there making an Angle and Runing East 15 Degrees north on Land Laid out to Benjamin Goodridge 152 rods there making an Angle and runing north one Degree West on faid Goodridges Lott 63 rod to a pine tree there making an Angle and Runing West 18 Degrees North on Sd Goodridges Land 64 rod to a popler tree there making an Angle and Runing by the River to where it Began

Survayed by Nathan Heywood and approved of by the Committee viz Jofiah Willard Nathan Heywood and Edward Hartwell.

Recorded December ye 5. 1732

pr Edward Hartwell Clerk.

[5<sup>2</sup>] Lunenburg May the 16<sup>th</sup> 1731.

10 Acres ½ of Land for allowance for Higway Laid out by the Committee appointed ten acres and a half of Land to John Heywood for Satisfaction for the highways going through His Lott where he now Livef.

Goulds Lott 32 rod there making an Angle and runing South on Capt Goulds Lott 32 rod there making an Angle and runing North 3degrees 30 rod there making an Angle and runing South on Capt Goulds Lott 32 rod there making an Angle and runing South on Capt Goulds Lott 32 rod there making an Angle and runing South on Capt Goulds Lott 32 rod there making an Angle and runing South on Capt Goulds Lott 32 rod there making an Angle and runing South on Common Land 46 rod there making an angle and runing North 13 deg Weft on Common Land 18 rod to Where it Began Survayed by Nathan Heywood and approved of by the Committee viz

Recorded April the 16th Anno Domini 1731.

Edward Hartwell Jofiah Willard

P Edward Hartwell Clerk

### Lunenburg May ye 27th 1731

Survayed for John Heywood Meadow Lott Meadow Lott No 5 Below Cattaconamong pond in faid town No 5. Ship the Contents of Which is 2 Acres and a half. Begining at a Certain pillar of Itones Which is the most Southerly Corner and Runing Eaft 34 Degrees North on Meadow Lott No. 6. 38 rod there Making an Angle and Runing North 36 Degrees West on Common Land 16 rod there making an Angle and Runing fouth 42 degrees West on Common Land 38 rod to apillar of Stones on the upland there making an Angle and and Runing fouth 36 Degrees East on Common Land 7 rod and a half to Where it Began furvayed By Nathan Heywood and approved of By the Committee viz Jofiah Willard Edward Hartwell Jonathan Willard Nathan Heywood

Recorded Sept the 3d 1731

7 Edward Hartwell Clerk

Lunenburg May the 17th 1729 Laid out by the Committee appointed twenty three acres and Eighty four rod of third Division Land to John Heywood arising from house Lott Number fix and adjoyning to his 2d Division and it bounds north on the abovefaid heywoods own feeond Division west on the Land of nathan Heywood, south on Lancaster old town and East on the Land of Benjamin Cory beging at a Chefnut tree marked for the fouth weft Corner of his 2d Divhon and runing fouth five degrees East forty fix rod to a pillar of stones there making a Corner and Runing Eaft twenty Degrees fouth fixty feven rod to a pillar of Stones there making an Angle and runing north five Degrees West seventy five rod to a ftake there making an Angle and Runing West five Degrees fouth fixty rod to Where it began furvayed by Nathan Heywood and approved of by the Committee viz Edward Hartwell Iofiah Willard and Nathan Heywood.

Recorded May ye 29th 1729

P Edward Hartwell Clerk.

### [6] JAMES COLBERN OF

Granted unto James Colbern by the Committee appointed by the Greate and General Court to aLott and Grant out the Lands Within the Town of Lunenburg to Grantees Within faid town for a house Lott bearing Number 7 toGether Withall the Rights and Divisions of Land and meadow that bellongs thereto or shall arise therefrom

#### Lunenburg December the 24th 1729.

House Lott
No 7.
No 7 the Contents of Which is 46 acres and
25 rod begining at stake set up for the most southerly
Corner and runing East 29 Degrees north 18 rod on
pools' Lott there making an Angle and runing north 29
Degrees West 119 rod on the High way there making an
Angle and runing West 30 degrees south 64 rod partly on
the old meeting House land there making an angle and
runing south 4 degrees West 27 rod on Hills Lott there

making an angle and runing East 21 degrees south 59 rod Cross the meadow there making an angle and runing south 10 degrees West 63 rod to where it began P nathan Heywood survayer approved of by Edward Hartwell Jonathan Willard nathan Heywood

Recorded feptember ye 16, 1737

7 Edward Hartwell Clerk

#### Lunenburg June the 26, 1729

Laid out by the Committee appointed three acres and 135 rod of Land to James Colbourn to make up what is wanting in his House Lott No 7. begining at a Certain piller of stones near to Hills House and runing north 4 degrees East 19 rod on said hills Lott there making an angle and runing East 30 degrees north 37 rod there making an angle and runing south 20 Degree east 16 rod to said Colbourns Line to where it began 44 rod

furvayed by Nathan Heywood and approved of by the Committee viz Edward Hartwell Jonathan Willard Recorded September the 16<sup>th</sup> 1737.

P Edward Hartwell Clerk

## [62] Lunenburg January the 22d 1730/1.

2d Division furvayed for James Colbern feeond Division No. 59. number 59 on the foutherly part of flat Hill the Contents of Which is 57 acres and a half Begining at a Certain stake set up for the most Westerly Corner and runing North 17 Degrees East on Land Left for a highway 62 rod to a ftak there making an Angle and Runing East 31 Degrees south on Lott Number 58 152 rod to a stake in Groton Line there making an Angle and Runing fouth 17 degrees West on faid Line 62 rod to a ftake there making an Angle and runing Weft 31 degrees north on Lott Number 60 152 rod to Where it began. Survayed by Nathan Heywood and approved of by the Committee viz Josiah Willard Edward Hartwell Jonathan Willard and Nathan Heywood

Recorded December the 27th 1732

7 Edward Harwell Clerk

### [7] The Heirs of Majer Flagg of

Granted to the Heirs of Major Eleizer Flagg by the Committee appointed by the Greate and Generall Court to alott and Grant out the Lands Within the town of Lunenburg to Granttee fourty five acres of Land Within faid town for a House Lott No Eight to Gether with all the Rights and Divisions of Land beLonging thereunto or ariseing therefrom

## January the 5th 1729

Survayed for Jonathan Pool Esq Claimer House Lott No 8 the Contents of Which is 45 Acres begining at a stake set up for the most southerly Corner and Runing East 28 Deg 30 minits north 160 rod on Burbeens Lott there making an angle and Runing north 28 Deg 30 min West 45 rod on the High Way there making an Angle and runing West 28 Deg 30 mints south 160 rod partly on Colberns Lott and partly on the ministerael Lott there making an Angle and runing South 28 Deg 30 min East 45 rod to Where it began

Survayed by Nathan Heywood and approved of by the Committee viz Edward Hartwell Jofiah Willard Nathan Heywood Jonathan Willard and Benoni Boynton

Recorded April the 16th Anno Domini 1731

P Edward Hartwell Clerk

Meadow furvayed for Jonathan poole Esq<sup>r</sup> Claimer meadow Lott No 2. in horfsmeet meadows the Contents of Which is fix acres butted and bounded as Diferibed by plan begining at a pillar of ftones and runing fouth 10 degree West 22 rod to a pillar of ftones there making an angle and runing West 38 degrees North 65 rod to a stake there making an Angle and runing East 30 degree south 63 rod to Where it began

furvayed by nathan Heywood and approved of by the Committee above faid

Recorded June the 14th 1731

P Edward Hartwell Clerk

part of the 4<sup>th</sup> division that belong to House Lott No 8 above faid is Recorded at page 56 in the second part of this book

# [7<sup>2</sup>] Jonathan Pool Esq<sup>R</sup> Lunenburg April the 27<sup>th</sup> 1730.

2d Division Laid out by the Committee appointed 180 No. 4 Acres of Land for a fecond Division No 4 and a third Division beLonging to house Lott No 8. to Ionathan Pooll Esq<sup>r</sup> Claimer in the Westerly part of said townfhip Begining at a Certain Maple tree Marked for the Northeast Corner and runing fouth 15 Deg East on Land of John and Timothy Poole 165 rod there Making an Angle and runing West 15 Deg fouth on Land of John Bewer 152 rod and on Common Land 28 rod to a stake there making an Angle and runing North 15 Deg Weft on Common Land 160 rod to a bunch of Maple trees there making an Angle and runing Eaft 15 Degree North on Common Land 180 rod to where it began furvayed by Nathan Heywood and approved by the Committee viz Josah Willard Jonathan Willard Nathan Heywood and Edward Hartwell

Recorded April the 15th in the year of our Lord one thousand seven Hundred and thirty one

🔁 Edward Hartwell Clerk

1/2 4th December the 15th 1769 Laid out by the Division Committee appointed Ebenezer Harrington Claimer fifty acres of Land in Fitchburg being one half of a forth division which did belong to the right of Eleazer flagg Poole a rising from house Lott No Eight there being two rod allowance in the Length and also in the width of it for roads going through the same.

it begins at a pine tree marked for the nor west Corner of it in the East Line of Phinehas Hartwells Land and runs south three degrees East Eighty rod bounding on said Hartwells Land all the way Excepting Eight rod which it Extends fur ther south to a heap of stones then it runs East three Degrees north bounding on Common Land one

hundred and two rod to a heap of ftones then it runs north three Degrees Weft bounding on Common Land Eighty two rod to a heap of ftones on a Large Rock by the Brook then it runs Weft three degrees fouth Bounding on Common Land one hundred and two rod to the pine tree first mentioned by Nathan Haywood furvayer

allowed of by the Committee and ordered to be Recorded

Edward Hartwell Nathan Heywood Ephraim Pearce

Recorded December the 25th 1769

† Edward Hartwell Propriator Clerk

[8] JAMES BURBEEN OF

House Lot Granted to James Burbeen by the Com-No. 9. mittee appointed by the greate and General Court to alot and Grant out the Lands Within the town of Lunenburgh to Grantees fourty five acres of Land within faid town for a house Lot bareing Number nine to Gether with all the Rights and Divisions of Land belonging thereunto and the said House Lot Bounds one Hundred and fixty Rod foutherly on Lot number ten and northerly on the highway and partly on Lot number Eight Easterly on ve high way and Westerly on the Land Left for a way It begins at a pillar of Stones and runs East twenty Eight deg North one hundred fixty rod to a pillar of ftones there making an Angle and Runing north twenty Eight Degrees West fourty five rod to a pillar of ftones there making an Angle and runing West twenty Eighty degr fouth one Hundred and fixty rod to a pillar of ftones there making an Angle and runing fouth twenty Eight degr. Eaft fourty five rod to where it began and Laid out by the committee above faid

2d Division A fecond Division Lot bareing Number one No: 1 feituate at the Noreast Corner of said town and the Contents is seventy acres and it Bounds northerly on north town Line Easterly on Groton Line southerly on

fecond Devision Westerly on fecond Division Number two beginning at a pillar of ftones and and Runing fouth feventeen degr. West one Hundred and Sixty Eight rod to to a pillar of ftones there making an Angle and Runing Weft thirty two degr North one hundred and one Rod to a pillar of ftones there making an Angle and Runing north thirty feven degr. Eaft one Hundred and fixty one rod to a pillar of ftones there making an Angle and Runing East thirty two degr. fouth fourty three Rod to where it began. furvayed by Nathan Heywood and recorded March the thirteenth day in the year of our Lord one thousand feven Hundred and twenty nine thirty by order of the Committee viz. Josiah Willard Edward Hartwell Jonathan Willard and nathan Heywood the faid fecond Division is Coupled to the House Lot above said by ve General Courts Committee

Edward Hartwell Clerk.

Lunenburg August the 18th 1729.

Laid out by the Committee appointed one
Hundred acres of third Division Land to the
Right of Mr James Burbeen Near the Moonussnouck hill
begining at a hemlock tree and Runing West fourty degr
fouth one Hundred Rod there Making an Angle and runing
North fourty degr West one Hundred and fixty Rod there
making an Angle and runing East fourty degr North one
Hundred rod there making an Angle and Runing south
fourty degr East one Hundred and fixty rod to where It
began survayed By Nathan Heywood and approved of
by the Committee viz Josiah Willard Edward Hartwell
and Nathan Heywood

Recorded March the 20th day In the year of our Lord one thousand seven hundred and twenty nine thirty

P Edward Hartwell Clerk

Meadow Laid out by the General Courts Committee Lott No 7. to Mr James Burbeen meadow Lot No feven Lying in Lunenburgh 6 acres and In that meadow Called Clay pit meadow and is Coupled to house Lott No: 9: and is Bounded northerly on Mr Allens Lott Westerly on

the Land of Ephraim Wetherbe foutherly on fd Wetherbes meadow Lott No 6 and Eafterly on the land of Joseph Page. and It begins at a stake set up for the northwest Corner and runs south twenty, nine deg. thirty min East sourteen rod to a stake there making an Angle and Runing East twenty nine Degree North 80 Rod to a stake there making an Angle and Runing North twenty nine degr. West ten rod to a stake there making an Angle and Runing West twenty seven degr south Eighty rod to where It began

Survayed by Nathan Heywood and approved on by the Committee viz Edward Hartwell Jofiah Willard and Jonathan Willard

Recorded March the twenty feventh day in the year of our Lord one thousand seven hundred and thirty.

Edward Hartwell Clerk

## [9] Joshua Hutchins of

47

To William Clark Esq<sup>r</sup> for three common rights after the fecond division, arrising from House Lotts Number three number Nineteen and Number Seventy five.

House Lott Granted unto Joshua Hutchins by the Committee appointed by the Greate and General Court to a Lot and Grant out the Lands Within the town of Lunenburgh to grantees fourty four acres and ninety two rod for a house Lot bareing number ten to gether with all the rights of Divisions of Land belonging there unto Within the township of Lunenburgh

BeGining at a pillar of ftones and a ftake fet up for fouth Corner and Runing North twenty nine Degr Weft fourty five Rod to a pillar of ftones there making an Angle and Runing East twenty Eight degr thirty minints North one Hundred and fifty nine rod to a pillar of Stones there making an Angle and Runing fouth twenty Eight Degr thirty minit Eaft fourty five rod to a ftake there making an Angle and Runing Weft twenty Eight Degr thirty min fouth one Hundred and fifty Eight rod on Wetherbes Lot to where It Began and the faid Lott Bounds Wefterly on highway northerly on Burbeens Lot Eafterly on highway

foutherly on the Land of Ephraim Wetherbe furvayed by Nathan Heywood and approved of by the Committee viz Edward Hartwell Nathan Heywood Jofhua Hutchins and Jofiah Willard

Recorded March the the twenty fifth day In the year of our Lord one thousand seven Hundred and thirty

P Edward Hartwell Clerk

2dLunenburgh February ve 23d 1729/30 Nº 29 furvaved for Jofhua Hutchins a 2d Division number twenty nine Lying Eafterly from pearl hill meadows adjoyning to the North Town Line Begining at a pillar of Stones in the north town Line Erected for the Eafterly Corner and runing fouth thirty two deg West one Hundred and forty five rod to a pillar of Stones Bounding on a fecond division there making an Angle and runing West thirty two deg North fixty seven rod to a pillar of ftones there making an Angle and runing North thirty two deg East one Hundred and and fourty five rod to the north town Line Bounding on unDevided Land making an angle and runing Eaft thirty two deg fouth fixty feven rod on the North town Line to Where Survaved by Nathan Heywood and approved of by the Committee viz Josiah Willard Edward Hartwell and Joshua Hutchens

Recorded october the twenty third Day in the year of our Lord one thousand seven Hundred and thirty

P Edward Hartwell Clerk.

Lunenburgh April the 23d 1729 Laid out to William Lawrance by the Committee appointed by the proprietors fourteen acres and one Hundred and forty Eight rod of third Division Land to the right number Eleven on the Northerly side of Mulpus, begining at a pillar of Stones and runing North twenty sive deg East forty rod to a pillar of stones there making an Angle and runing West thirty sold to a pillar of stones there making and an Angle and runing West thirty seven deg North sifty six rod to a pillar of stones there making an Angle and runing west forty deg south ten rod there

making an Angle and runing fouth Eight teen deg weft twelve rod there making an Angle and runing Eaft thirty three deg fouth ninety four rod to Where it began furvayed by Nathan Heywood and approved of by the Committee viz Edw<sup>4</sup> Hartwell Benoni Boynton and hilkiah boynton this plan comprehending fome meadow of John hills

recorded october the 21st Anno domini 1730 by me Edward Hartwell Clerke

#### [9<sup>2</sup>] Lunenburg January the 11<sup>th</sup>: 1730/31

Survayed for Jofhua Hutchins meadow Meadow Lott Lott Number 4 In uper mulpus meadows the No. 4 contents of Which is 5 acres begining at a Mulpus Certain red oak tree marked for the fouth Corner and runing North 2 degrees Eaft on Meadow Lott Number three 50 rod to a stake there making an Angle and runing Weft 16 degrees north 20 rod to a ftake there making an Angle and Runing fouth 1 degree Eaft on Meadow Lott No 5 48 rod to a pillar of ftones there Making an Angle and runing Eaft 27 degres fouth 18 rod to Where it Began furvayed by Nathan Heywood and approved of by the Committee viz Edward Hartwell Jofiah Willard Jonathan Willard and Nathan Heywood.

Recorded December the 29<sup>th</sup> annoque Domini 1731

\*\*Bedward Hartwell Cler\*\*

### [10] WILLIAM LAWRANCE of

Lunenburgh December the 24th 1729

5 Acres
Mulpus
falls
Laid out by the Committee appointed five
acres of Land at Mulpus falls to Ephraim
Wetherbe Claimer to make up what is Wanting his house Lots number eleven and number twelve

Begining at a pillar of ftones and a Cartain chery tree near the falls and Runing fouth fourty three degr Weft Six rod on Cap<sup>t</sup> Gould there making an Angle and Runing West five degr fouth twelve rod to a pine tree on Cap<sup>t</sup> Gould there making an Angle and Runing Eaft twenty fix deg<sup>r</sup> fouth twenty two rod there making an Angle and

Runing North thirteen deg<sup>r</sup> Weft fifteen rod and a half to the fore mentioned Cherry tree thence runing North twelve deg<sup>r</sup> Weft thirty one rod on Cap<sup>t</sup> Gould there making an Angle and Runing Eaft twenty five deg<sup>r</sup> fouth fourty fix rod on Auftan to a black oak tree there making an Angle and Runing fouth thirty rod on fifk to a pine tree there making an Angle and Runing north thirty feven deg<sup>r</sup> Weft to a white oak tree thirty nine rod there making an Angle and Runing fouth fourty three degr Weft to where It Began

Survayed by Nathan Heywood and approved by the Committee viz Edward Hartwell Jonathan Willard and Jofiah Willard

Recorded March the twenty fourth day in the year of our Lord one thousand seven Hundred and thirty

7 Edward Hartwell CLerk.

House Lott

No 11

12

Court to a Lot and grant out the Lands within the township of Lunenburgh to Grantees fourty four acres and a quarter of Land Within faid town for a house Lott bareing Number Eleven to gether With all the rights and Division of Land Belonging thereunto

Lunenburgh December the 11th 1729 Survayed for Ephraim Wetherbe Claimer two Houfe Lotts and a meadow Lott the number of the houfe Lotts are Eleven and twelve the Contents of both is Eighty four Acres and three quarters.

Lott Number twelve begins at a Small Elm tree at the End of the meadow Lott and runs Weft twenty nine Degr fouth on aftains Lot one hundred and fixty four rod to a ftake there making an Angle and Runing north twenty nine Degr Weft Eighty five rod and a half to a ftake Crofs both the Lotts there making an Angle and runing Eaft twenty Eight Degr thirty min North one hundred and fixty five rod on Hutchins Lott there making an Angle and runing fouth thirty feven Degr Eaft fourty fix rod on the Highway to a Chefnut tree there making an Angle and Runing fouth twenty Eight Degr thirty min

East fourty rod and a half to Where It Began, the meadow Lott begins at a ftake in the End of Meadow the House Lott Eight rod and two rod on auftins Lott there making an Angle and Runing Eaft twenty nine Degr North on Auftins and pages meadow Eighty rod there making an Angle and runing North twenty nine Degr West on Joseph Page ten rod there making an Angle and Runing twenty nine Degr fouth Eighty Rod to Where it Began the Contents of the Meadow Lott is five acres furvaved by Nathan Heywood and approved of by the Committee viz Iofiah Willard Edward Hartwell Nathan Haywood Jonathan Willard and Jofhua Hutchens Recorded march the twenty fifth Day In the year of our Lord one thousand seven Hundred and thirty

7 Edward Hartwell Clerk.

#### [11] PHINEAS PARKER OF

House Granted to Phineas Parker By the Com-Lott No 12. mittee appointed by the greate and General Court to a Lott and Grantt out the Lands Contained Within the township of Lunenburg to Grantees fourty acres and a half of Land Within faid town for a House Lott Baring Number twelve to gether With all the Rights and Divisions of Land Belonging thereunto

#### Lunenburgh January the 10th 1729/30

2d Division Survayed for Robart Ffyse Claimer a second No 41. Division number 41 Laid out by the General Courts Committee to Phineas Parker and Coupled to house Lot number twelve Begining at a pillar of stones Erected for the North west Corner and runing East thirty two Degr south sourty sive rod on Burbeens Lott there making an angle and Runing south seventeen degr West one Hundred and sifty three rod on Groton Line there making an angle and runing West thirty two deg north one Hundred and ten rod there making an Angle and Runing north sourty one degr thirty min East one Hundred and sifty one rod to Where it began the Contents of this Lott is seventy one acres and one hundred and sifteen

rod furvayed by Nathan Heywood and approved of By the Committee Edward Hartwell Jofiah Willard Jonathan Willard and Nathan Heywood

Meadow
No 4
Lower
Mulpus
Number twelve Lying in Lower Mulpus meadows
Weft Corner and runing Eaft twelve Degr thirty Min fouth
fifty rod and a half there making an Angle and Runing
Eaft thirty degr north twenty five rod there making an
Angle and Runing Weft twelve degr thirty min north
Eighty four rod there makeing an Angle and runing fouth
twenty feven degr Eaft twenty two rod to where it Began

furvayed by Nathan Heywood and approved of by the Committee viz Jofiah Willard Jonathan Willard Nathan Heywood

Recorded march the twenty fift day in the year of our Lord one thousand seven Hundred and thirty by me

Edward Hartwell Clerk.

## Lunenburgh August the 12th 1729

Laid out Phineas Parker by the Commit-3d Division tee appointed one Hundred and twenty Acres of third Division Land belonging to House Lot number twelve and is on the fowwesterly part of the apple tree Hill begining at a pillar of ftones Erected in Mr Pages Line and Runing North Eight Degr Eaft one Hundred and thirty three rod on faid Line to faid Pages nor weft Corner there making an Angle and Runing West Eigh degr North one Hundred and fifty rod to a pillar of ftones there making an Angle and Runing fouth Eight Degr West ninety four rod Crossing the River twice at an Elme tree there making an Angle and Runing fouth thirty feven degr Eaft fifty four rod to a With hazele tree there making an Angle and runing East Eight degr fouth one Hundred and thirteen rod to Where it Began

furvayed by Nathan Haywood and approved of by the Committee viz Edward Hartwell Nathan Heywood and Hilkiah Boynton — Recorded march the twenty fifth day In the year of our Lord one thousand seven Hundred and thirty

† Edward Hartwell Clerk

#### [ $11^2$ ] Lunenburg november $y^e$ 29 1731.

Laid out by the Committee appointed ten acres of fourth Division Land to Robart Fysse Claimer south from his third Division and adjoyning thereto fixty rod and all the other Lines are bounding on the River and the ten acres is allmost all Entervail

Land furvayed by nathan Heywood and approved of by the Committee to witt Jofiah Willard Jonathan Willard and Edward Hartwell

Recorded march the 22d: 1731/2

† Edward Hartwell Clerk.

#### Lunenburg November the 30th 1731.

4th Divition Laid out by the Committee appointed fev-Land. enty acres of fourth Division to Robert Fysfe Claimer the right arifing from house Lott No 12 and also the ten acres a bove faid is Laid out upon the faid right No 12 the feventy acres begins at a Certain Elm tree marked for the fouth west Corner of his own third Divifion and runs north 8 deg weft on sd third Division feventy feven rod to a pillar of ftones there making an Angle and runing Weft 27 Deg north 56 rod to a black oak tree there making an Angle and runing Weft 10 Degrees north on Land of Mr thurstin 80 rod to a pillar of ftones there making an Angle and runing fouth Eight Degrees West on Common Land 86 rod to a maple tree there making an Angle and runing East 12 Degrees fouth 133 rod to Where it began

furvayed by Nathan Haywood and approved of by the Committee viz Jofiah Willard Edward Hartwell and Jonathan Willard

Recorded March the 22<sup>d</sup> anno Domini 1731/2

this Land Lyeth on the northerly fide of the Role ftone hill --

#### [12] DANIEL AUSTAIN

House Lott No 13 Granted to Daniel Austain by the Committee appointed by the Great and General Court to a Lott and and grant out the Lands within the township of Lunenburgh to Granttees forty three acres and a quarter within faid town for a House Lott No thirteen to Gether with all the Rights and Divisions of Land be Longing thereunto

Lunenburgh february the 28th 1729/30.

Meadow Survayed for Daniel Auftain His House No 4 Lott Number thirtteen the Contents of Which is forty three Acres and a quarter also Laid by the committee a piece of Land adjovning to make up what is Wanting in his house Lott, also survayed his meadow Lott the Contents of which is fix acres and a quarter they jovning to gether beginning at heape of stones which is ve fouth eafterly Corner and runing North twenty nine Degrees West forty three rod to a stake there making an angle and Runing Eaft twenty Eight degrees North on Wetherbes Lott one hundred and fixty three rod to a heep of ftones there making an Angle and Runing fouth twenty nine degrees Eaft on Wetherbe meadow two rod there making an Angle runing Eaft twenty nine degrees north on the faid wetherbes meadow fixty Eight rod there making an Angle and runing fouth Eleven degrees Eaft on Joseph Pages meadow twenty one rod to a ftake there making an angle and Runing West twenty fix degrees fouth on John fifks meadow forty five rod to a white oke tree there making an Angle and runing fouth thirty degrees West ninteen rod to the End of the Hous Lott there making an Angle and runing fouth twenty nine degrees East Eleven rod to a ftake there making an Angle and Runing West twenty nine degrees fouth one Hundred and fixty three rod to where it began

Survayed by Nathan Heywood and approved of by the Committee viz Edward Hartwell Nathan Heywood Jofiah Willard and Jonathan Willard

Recorded August the feventh Day in the year of our Lord one thousand seven Hundred and thirty

by me Edward Hartwell Clerk

Lunenburgh April the 23<sup>d</sup> 1729.

third Division Laid out for Daniel Austin by the ComLand mittee appointed to the right thirteen one
hundred and nineteen acres and forty rod of third Division Land Lying on the Northerly sid of Mulpus begining
at a pillar of stones and Runing East twenty five degrees
fouth one Hundred and Eighty rod to a pillar of Stones;
there making an Angle and Runing north twenty sive
degrees East one Hundred and six rod to a pillar of stones
there making an angle and Runing west twenty sive Degrees North one Hundred and Eighty rod to a pillar of
stones, there making an Angle and Runing south twenty
sive Degrees West one Hundred and six rod to where it
began.

furvayed by Nathan Heywood and approved of by

Edward Hartwell Benoni Boynton and Hilkiah boynton

Recorded August the feventh Day in the year of our Lord one thousand seven Hundred and thirty

7 Edward Hartwell Clerk

# [12<sup>2</sup>] Lunenburg march the $23^{d}_{0}$ 1730 — —

2d Division furvayed for Daniel Auftin 2d Division No No 50. 50 the Contents of which is 56 acres and three quarters Cituate and Lying on flat hill—Begining at pillar of ftones Erected for the fouth Corner and runing north 17 degrees East on Land of Archeebild mae-fedrich 150 rod to a stake and heep of stone there making an Angle and runing West 32 degrees north 61 rod to a pillar of stones there making an Angle and runing south 18 degrees West on Lott No. 51: 149: rod to a stake there making an angle and runing East 31 degree south 64 rod to Where it Began

furvayed by Nathan Heywood and approved of by the Committee viz Jofiah Willard Edward Hartwell Jonathan Willard Nathan Heywood.

Recorded august the 16<sup>th</sup> annoque Domini 1731 7) Edward Hartwell Clerk.

## [13] SAMUEL PAGE.

Granted to famuell Page by the Committee appointed by the Greate and General Court to aLott and Grant out the Lands within the Town of Lunenburg to Grantees one hundred and Eleven acres and one quarter for two House Lotts within said Township for two House Lotts namly sifty one and sifty two togather with all the Divisions of upland and meadow that belong thereto or shall arise therefrom within the township of said Lunenburg.

Lunenburg october the 26th 1747 furvayed House Lott No: 51 for the Heirs of Mr Samll Page above faid 52 Late of sd Lunenburg Deceased the two House Lotts which The faid famuell Page Died Poffeft of being Number fifty one and fifty two the Contents of Bouth being one hundred and Eleven acres and a quarter there being forty five pearch taken out by the town for a town way as pict out by this plan faid Lotts Begins at a Certain white oak tree marked for the fouth west Corner of faid Land and runs north twenty three Degrees West on Capt Jonathan Willard and on the Town road and Robert Clarks Land one hundred and thirty feven rod to a Little walnut tree then it Runs East twenty nine Degrees north on faid Clarks Land one hundred and fifty rod to a pillar of ftones then it Runs fouth one Degree East on Land belonging to the Heirs of Jonas Gibson Deceased two hundred and Eight rod to a pillar of ftones on the Back fide of Aaron Browns fhop then it Runs then it Runs West Eight Degrees north on the Town Road feventy four Rod to where it begun

Nathan Heywood furvayor and allowed on and ordered to be put upon Record by the Committee viz Nathan Heywood Edward Hartwell and

December ye 4th 1747 then Recorded

7 Edward Hartwell proprietors clark

[13<sup>2</sup>] Lunenburg, April the 14<sup>th</sup> 1729.

And Division Laid out to famuell Page by the Committee Eighty acres and fifty rod of third Division Land at the apple tree hill the Right arising from

House Lott No fifty one beginning at a pillar of stones and runing East nine Degrees north Eighty one rod to a pillar of stones there making and an angle and runing south nine Degrees west Eighty two rods to a pillar of stones there making an Angle and runing West ten degrees south Eight rod there making an Angle and runing south ten degrees East twenty one rod there making angle and runing south nine Degrees West sifty one rod there making an Angle and runing West nine Degrees North Eighty one rod there making an Angle and runing north nine Degrees East one hundred and sixty rod to where it began

Nathan Heywood furvayer

approved of by the Committee viz Jofiah Willard Benoni Boynton Ifaac Farusworth

Recorded the 19<sup>th</sup> Day of may Annoque Domini 1729 p<sup>r</sup> Edward Hartwell Clerk.

Lunenburg october the 26th 1747.

furvaved fecond Division Number fixty two 2d Division No. 62 arifing from House Lott Number 51 and is the most northerly Lott which is in the possession of Mofes Mitchel and nathaniel Page and Contains fixty two acres and one hundred and thirty Eight rod it begins at a pillar of ftones which is the most foutherly Corner of faid Lott and runs north fixteen Degrees Eaft on Land Left for a highway fixty four rod to a pillar of ftones then runs West twenty nine degrees north on Land of William Alexander one hundred and fixty two rod to a pillar of ftones then runs fouth fixteen Degrees West on Land of Robert Clark fixty four rod to a pillar of ftones then it Runs East twenty nine Degrees fouth on fecond Division No 61 - one hundred and fixty two rod to where it began

furvayed by Nathan Heywood and allowed by the Committee Nathan Heywood Edward Hartwell December the 4<sup>th</sup> 1747. then Recorded

7) Edward Hartwell proprietors Clerk

the other Land of  $M^r$  famuell page are Recorded in the fecond part of this Book at page 41

#### [14] THOMAS HILL.

House Lott Granted to Thomas Hill By the Committee No 15 appointed By the Greate and General Court to alott and Grant out the Lands Within the township of Lunenburg to Granttees 47 acres & 138 rod for House Lott Number fifteen the meadow Lott in said House Lott together withall the Rights and Divisions of upland and meadow within the Township of Lunenburg that belongs to or shall arise from said Lott

April the 5<sup>th</sup> 1743. furvayed for John Hill of Boston Esq. Claimer House Lott No 15 the meadow Lott within said Lott and is bounded as followeth to witt Westerly on Land of Samuell Davies southerly on ye ministerial House Lott Easterly partly on the said ministerial House Lott and partly on ye Land of James Colbern Robert Speer and Abel platts and northerly on Northfield road so Called Begining at a stake set up for the southeast Corner and runs West forty Six rod to a stake and heap of stones then runing north one hundred and sifty Eight rod to a stake and heap of stones then runing East sifty one rod to a stake and heap of stones then runing south two degrees West one hundred and sifty nine rod to where it began

furvayed by Jonathan Hubbard Ju<sup>r</sup> allowed and approved of By the Committee and ordered to be recorded viz

Edward Hartwell Hilkiah Boynton Nathan Heywood Jonathan Willard

Recorded November ye 11th 1743

7' Edward Hartwell Clerk

Lunenburg September the 2d 1729.

Laid out to Zacheas Hill one hundred and twenty Eight acres and ninety rod nine acres being to make up what is wanting in his House Lott begining at a Crotched oak tree and Runing south 5 degrees West 121 rod to an oak tree there making an

angle and Runing Eaft five Degrees fouth one hundred and feventy rod there making an Angle runing North five Degrees Eaft one hundred and twenty one rod on John Hills Lott there making an Angle and Runing Weft five Degrees North one hundred and feventy rod to where began partly on Capt Willards Land and partly on undevided Land furvayed by Nathan Heywood and approved of by the Committee viz Edward Hartwell Isaac Farnsworth and Jonathan Willard

Recorded october the 22d 1742

7 Edward Hartwell proprietors Clerk

# [14<sup>2</sup>] Lunenburg June the 17<sup>th</sup> 1730

2d Division Survayed for Thomas Hill 2d Division No No 32 32. the Contents of Which is 54 Aeres begining at a stake and heep of stones Which is the southerly Corner and Runing West 31 deg 30 minits north 57 rod there there making an Angle and runing North 30 Deg. East on Lott No 31. 152 rod there making an Angle and Runing East 31 deg 30 min south on the North range of Lotts 57 rod there making an Angle and Runing south 30 Deg West on Lott No 33. to Where it Began.

furvayed by Nathan Heywood and approved of By the Committee to Witt Jofiah Willard Edward Hartwell Jonathan Willard and Nathan Heywood.

Recorded May the 26, 1732

P Edward Hartwell Cler.

# Lunenburg April ye 28th 1731

4th Division Laid out by the Committee appointed 86 acres of Land to Zacheus Hill Claimer in the Westerly part said township for a sourth Division arising from house Lott No 15 adjoyning to sacheus Hills third Division beging at a Certain pillar of stones in the Line of said 3d Division and runing East 5 deg south on stated Division 76 rod to a maple tree there making an Angle and and Runing north 5 deg East on Land of William Clark Esqr 238 rod to a pillar of stones there making an Angle and runing West 35 deg south on stated Land 59 rod

to a ftake and heap of ftones there making an Angle and runing fouth 12 deg Weft on land of thomas Heale Esq<sup>r</sup> and David Wait 108 rod to where it Began. Survayed by Nathan Heywood and approved of by the Committee viz Jofiah Willard Edward Hartwell and Jonathan Willard Recorded May the 26<sup>th</sup> 1732

P Edward Hartwell Cler

May the 26<sup>th</sup> 1744, we whose Names are under written making search and taking a Critical survay of the fourth Division above pland viz Zacheus Hills and finding wanting in measur Eight acres and an half and have therefore Laid out said Eight acres an a half on the south side of of said Hills 3<sup>d</sup> Division an hundred and seventy rod in Long and Eight rods wide to make up said Desicient Lott

7 Nathan Heywood furvayor

approved of by the Committee viz Edward Hartwell Nathan Heywood an

May the 28th 1744 Recorded P

Edward Hartwell proprietors Clerk

## [15] THOMAS KIMBAL

Granted to Thomas Kimbal by the Committee appointed by the Greate and General Court to a Lott and Grant out the Lands Within the town of Lunenburg to Grantee acres for a house Lott bearing No 16 to gether with all the rights and Divisions of Lands belonging thereto or ariseing therefrom.

## Lunenburg March ye 24th 1729/30

2d Division furvayed for Thomas Kimbal a fecond Di-No 24 vision No 24 the Contents of Which is fifty two acres and a quarter

Begining at a ftak and a heap of ftones Erected for the South Corner and runing north twenty Eight Deg Eaft on Lott number twenty three one hundred and fifty rod to a ftak there making there making An Angle and Runing Weft thirty one deg thirty minits north on the North town Line fifty six rods to a ftake there making an Angle and runing fouth twenty nine degrees West one hundred and fifty rod on Lott No 25 there making an Angle and runing East thirty one degree thirty minits south fifty seven rod and a half to Where it began

Survayed by Nathan Heywood and approved of by the Committee viz Jofiah Willard Edward Hartwell Jonathan Willard and nathan Heywood

Recorded march the 26. annoque Domini 1731

7 Edward Hartwell Clerk

## [16] Jonathan Woodman.

Granted unto Jonathan Woodman by the Committee appointed by the Greate and General Court to a Lott and Grant out the Lands Within faid town to Granttees for a house Lott to gether Withall the rights and Divisions of Land be Longing there to or arising there to from

#### Lunenburg March the 25th 172930

2d Division Survayed for Capt Jonathan Woodman a No 40 fecond Division Lott No 40: Lying near perhams meadow the Contents of which is 51 acres and a half Begining at a Certain White oak tree ^ marked for the fouth west Corner and Runing West to a White oak tree 54 rod Bounding Chifly on Capt Joseph Goulds first Divifion there making an Angle and runing Weft 31 deg 30 minits North 8: rod to a ftake there making an Angle and runing north 27 Degrees East: 157: on Brewers Lott to a ftake there making an Angle and runing East: 31: deg: 30: minits fouth on fecond Division Land: 60: rod to a read oak tree there making an Angle and runing South 29 Degrees West on Goulds Lott: 128 rod to Where It began

Survayed by Nathan Heywood and approved of by the Committee viz Jofiah Willard Edward Hartwell Jonathan Willard and Nathan Heywood.

Recorded october the 11<sup>th</sup> annoque Domini 1731:

\*\*Bedward Hartwell Cler\*\*

[16<sup>2</sup>] Lunenburg May the 21<sup>st</sup> 1737

2d Division Survayed for Coll? Josiah Willard Claimer No 82. 2d Division No 82 (arising from House Lott No 5.) now in possession of Capt Jonathan Woodman Containing 55 acres Begining at a Certain Red oak tree marked for the Easterly Corner of said Woodmans other Division and runs south 32 deg West on said Division 128: rod to a White oak tree then runs East 105 rod bounding partly on Capt Joseph Gould partly on Jonathan Dows Esqr and partly on John White to a hemLock tree then runing north 28 deg 30 min East on Jonathan Wheeler 75 rod to a White oak tree thence runing West 31 deg 30 min north on the north range. 86. rod to Where it began

approved of Edward Hartwell Jofiah Willard and Jonathan Willard Committee

Recorded may the 23d 1737

P Edward Hartwell Clerk

#### June 21ft 1773.

Laid out by the Committee appointed twenty four acres and an half of Land in Fitchburg to George Kimball Claimer to make up what is wanting in the fecond Division Lott number forty it being an Equivelent therefor It Begins at a beach tree marked and stands on the northry side of the Road that Leads up to Benjamin Frosts Dwelling House and in the Easterly Line of said Frosts Land and runs East three Degrees north bounding on Common Land seventy rod to a heap of stones thence north three Degrees West Bounding on Common Land sifty-six rod to a heap of stones thence West three degrees fouth on Common Land seventy rod to a heap of stones By the Brook which is said Frosts north east Corner then it runs south three degrees East Bounding on said Frosts Land sifty six rod to where it began

furvayed by Nathan Heywood and approved of and ordered to be Recorded by us Nathan Heywood Ephraim Pearce and Eleazer Houghton Committee

Recorded June the 25th 1773

By me Edward Hartwell Proprietors Cleark

## [17] SAMUEL WARREN.

## [18] Josiah Bailey.

Granted unto Josiah Bailey House Lott House Lott nomber nineteen within the town of Lunen-No 19 burg by the Committee appointed by the Great and General Court to alott and Grant out the Lands Within faid town it Being forty two acres and one hundred and thirty nine rod to gather With all the rights and Divisions that belong thereto or fhall arife there from and the faid House Lott Begins at a heap of ftones Which is the Norwest Corner and runing fouth 1 degree West on John Hills Lott 154 rod there making an Angle and runing Eaft on Woborn farm 44 rod and ½ to a Chefnut tree there making an Angle and and runing North one Degree East on Lott Number 18. 154 rod there making an Angle and runing Weft 44 rod and a half to Where it Began

Survayed by Nathan Haywood and approved of By the Committee viz Jofiah Willard Edward Hartwell Jonathan Willard and Nathan Heywood

Recorded march ye: 1: 1733/4

P Edward Hartwell Clerk

# [18<sup>2</sup>] Lunenburg January the 11<sup>th</sup> 1730/31

Meadow Survayed for Jofiah Bayley meadow Lott Lott No 3. Number 3 in uper mulpus the Contents of Which is 6 acres and (114) rod Begining at red oake tree marked at the fouth Corner and runing Eaft 27 Degrees North on the upland thirty three rod to a pine tree there making an Angle and Runing North 9 West on Meadow Lot No. 2 37 rod to a pillar of Stones there making an Angle and Runing West 10 degrees fouth by the upLand 15 rod to a pine tree there making an angle and runing Weft 16 degrees North 7 rod and a half to a ftake there making an Angle and Runing fouth 2 Degrees Weft on Meadow Lott No: 4: 50 rod to Where It Began

Survayed by Nathan Heywood and approved of By the Committee viz Jofiah Willard Jonathan Willard Edward Hartwell and Nathan Heywood.

Recorded December the 29th: 1731:

7 Edward Hartwell Cler

#### Lunenburg March the 24th 1729/30

2d Division Survayed for Josiah Bailey a second Division No 23. No. 23. the Contents of Which is 52. Acres and a quarter

Begining at a ftake and a pillar of ftones Erected for the fouth Corner and Runing North 28 Degrees Eaft on Lott No 22 150 rod to a ftake there making an Angle and runing West 31 deg 30 minits north on the north town Line 56 rod there making an Angle and Runing fouth 28 degrees West on Lot Number twenty four 150 rod to a ftake there making an Angle and runing Eaft 31 degree 30 minits fouth 57 rod to Where It Began.

Survayed By Nathan Heywood and approved of By the Committee viz Jofiah Willard Jonathan Willard Nathan Heywood and Edward Hartwell

Recorded December the 29<sup>th</sup> annoque Domini 1731 7' Edward Hartwell Cler

# [19] John Hill

House Lott Granted to John Hill By the Committee 20. appointed By the Greate and General Court to aLott and Grant out the Land Within the Township of Lunenburgh to Granttees fourty one acres and: 139 rod of Land Within said Township for a house Lott baring Number twenty to gether With all the Rights and Divisions of Land belonging thereunto

Lunenburg June the 12th 1730 furvayed for John Hill House Lott Number twenty the Contents of Which is fourty one Acres and 139 rod. Begining at a heap of stones Which is the North east Corner and Runing south one Degree West on Josiah Baleyes Lott one Hundred and fifty four rod there making an Angle and Runing West fourty three rod and a half on Woborn farm there Making an Angle and Runing North one Degree East on Calfs Lott one hundred and fifty sour rod there making an Angle and runing East on Northfield road sourty three rod and a half to where it began survayed by Nathan Heywood and approved of by the Committee viz Josiah Wil-

lard Jonathan Willard Edward Hartwell and Nathan Heywood

Recorded December the feventeenth Day in the year of our Lord one thousand seven hundred and thirty

Edwd Hartwell Clerk

## Lunenburgh June the 17th 1730

2d Division furvayed for John hill fecond Division 33. Number thirty three the Contents of Which is fifty three acres and a half. Begining at a stake and and heep of ftones Which is the Southerly Corner and Runing West thirty one Degrees thirty minits North fifty fix rod and a half there making an angle and Runing north thirty degrees East on Lott Number thirty two one Hundred and fifty two rod there Making an Angle and Runing Eaft thirty one Degrees thirty minits fouth on the North range fifty fix rod and a half there making an Angle and runing fouth thirty degrees West on Lott Number thirty four one hundred fifty two Rod to Where It Began furvaved by Nathan Heywood and approved of by the Committee Josiah Willard Jonathan Willard Edward Hartwell and nathan heywood

Recorded Defember the feventeenth Day in the year of our Lord one thousand seven hundred and thirty

Edwd Hartwell Clerk

# Lunenburg September 2d 1729, to John hill

Laid out by the Committee appointed one Hundred and twenty acres of third Division Land arising from house Lott Number twenty

Begining at a Hemlock tree and Runing West five Degrees north one Hundred and fifty nine rod on third Division Land Laid out to Capt Josiah Willard there Making an Angle and Runing south five Degrees West one Hundred and twenty one rod there making an Angle and Runing East five Degrees south one hundred and fifty nine rod to a White pine tree there making an angle and runing north five degrees East one hundred and twenty one rod to Where It began

Survayed by Nathan Heywood and approved of by the Committee viz Edward Hartwell Jonathan Willard and Isaac Farnsworth

Recorded December the feventeenth Day in the year of our Lord one thousand seven Hundred & thirty

P Edwd Hartwell Clerk

[Inserted between pages 19 and 192.]

This may Certify whome it may Concerne that we Jofhua Billings Jun<sup>r</sup> and Ruben Billings Did inadvertently Cut Down A Hemlock tree which was marked for the Northeaft Corner of John Hills 4<sup>th</sup> Division lot arising from House lot No 20 and is Recorded in the 19<sup>th</sup> page of the proprietors book, and is also the southeast Corner of a lot of land Laid out to Col<sup>2</sup> Josiah Willard and Recorded in page 16 of the proprietors 2<sup>d</sup> book

(signed) Joshua Billings Jun<sup>r</sup> (signed) Reuben Billings.

We the under figned, owners of the lands Ajacent to the above mentioned Hemlock Confidering the above mentioned Hemlock to be of Great importance to be kept in Remembrance (it being the only original bound, for a Great Distance from this place) Did afsemble immediately and Erect a large heap of Stones around the Stump, and we Defire the proprietors Clerk to Seal these lines into the proprietors Book facing page 19<sup>th</sup> So that whoever in future should look for the bounds of Ether of the above mentioned lots may se that the bound is Renewed as above mentioned

(signed)	Thos Evans	owners
Afhby Sep <sup>tr</sup> y <sup>e</sup> 26 <sup>th</sup> 1795.	Israel gibson	
(signed)	Asa Kendall	
(signed)	Jacob Puffer	Lands

[19<sup>2</sup>] Lunenburg January the 11 1730/31

Meadow Lott No 2 in mulpus uper meadows next to the faid Way. the Contents of Which is 4 acres and a quarter Begining at a pine tree marked for the fouth

west Corner and runing north nine Degrees West on meadow Lott No 3: 37 rod to a heap of stones there making an Angle and runing East one Degree North on upland 13 rod to a pine stumpe there making an Angle and Runing south 42 Degrees East on upland 19 rod there making an angle and Runing south ten Degrees West on upland 8 rods there making an angle and south East 6 rod and a half to a pine tree there making an angle and runing south 35 Degrees West Crossing the Brook 12 rod to a pine tree there making an Angle and Runing West one Degree south 16 rod to Where it Began survayed By Nathan Heywood

and approved of by the Committee viz Jofiah Willard Edward Hartwell Jonathan Willard and Nathan Heywood

Recorded September the 3<sup>d</sup> anno Domini 1731

F) Edward Hartwell

Clerke

December the 3d 1731.

Laid out by the Committee appointed 4th Division thirty acres and one hundred rod of Land to John Hill for part of his fourth Division scituat Lying and being by the norwesterly fide of the perl hill being Chiefly Swamp Beginning at a Certain Black oake tree marked for the East Corner which is the Corner of Colle Browns Land and runing west thirty one Degrees thirty minits north on Hugh Scotts Land feventy rod to a beach tree there making angle and runing fouth thirty one degrees thirty minits weft on Common Land feventy rod to a pillar of ftones by a Chefnut tree there making an Angle and runing East thirty one degrees thirty minits fouth on Common Land feventy rod to the aforefaid Collo Browns Land there making an Angle and runing north 31 degrees Eaft on faid Browns Land feventy rod to where it began P nathan Heywood furvayor

and approved of by the Committee viz Edward Hartwell Ephraim Pearce and Jonathan Willard

Recorded December ye 16th 1738

7 Edward Hartwell Clerk

Laid out to John Hill forty acres and an 1737/8 half of Land in the northwesterly part of faid township for part of a forth division arising from House Lott No twenty Begining at a hemlock tree marked for the East Corner of said Land and runs West thirty two degrees north on Land Laid out to Coll<sup>2</sup> Josiah Willard 222 rod to a maple tree then runs fouth twelve digrees West on Land belonging to the Heirs of Coll<sup>2</sup> Brown thirty three rod then runs East thirty two Degrees south on the secretarys Land two hundred and twelve rod then north thirty two degrees East thirty rod to where it began

7 Nathan Heywood furvayor

And approved of By the Committee viz Edward Hartwell Jonathan Willard and Jofiah Willard.

Recorded December the 16th 1738

7 Edward Hartwell Clerk

[20] John Calf

House Lott Granted unto John Calf by the Committee No 21 appointed by the Greate and General Court to a Lott and Grant out the Lands Contained Within the Township of Lunenburg to Grantee thirty Eight Acres and a quarter Within faid town for House Lott bearing Number 21 to Gether With all the Rights and Divisions of Land and meadow that beLongs thereto or shall arise therefrom

Recorded march ye 7th 1732/3

₽ Edward Hartwell Clerk

Lunenburg April the 24th 1733.

Survayed for M<sup>r</sup> Jonas Clark Claimer House Lott No 21 the Contents of Which is thirty Eight acres and a quarter

Begining at a Certain Chefnut tree marked for the Northeast Corner of said Lott and runing West on Northfield Road 43 rod to a pillar of stones there making an angle and runing south on m<sup>r</sup> Heals Lott 154 rod to to a pillar of stones thence runing East on Woborn sarm 38 rod to a pillar of stones thence runing north one Degree East on John Hill Lott 154 rod to Where it Began fur-

vayed By Nathan Heywood and approved of By the Committee viz Johah Willard Edward Hartwell Jonathan Willard and Nathan Heywood

Recorded March ye 7th 1733/4

7 Edward Hartwell Clerk

Lunenburg october ye 25th 1736.

Meadow Lott furvayed meadow Lott No 3. in Lower No 3. Mulpus belonging to the right of John Calf the Contents of which is five acres—Begining at a white pine tree marked for the Eafterly Corner and runing fouth 20 degrees Weft 35 rod to a ftake by the Brook then runing Weft 4 degr north by the Brook 23 rod to a ftake then runing North 4 degrs West by meadow Lott No 2: 16 rod to a black burch tree then runs East 37: Degrs north on a pine ridge and fwamp 36: rod to fmall maple tree then runs fouth 43 degrs Eaft on fwamp ten rod to where it began

By Nathan Heywood fur.

approved of By the Committee viz Edward Hartwell Jonathan Willard

Recorded November ye 8th 1736

T' Edward Hartwell propr: Clerk

[20<sup>2</sup>] Lunenburg. March the 24<sup>th</sup> 1732/3

2<sup>d</sup> Division Survayed for John Calf a 2<sup>d</sup> Division number twenty seven the Contents of Which is fifty two acres and a half.

Begining at a ftake and heap of ftones Erected for the fouth Corner and runing north 30 Degrees Eaft on Lott Number 26 150 rod to a ftake there making an Angle and Runing Weft 31 degrees 30 minits north on the north town Line 56 rods there making an Angle and Runing fouth 30 degrees West on Lott No 28 150 rod to a ftake there making an Angle and runing East 31 degrees 30 minits fouth 56 to Where it began.

furvayed by nathan Heywood and approved of by the Committee viz Josiah Willard Edward Hartwell Jonathan Willard and Nathan Heywood

Recorded December ye 29th 1733

7 Edward Hartwell Clerk

Lunenburg April ye 24th 1733.

Laid out to mr Jonas Clark Claimer by 3d Division the Committee appointed 120 Acres of third Division Land arising from House Lott No 21 Cituate and Lying on the Southerly fide of the River Begining at a ftake which is John Heywoods foutheaft Corner of his third Division and Runing East 42 Degrees South by the River 90 rod there making an Angle and runing West 33 degrees fouth 14 rod to Goodridges Corner there making an Angle and runing fouth 42 Degrees Eaft on Goodridges Lott 10 rods there making an Angle and runing West 11 degrees fouth on houghtons Lott 83 rod there making an Angle and runing West 19 Degrees fouth on Common Land 146 rod there making an Angle and runing North 15 Degrees West on Common Land 96 rod there making an Angle and runing Eaft 15 Degrees north Chiefly on John Heywoods Lott 189 rod to Where it Began furvaved by Nathan Heywood and approved of by ve Committee viz. Jofiah Willard Edward Hartwell & Jonathan Willard

Recorded march  $y^e$   $7^{th}$  1733/4

P Edward Hartwell Clerk

The other Lands belonging to this Right are Recorded in the fecond part of this Book at page 35.

#### [21] THOMAS HALE.

Granted to Thomas Hale by the Committee appointed by the Greate and General Court to a lott and Grant out the Lands Within the Town of Lunenburg to Granttee forty five acres of Land Within faid town for a house Lott No: 22 to gether With all the Rights and Divisions of Land belonging thereto or ariseing therefrom —

# Lunenburg April the 24: 1733.

House Lott Survayed for Thomas Hale House Lott No 22 No. 22 the Contents of Which is 45 Acres Begining at a Certain pillar of stones Erected for the North east Corner and runing West 44 rod to a pillar of stones and runing from thence south 2 Degrees West on

m<sup>r</sup> prefectts Lott 154 rod to a pillar of ftones thence runing Eaft on Woborn farm 50 rod to a pillar of ftones thence runing north on the Lott now beLonging to m<sup>r</sup> Jonas Clark 154 rod to Where it Began

furvayed by Nathan Heywood and approved of By the Committee viz Jofiah Willard Edward Hartwell and Nathan Heywood

Recorded March ye 7th 1733/4

P Edward Hartwell Clerk

# Lunenburg June the 17th 1731.

2d Division furvayed for Thomas Hale 2d Division No No 38. 38. the Contents of Which is 52 Acres and a quarter, beginning at hemlock tree Which is the foutherly Corner and runing Weft 31 deg 30 minits North 57 rod there making an Angle and runing North 30 Deg East on Lott No 37. 152 rod there making an Angle and runing East 31 degree 30 min south on the North range of Lotts 52 rod there making an Angle and runing south 28 Degrees West on Lott No: 39: 152: rod to Where it began.

furvayed by Nathan Heywood and approved of by the Committee to witt Josiah Willard Edward Hartwell Jonathan Willard and Nathan Heywood

Recorded May the 28th 1731

🔁 Edw<sup>d</sup> Hartwell Clerk

## [21<sup>2</sup>] Lunenburg April ye 26, 1731

3d Division Laid out by the Committee appointed & 4th Division 195 acres of Land In the Westerly part of fd township for a third and fourth Division to Thomas Hale Esqr ariseing from house Lott No 22 Begining at a Certain Beach tree Marked for the north west Corner and Runing South 12 Degrees West on Land of Samuell Brown Esqr 165 rod to a stake and heep of stones there making an Angle and runing East 12 Degrees south on Land of David Wait 190: rod to a pillar of stones there making an Angle and Runing North 12 Degrees East on Common Land 165 rod to a stake and heep of stones there making and Angle and Runing West: 12: Degrees north on Land of Josiah Willard 190 rod to Where it began

furvayed by Nathan Heywood and approved of by the Committee viz Johan Willard Edward Hartwell and Jonathan Willard

Recorded September the 11<sup>th</sup> anno Domini 1731

†\* Edward Hartwell Clerk

## Lunenburg May the 8th 1731

Meadow Lott furvaved for thomas Hale Esqr Meadow Mulpus Lott No: 1 in Mulpus meadows the Contents of which is 6 acres and a half. Beginning at a Certain pillar of Stones Erected for the North Corner and runing fouth 38 Degrees West on Mr Thirsting meadow 32: rod to the upland there making an Angle and runing fouth by the upLand: 40: rod there making an Angle and runing East on meadow Land of Walter Beeth 25 rod to a ftake there making an Angle and runing West 30 Degrees north: 9: rod by the up Land there making an Angle and runing north 19 Degrees West on the up Land: 6: rod there making an Angle and runing north 4 degrees East on the upland: 18: rod there making an Angle and runing north 37 Degrees East 18 rod on the upland there making an Angle and Runing North 18 Degree West on the upland 25 rod to Where it began

furvayed by Nathan Heywood and approved of by the Committee viz Josiah Willard Edward Hartwell Jonathan Willard and Nathan Heywood.

Recorded October the 11<sup>th</sup> annoque Domini 1731 P Edward Hartwell CLer

[22] The Rev! Mr Andrew Gardner of Lunenburgh

To William Clark Esqr For a Second division of Sixty Acres Number eighty arrising from House lott No one and bounded as by Plan given in with the Deed

To Ditto For two third divisions of Two hundred and forty acres, arrising from House lotts Nomber one and number Eighty four lying East of Neesepegesuck pouds

To Ditto For two Common rights after the third division arrising from House lotts Number One & number Eighty four

#### Lunenburg January the 9th 1729/30

House Lott
No 84

ner Claimer House Lott Number 84, the Contents of Which is 51 acres and a half Begining at a stake set up for the north east Corner and runing West 2 Degrees fouth 120 rod on Groute Lott there making an Angle and runing south 15 degrees East 68 rod on Woborn farm Line there making an Angle and runing East 4 Degrees North 134 rod on Jonathan Willards Lott there making an Angle and Runing North 23 degrees West 31 rod on pages Lott there making an Angle and runing north 29 Degrees West 27 rod to Where it Began

Survayed by Nathan Haywood and approved by the Committee viz Jofiah Willard Edward Hartwell Jonathan Willard and Nathan Heywood

Recorded February the 22<sup>d</sup> anno Domini 1733/4 7 Edward Hartwell proprietor Clerk

#### Lunenburg January the 18th 1730/31

meadow Survayed for mr Andrew Gardner Claimer Lott No 1. meadow Lott No 1 in Cattaeonamoug meadows on Both fides Massapoog brook the Contents of Which is 5 aeres and a quarter Begining at a Certain popler tree marked for the moft northerly Corner and runing West 24 degrees fouth on Land of Eleazer Houghton 34 rod to a ftake there making an angle and runing fouth 19 Degrees Eaft on Land of fd Houghton 20 rod to a ftake there making an Angle and runing Eaft 9 degree north on Land of faid Houghton 34 rod to a ftake there making an Angle and runing north 19 degrees West on medow Lott number two twenty Eight rod to Where it began

furvayed by Nathan Heywood and approved of by the Committee viz Josiah Willard Edward Hartwell Jonathan Willard and Nathan Heywood

Recorded February ye 22d 1733/4

7' Edward Hartwell Clerk.

[ $22^2$ ] Lunenburg June the  $17^{th}$  1730:

Second furvayed for the Reverend M<sup>r</sup> Andrew Division Gardner Claimer 2<sup>d</sup> Division Number 31: the Contents of Which is 54 acres

Begining at a ftake and heap of ftones Which is the foutherly Corner and Runing West 31 deg 30 min North 57 rod there making an Angle and Runing North 30 deg East 152 rod there making an Angle and runing East 31 deg 30 fouth on the North range 57 rod there Making an Angle and Runing fouth 30 deg West on Lott No. 32: 152: rod to Where it Began furvayed Nathan Heywood and approved of By the Committee viz Josiah Willard Edward Hartwell Jonathan Willard and Nathan Heywood

Recorded December the 29th Anno Domini 1731

P Edward Hartwell Cler

Lunenburg april ye 10th 1730.

House lot furvayed for the Rev<sup>d</sup> M<sup>r</sup> Andrew Gardner No 14 Claimer House Lott Number 14 the Contents of which is 45 acres Begining at a stake set up for the southerly Corner and runing East 30 degrees North on mr pages Lott 168 rod to a White oak tree there making angle and runing North 29 Degrees West on the Clay pitt Land 45, rod there making an Angle and runing west 31 degrees south on Daniel Austins Lott 168 there making an Angle and runing south 29 degrees East 40 rod to Where it Began

furvayed by Nathan Haywood and approved of by the Committee viz Jofiah Willard Edward Hartwell Jonathan Willard and Nathan Heywood

Recorded February ye 22d 1733/4

P Edward Hartwell proprietors Clerk

[23] ROBERT PAUL

House Lott Granted unto Robart Paul by the ComNo 24. mittee appointed by the Greate and General
Court to a Lott and Grant out the Lands Within the
town of Lunenburg to granttees thirty nine Acres and a
half of Land Within faid town for a house Lott Number
twenty four to gether With all the Rights and Divisions
of Land that belongs thereto or shall arise therefrom

Lunenburg November ye 24th 1731.

Survayed for Hugh Scot Claimer house Lott Number 24 the Contents of Which is thirty nine Acres and a half. Begining at a Certain Chesnut tree marked for the northeasterly Corner and Runing West 43: rod to a pillar of Stones bounding on Land left for a highway called northfield road there making an Angle and runing fouth 2 degrees 30 degrees West on Robart Cummings Lott No 25: 147: rod to a pillar of stones there making an Angle and runing East on Woborn farm 44 rod to a pillar of stones there making an Angle and runing north 3 Degrees East on mr prescotts Lott 147 rod to Where it Began

furvayed by Nathan Heywood and approved of by the Committee viz Edward Hartwell Nathan Heywood Jonathan Willard and Josiah Willard

Recorded December the 6<sup>th</sup> Anno Domini 1731 † Edward Hartwell Cler

#### Lunenburg November the 23d 1731

2d Division furvayed for hugh Scot Claimer fecond No. 30 division number 30, the Contents of Which is 51 acres and a half belonging to house Lott 24 Begining at a Certain Stake and heape of Stones Erected for the fouth eaft Corner and runing West 31 Degrees 30 minits north 56 rod to a ftake and pillar of ftones there making an Angle and runing North 31 degrees Eaft 150 rod to a pillar of Stones there making an Angle and runing East 31 Degrees 30 minits South on the north range of Lotts 55 rod to a pillar of Stones there making an Angle and Runing South 31 degree West on Lott No 31: 150: rod to Where It Began Survayed by nathan Heywood and approved of By the Committee Edward Hartwell Nathan Heywood Ionathan Willard Iosiah Willard

Recorded December the 6: 1731

P Edward Hartwell CLer

Lunenburg November the 23d 1731.

Meadow Lott Survayed for huge Scot Claimer the Meadow Lott belonging to House Lott Number 24
In pearl hill meadow at the Lower End of faid meadow

the Contents of Which is fix acres and three quarters Containing fom upland. Begining at a Certain pine tree marked for the Most Westerly Corner and runing North 35 Deg East 78 rod to a pine tree there making an Angle and runing south 30 Degrees East 20 rod to a White oak tree there making an Angle and runing south 40 Degrees West 67 rod there making an Angle and running West 24 Degrees north on Meadow Land 12 rod to Where it Began

† Nathan Heywood Survayer
Committee Edward Hartwell N

approved of by the Committee Edward Hartwell Nathan heywood Jonathan Willard Josiah Willard.

[23<sup>2</sup>] Lunenburg November ye 23<sup>d</sup> 1731.

House Lott Laid out by the Committee appointed 235 No. 24. Acres of Land northerly from pearl Hill to Hugh Scott Claimer ariseing from House Lott No. 24 for a third Division and a fourth Division and to make up What is Wanting in the House Lott and second Division in Cluding a smale corner of meadow belonging to another Lott.

Begining at a Certain ftake in faid meadow and runing North 31 deg. 30 minits Eaft on Mr Allens Land 145 rod to the town Line there making an angle and Runing West 31 degrees 30 minits north on faid town Line 260 rod the other two Lines being parralel and Bounding Wefterly on Common Land and fowweft By Collonel Brown and Josiah Willard Esqr.

Survayed by nathan Heywood and approved of By the Committee viz Josiah Willard Edward Hartwell Jonathan Willard Nathan Heywood

Recorded May the 25<sup>th</sup> Anno Domini 1732

† Edward Hartwell Cler

[24] Capt. Josiah Willard of Lunenburgh

To William Clark Esq! for two Second divisions of One hundred and twenty Acres arrising from House Lotts number

and pland with his lott bought of the Rev! Mr Gardner & part of his own third division

To Ditto — for four third divisions of Four hundred & Eighty Acres arrising from House lotts Number Forty Six number Fifty three, Number Eighty five & Number Eighty Six —

#### [24<sup>2</sup>] Lunenburgh April the 11<sup>th</sup> 1730.

Survayed for Capt Josiah Willard the Land Second Where he now DweLs the Contents of which Divition No. 6. is one hundred and fivety acres and a half. Begining at a stake set up for the fouth-Second eafterly Corner and runing West, twenty De-Division No. 5. grees forty minits fouth on Land of Eleazer Houghton fivety nine rod there making an Angle, and runing North twenty fix degr West on Land of fd Houghton fifty Eight rod there making an Angle and runing weft feven degrees North on Land of Said Houghton fixty rod there making an Angle and runing North fixteen degrees West Eighty three rod on Woborn Line there makeing an Angle and runing East twenty seven degrees North two Hundred and fix rod on Land of Jonathan Willard, there Making an Angle and runing South Eight Degrees West one hundred and twenty Nine rod on Land of the afore fd Iosiah willard there making an angle and runing fouth three degrees West Eighty three rod to Where it began.

Survayed by Nathan Heywood and approved on by the Committee viz Josiah Willard Jonth Willard Edward Hartwell Nathan Heywood and there is a Lowance in the above f<sup>a</sup> Land for a highway four rod wide

Recorded September the tenth Day in the year of our Lord one thousand seven hundred and thirty — — — 

† Edward Hartwell Clerk

4th Laid out to Lt. Edward Hartwell and Division to Capt Josiah Willard by the Committee apointed by the proprietors of Lunenburgh three Hundred acres of fourth Division Land Scituate neer to the middle of Lunenburgh Township at aple tree hill the rights ariseing from House Lott Number Seventy three and part of the

right Eighty Seven and from House Lott Number fixty and part of the fifty feven—Begining at a pillar of ftones Erected for a Corner and runing Eaft twenty Seven deg. fouth fifty two rod to a pillar of ftones and then runs East nine degree fouth one Hundred and fixty two rod on Ffyefs Lott to a pillar of Stones there runing North twenty feven deg East one hundred and Eighty one rod on faid hartwells Lott to a pillar of Stones and then runs west fifteen deg north one hundred and one rod to a mark and then runs west fourty four deg North fifty two rod to a pillar of ftones and then runs West thirty five degrees fouth ninety four rod to a pillar of ftones and then runs north fifteen deg West one one Hundred and fifty five rod to a pillar of Stones and Bounds on Daniel Thuftain to where it began furvaved by Nathan Heywood and approved of by the Committee viz Edward Hartwell Josiah willard and Jonathan willard

Recorded october the  $20^{\rm th}$  day in the year of our Lord one thousand seven Hundred and thirty

7 Edward Hartwell Clerk

The other Lands of Colo Jofiah Willard are at page 8 in the fecond part of this book and fo on.

# [25] Josiah Willard Esq<sup>R</sup> of Boston

House Lott Granted unto Josiah Willard Esqr by the No 26. Committee appointed By the Greate and General Court to a Lott and Grant out the Lands Within the town of Lunenburg to Grantee 57 acres and a quarter of Land Within said town for a house Lott Number 26 to Gether withall the rights and Divisions of Land that beLongs thereto or shall arise therefrom; &c.

# Lunenburgh June 16th 1730.

Survayed for Josiah Willard Esq<sup>r</sup> House Lott No 26 on the fouth side of North field Road the Contents of Which is 57 Acres and a quarter Begining at a pillar of Stones Which is North east Corner and Runing West on stand 58 rod there making an Angle and Runing south on Land of John Wood 158 rod there Making an Angle and

runing Eaft 58 rod there Making an Angle and runing North 158 rod to Where it Began. Survayed by Nathan Heywood and approved of by the Committee viz Josiah Willard Edward Hartwell Jonathan Willard and Nathan Heywood

Recorded May the 28<sup>th</sup> annoque Domini 1731 p<sup>r</sup> Edward Hartwell Clerk.

Lunenburg November ye 7th 1730.

House Lott Survayed for Josiah Willard Esqr of BosNo. 36. ton Claimer House Lott Number thirty six the
Contents of which is fourty sour acres and a half Begining at a Certain pillar of tones Erected for the south east
Corner and runing runing North 4 degrees West on Lott
No 35 160 rod there making an Angle and Runing West
46 rod there making an Angle and Runing south 4 degrees
East on lot number 37 160 rod to a pillar of Stones there
making an Angle and Runing East on Land Left for a
high Way 45 rod to Where it began.

Survayed by Nathan Heywood and approved of by the Committee viz Josiah Willard Jonathan Willard Edward Hartwell and Nathan Heywood.

Recorded December ye 29th 1732

7 Edward Hartwell Clerk.

September the 5<sup>th</sup> 1743.

2d Division
No 77. lard Esq<sup>r</sup> a second Division Loott in Lunenburg being No seventy seven Consisting of sifty one acres and an half Begining at a pillar stones which is the north Corner of said Lott and runs south on Robert Commings Lott two hundred and ten rod to a pillar of stones then East on mr Birds Land forty two rod to a pillar of stones then it runs north on Abraham Whitneys Land one hundred and Eighty sour rod to a pillar of stones then it runs west thirty one Degrees and an half North on Land of Jonas Clark Esq<sup>r</sup> forty nine rod to where it began

7 Nathan Heywood Survayor

Allowed by the Committee viz Edward Hartwell, Nathan Heywood and Jonathan Willard

Recorded october the 15th 1743.

P Edward Hartwell
Proprietors Clerke

[25<sup>2</sup>] Lunenburg, March the 24<sup>th</sup> 1730<sup>31</sup>

3d & 4th Laid out by the Committee appointed Divisions. two Hundred and ninety acres of Land to Ioliah Willard Esq<sup>r</sup> and madam Hannah Willard his Wife for each of them a third Division and and for him the faid Josiah Willard a forth Division ariseing from Lott No. 26 and madam Willards from No 35, Begining at a black oak tree marked for the fowwest Corner of house Lott No. 38 and runing Weft on Land Lefe for a high Way 41 rod to a White oake tree there making an Angle and running fouth on Land of John Wood 99 rod to a pillar of ftones there making an Angle and runing West 12 Degrees fouth on Dorchefter fairm 97 rod to a pillar of ftone there making an Angle and runing North on Land Laid out to Capt Josiah Willard 67 rod to a maple tree there making an Angle and runing East 33 rod to a pillar of ftones there making an Angle and runing north on Land Laid out to Mr Gardner 230 rod to a hemLock Tree there making an Angle and runing West on Land of faid Gardner 37 rod to a pillar of ftones there making an Angle and runing Eaft 40 degrees North on Gibsons Land 102 rod to a pillar of ftones there making an Angle and runing north 14 degrees West 67 rod to a pillar of ftones there an Angle and runing Eaft on a Line of 2d Division 135 rod to a pillar of ftones there making an Angle and runing fouth on 2<sup>d</sup> Division Land 151 rod to a pillar of ftones there making an Angle and runing West on first Division Land 55 rod to a Chefnut tree there making an Angle and runing fouth on first Division Lott No 38, 160 rod to Where it began

Survayed by Nathan Heywood and approved of by the Committee wit Edward Hartwell Jofiah Willard Jonathan Willard and Nathan Heywood.

Recorded June the 12<sup>th</sup> Anno Domini 1731 Edward Hartwell Clerk.

#### [26] Jonathan Dowse. Esq<sup>R</sup> of Charlestown

House Lott Granted to Jonathan Dowse Esq<sup>r</sup> by the No 27. Committee appointed By the Greate and General Court to a Lott and Grant out the Lands Within the township of Lunenburgh to Granttees fourty five acres of Land Within said town for a house Lott Number twenty seven together With all the Rights and Divisions of Land belonging there unto

#### Lunenburg. August the 13th 1730.

Survayed for Jonathan Dowse. Esq<sup>r</sup> House Lott Number twenty seven the Contents of Which was fourty sive acres Begining at a Cartain pillar of Stones Which was Erected for the Southeast Corner and Runing West fourty sive rod to a tree there Making an Angle and runing North one Degree West one hundred and fixty rod to a pillar of stones there making an angle and runing East fourty sive rod to a pillar of stones there making an Angle and runing south one degree East one hundred and sixty rod to Where it began

Survayed by Nathan Heywood and approved of by the Committee viz Josiah Willard Edward Hartwell Jonathan Willard and Nathan Heywood.

Recorded December the third Day in the year of our Lord one thousand seven hundred and thirty

7 Edward Hartwell Clerk

## Lunenburgh November ye 6th 1730.

Meadow Survayed for Jonathan Dowse Esq<sup>r</sup> a Meadow Lott Number fourteen in uper Mulpus. Meadow the Contents of Which is two acres and fixty five rod begining at a ftak Which is the Most Southerly Corner and runing Eaft nine degrees thirty mints North thirty rod to a ftak there making an Angle and runing north two degree Eaft twelve rod to a ftake there Making an Angle and Runing West ten degrees fouth thirty five rod there making an Angle and runing fouth nineteen Degrees Eaft twelve rod to where it began.

Survayed by nathan Heywood and alowed by the Committee Edward Hartwell Jonathan Willard nathan

Heywood and

Recorded December the third Day in the year of our Lord one thousand seven Hundred and thirty.

P Edward Hartwell Clerk.

[262] Lunenburgh, November the 6th 1730.

Survayed for Jonathan Dows Esqr fecond 2d Division Division Number Eighteen the Contents of No 18 Which is fixty acres and fixty four rod in 4th Division Cluding part of meadow Called perrums meadow also Laid out by the Committee appointed one Hundred acres of Land adjovning to faid fecond Division for a fourth Division to said Dows and Eight acres more in part to make up what is Wanting in his meadow Lott and In the fecond Division by reason of the secound Divifion in Cludeing fom meadow belonging to other men begining at a red oak tree marked for the Westerly Corner and runing north thirty one Degrees East one hundred and fifty one rod to a pillar of ftones there making an Angle and runing Eaft thirty one Degrees thirty minits South on the north town Line one Hundred and Eightv two rod to a pillar of ftones there making an Angle and runing fouth thirty: 5: degrees West one Hundred and fifty one rod to a pillar of Stones there making an Angle and runing West thirty one Degree thirty minits north one hundred and feventy fix rod to Where it began. furvaved by Nathan Heywood and approved of by the Committee viz Edward Hartwell, Jonathan Willard. Nathan Heywood and

Recorded December the third Day in the year of our Lord one thousand seven Hundred and thirty

P. Edward Hartwell Clerk.

Lunenburgh November the 8th 1729.

Laid out by the Committee appointed one hundred and nineteen acres and a half of third Division Land to Jonathan Dows Esq<sup>r</sup> within the township of Lunenburgh the right a Rifeing from house Lott number twenty seven Begining at a burch tree and runing south thirty three Degree West one Hundred and

Eighty three rod to a pillar of ftones there making an Angle and Runing Weft fifty rod to a pillar of ftones there making an angle and runing north five degrees Eaft one hundred and fixty three rod to a hemlock tree there making an Angle and runing Eaft five degree fouth fifty two rod to a pillar of ftones there making an Angle and runing north five degree Eaft Eighty rod to a pillar of ftones there making an Angle and runing fonth fourty five degree Eaft one Hundred and twenty rod to where it began.

Survayed by Nanthan Heywood and approved of by the Committee viz Jofiah Willard Edward Hartwell and Isaac Farnsworth

Recorded December the the third day in the year of our Lord one thousand seven hundred and thirty

7 Edward Hartwell Clerk

## [27] CAPT JOSEPH GOULD.

House Survayed for Cap<sup>t</sup> Joseph Gould Claimer
Lott House Lot Number twenty eight the Contents
No being fourty five acres and ninety rod.

begining at a beach tree marked for the fouth Eaft Corner and Runing North one hundred and fixty two rod to a pillar of ftones there making an Angle and Runing West fourty five rod to a pillar of stones there making an Angle and Runing South one Hundred and fixty two rod to a pillar of stones there making an Angle and runing East sourty five rod to Where It Began.

Survayed By Nathan Heywood and approved of by the Committee viz Jofiah Willard Edward Hartwell Nathan Heywood and Jonathan Willard.

Recorded March the thirteenth day In the year of our Lord one thousand seven Hundred and twenty-nine thirty by me

#### Edward Hartwell Clerk

Laid out to Cap<sup>t</sup> Joseph Gould Claimer feven acres of meadow and fifty fix rod with upland and Reckoned to him for his meadow Lot and Lyeth above Mulpus falls and is Number one

and is Coupled to the house Lot above said. Begining at a stake in Joseph Pages Line and Runing East thirty Eight Deg<sup>r</sup> south twenty rod to a stake there making an Angle and Runing East three Deg<sup>r</sup> thirty mints North seventeen rod to a pillar of stones there making an Angle and Runing north sourty three Deg<sup>r</sup> East six rod to a Cherry tree there making an Angle and Runing north twelve Degrees West thirty seven rod to a pillar of stones there Making an Angle and runing West ten deg<sup>r</sup> south twenty sive rod to a pillar of stones there making an Angle and Runing south nine deg West twenty-sive rod to where It Began.

furvayed By Nathan Heywood and approved of by the Committee viz Jofiah Willard Edward Hartwell, Jonathan Willard and Nathan Heywood.

Recorded march the thirteenth Day in the year of our Lord one thousand seven Hundred and twenty nine thirty by me

Edward Hartwell Clerk

#### Lunenburgh. March ye 24th 1729/30

Survayed for Joseph Gould Claimer a fec-Second No. Divition 26 ond Division No 26 the Contents of Which is No. 26 fifty one acres and three quarters begining at a maple tree marked for the fouth Corner and Runing North twenty nine Degrees Eaft on fecond Division No twenty five one hundred and fifty rod to a ftake in the North town Line there making an Angle and Runing Weft thirty one Dege and thirty min North on the North town Line fifty fix rod to a ftake there making an Angle and Runing fouth thirty Degr West on second Division No twenty feven one Hundred and fifty Rod to a stake there making an Angle and Runing Eaft thirty one Degr and thirty min fouth fifty Eight Rod to Where It Began

Survayed By Nathan Heywood and approved of by the Committee viz Jofiah Willard Edward Hartwell Nathan Heywood Jonathan Williard

Recorded April the twenty third Day annoque Domini one thousand seven Hundred and thirty

pr Edward Hartwell Clerk.

[27<sup>2</sup>] Granted unto Nathan Towns by the Committee appointed by the Greate and General to a Lott and Grant out the Lands Within the town of Lunenburgh to Granttees fourty five acres of Land Within Within faid town for a House Lott number twenty to Gether With all the rights and Divisions of Land belonging thereunto

Recorded May the 18th 1730, by me

Edward Hartwell proprietors Clerke

Lunenburg April ye 26. 1729

3d Division Laid out for Cap<sup>t</sup> Joseph Gould Claimer by the Committee appointed and Impowered by the Proprietors of the town of Lunenburgh ninety one acres and thirty two rod for a third Division of Land the Right arising from house Lott Number twenty Eight and is Bounded all Round by Common Land and It begins at a stake marked for the norwest Corner and Runing south one Hundred and twenty Eight rod to a stake Marked for the sowest Corner there making an Angle and Runing East one Hundred and sourteen rod to a White oke tree there making an Angle and Runing North one Hundred and twenty Eight Rod to a stake marked for northwest Corner from thence Runing West one Hundred and sourteen rod to where it began.

Survayed by Nathan Heywood and approved of by the Committee viz. Edward Hartwell Jofiah Willard and Jonathan Willard.

Recorded May the Eighteenth day in the year of our Lord one thousand seven hundred and Thirty by me

Edward Hartwell Clerk -

Lunenburgh May the 16th 1730.

Laid out by the Committee appointed ninety four acres of Land for a forth Division to Cap<sup>t</sup> Joseph Gould Claimer Ariseing from House Lott No twenty Eight and to make up what is Wanting in his second Division adjoyning to his third Division Begining at a White oak tree marked for the fouth east Corner of faid third Division and Runing North 40 rod on faid third

Division there making an Angle and Runing East seventeen Degrees south on Common Land sixty Rod there making an Angle and Runing south seventeen degrees West on Stow Line Eighty nine rod there making an Angle runing West on Common Land one Hundred and sixty sive rod there making An angle and Runing North one Hundred and ninety rod there making an angle and Runing East twenty rod to said third Division norwest Corner there making an Angle and Runing South on said third Division one Hundred and twenty Eight rod there making an Angle and Runing East on said third Division one Hundred and source rod to where It began.

furvayed by Nathan Heywood and approved of by the Committee viz Jofiah Willard, Edward Hartwell and Jonathan Willard

Recorded May the twenty feventh day in the year of our Lord one thousand seven Hundred and thirty

P Edward Hartwell Clerk.

## [28] John Goodridge

Granted to John Goodridge by the Committee appointed by the Greate and General Court to alott and Grant out the Lands within the Township of Lunenburg to Grantees House Lott No: 29:

 $\lceil 28^2 \rceil$ 

2d Division Granted to Abraham Whitney by the Committee appointed by the Greate and General Court to a Lott and Grant out the Lands within the Town of Lunenburg to Grantees second Division Number seventy six within the Township of Lunenburg and also meadow Lott number nine West of uper mulpus and all the after Rights and Divisions that be-Long to House Lott No twenty nine.

# Lunenburg may the 10th 1745.

furvayed for Abraham Whitney fecond Division Lott No 76 in faid Township Begining at a pillar of stones which is the most north easterly Corner of faid Lott and runs West thirty one degrees north on Arrington Gibsons second Division fifty six rod and a half to a heap of stones, then runs south one degree West one hundred and Eighty two rod on second Division belonging to the Honourable Josiah Willard Esq<sup>r</sup> then it runs East fifty six rod and an half on Land of Mr Benja Bird Chiefly to a Chesnut tree then runs north two degrees West on Land of William Jones one hundred and sifty sour rod to where it began and it Contains sifty sive acres.

furvayed by Nathan Heywood and allowed of by the Committee viz Edward Hartwell Jonathan Willard & Nathan Heywood.

Recorded may the 21st 1745

7 Edward Hartwell proprietors Clerk

## [29] John Brewer.

Granted to John Brewer by the Committee appointed by the Greate and general Court to a Lott and grant out the Lands within the Township of Lunenburgh to Granttees forty three acres of Land within said town for a house Lott bareing number thirty to gether with all the rights and divisions of Land belonging thereunto.

## Lunenburgh June the 9th 1730.

House Lott furvayed for John Brewer House Lott No. 30. Number thirty the Contents of which is forty three acres. Begining at a stake and heap of stones which is the south west Corner and runing North two deg West on Lott Number thirty one one Hundred and sifty sive rod there making an Angle and runing East forty sive rod there making an Angle and runing south one Hundred and sifty sive rod on Lott No twenty nine there making an Angle and runing West forty sour rod to where it began

Survayed by Nathan Heywood and approved of by the Committee viz Josiah Willard, Edward Hartwell Nathan Heywood and Johna Hutchens

recorded october the 21t anno Domini 1730.

† Edward Hartwell Clerk

Lunenburgh. June the 9th 1730.

Number thirty nine the Contents of Which is forty Nine Acres. Begining at a stake and a heep of stones Which is the foutherly Corner and runing West thirty one deg thirty minits North fifty two rod there Making an Angle and runing North twenty Eight deg East on Lott number thirty Eight one Hundred and fifty one rod there making an Angle and runing East thirty one deg thirty minits south on the north range of Lotts sifty one rod there making an Angle and runing fouth twenty seven deg West on Woodman Lott one Hundred and fifty one rod to Where it began

furvayed by Nathan Heywood and approved of By the Committee viz Josiah Willard Edward Hartwell Nathan Heywood and Joshua Hutchens

Recorded october 21th Anno Domini 1730.

7 Edward Hartwell Clerk

# Lunenburgh. August the 14th: 1729

Laid out to John Brewer Claimer by the 3d Divition Committee appointed three hundred and fixty acres of third Division Land the right a riseing from the House Lotts No: thirty number Eight three and fixty one and is aboute a mile Westerly from the appletree hill begining at black oak tree marked for for the fouthefterly Corner and runing Weft 15 deg fouth 5 rod to a pillar of ftones there making an Angle and runing West thirty fore deg North fifteen rod to a red oak tree there Making an Angle and runing fouth thirty four deg West Eighteen rod making an Angle and runing West fifteen deg fouth seventy two rod to a Hornwood tree there making an Angle and runing fouth fifteen deg East fixty five rod to a stake there making an Augle and runing West fifteen deg fouth two Hundred and thirty two rod to a pillar of ftones there making an Angle and runing North 4 deg East two hundred and thirty rod to a maple tree there making an Angle and runing East fifteen deg North two Hundred and fixty rod to a pillar of ftones there making an Angle and runing fouth fifteen d. East one hundred and fifty two rod to where it began bounded all round on Common Land

furvayed By Nathan Heywood and approved of by the Committee viz Josiah Willard Edward Hartwell and Nathan Heywood.

Recorded october the 22<sup>d</sup> in the year of our Lord one thousand feven hundred and thirty

P Edward Hartwell Clerk.

 $[29^2]$ 

4th Laid out to John Brewer Claimer by the Division Committee appointed two Hundred and sev-Land enty four acres and a half of Land on the Northerly side of Mr Prescotts third division two hundred and fourty acres of Which Land is three fourth divisions ariseing from house Lotts number thirty number Eighty three & number sixty one and thirty four acres and a half of which Land is to make up what is wanting in said Brewers first and second division

begining at Mr prescotts north eafterly Corner and runing West fifteen degree north on f<sup>d</sup> prescotts Land two hundred and fourty rod there making an Angle and runing north fifteen degrees East on Common Land one hundred and Eighty three rod there making an Angle and runing East fifteen degrees fouth on Common Land two hundred and fourty rod there making an Angle and runing south fifteen degrees West one hundred and Eighty three rod to where it began

furvayed by Nathan Heywood June the 10<sup>th</sup> 1730 and approved of by the Committee viz Jofiah Willard Edward Hartwell and Jonathan Willard.

recorded December the third day in the year of our Lord one thousand seven hundred and thirty

P Edward Hartwell Clerk.

[30] NATHANIEL HARRIS.

House Lott Grantted to Nathaniel Harris by the Committee appointed by the Greate and General Court to a Lott and grant out the Lands Within the

Township of Lunenburgh to granttees fourty three acres of Land Within said town for a House Lott baring number thirty one to gether with all the rights and Divisions of Land belonging thereunto

## Lunenburgh June the 10th 1730.

Survayed for Nathaniel Harris House Lott Number thirty one the Contents of Which is sourty three acres. Begining at a tree and a heape of stones which is the south west Corner and runing North two degree West on Lott number thirty two one hundred and sifty five rod there making an angle and runing East sourty sour rod and a half there making an Angle and runing south two degrees East on Lott number thirty, one Hundred and sifty five rod there making an Angle and runing West sourty sour rod and a half on Northsield Road to Where it Began

Survayed by Nathan Heywood and approved of by the Committee viz Josiah Willard, Edward Hartwell Jonathan Willard and Nathan Heywood.

Recorded November the twenty fix day in the year of our Lord one thousand seven Hundred and thirty

7 Edward Hartwell Clerk.

### Lunenburg June the feventeenth 1730.

2d Division
Lott
No 37
Which is fifty four acres Begining at a stake and a heape of stones which is the southerly Corner and runing west thirty one Degrees thirty mints North sifty seven rod there making an angle and runing north thirty degr East on Lott number thirty six one hundred and sifty two rod there making an angle and runing East thirty one degr thirty mints south on the North range of Lotts sifty seven rod there making an angle and runing south thirty degr West on Lott number thirty Eight one hundred and sifty two rod to where it began.

Survayed by Nathan Heywood and approved of By the Committee viz Jofiah Willard Edward Hartwell Nathan Heywood and Joshua Hutchens. Recorded November the twenty fix Day in the year of our Lord one thousand seven Hundred and thirty

The Edward Hartwell Clerk

### Lunenburg April ye 8th 1729

2:3d Divisions Laid out to Mr Nathaniel Harris by the Committee appointed one hundred and fixty acres of third Division Land belonging to two Rights number thirty one and seventy one. Beginning at a Pillar of stones in Lancaster Line and runing upon said Line West twenty Eight Degree south one hundred and fixty rod to apillar of stones there making an Angle and Runing North twenty Eight deg West one Hundred and sixty rod to a pillar of stones there making an Angle and Runing East twenty Eight Degrees North one Hundred and sixty rod to apillar of stones there making an Angle and Runing south tweenty Eight Degrees East one hundred and sixty rod to where it began

Survayed by Nathan Heywood and approved of by the Committee viz Josiah Willard Edward Hartwell Benoni Boynton Nathan Heywood and Jofhua Hutchens

Recorded December the 15th anno Domi 1730

P Edward Hartwell Clerk

[30<sup>2</sup>] Granted to Nathaniel Harris by the Committee appointed by the greate and General Court to a Lott and Grant out the Land within the The Township of Lunenburgh to Granttees fourty seven Acres and a quarter of Land on flat hill for a second Division bearing Number sixty seven to gether With all the Divisions and grants of Land and medows within the Township of Lunenburg aforesaid that shall arise from house Lott Number seventy one

### Lunenburg November the 2<sup>d</sup> 1730.

<sup>2d</sup> Division Survayed for M<sup>r</sup> Nathaniel Harris second division number sixty seven the Contents of which is fourty seven acres and a quarter of Land Lying on slat hill Begining at a stak and heape of stones

Erected for the most foutherly Corner and Runing North feventeen degrees Eaft on Land Left for a highway fixty 7. Rod there making an Angle and Runing Weft thirty one Degrees thirty Min North on Lott number fixty Eight one hundred and twenty Eight Rod there making an Angle and Runing fouth feventeen deg Weft fixty rod there making an Angle and Runing Eaft thirty one degs thirty minits fouth on Lott number fixty fix in 2<sup>d</sup> Division one Hundred and twenty Eight Rod to Were It Began

Survayed by Nathan Heywood and approved of by the Committee viz Edw<sup>d</sup> Hartwell Jonathan Willard Jofiah Willard and Nathan Heywood

Recorded December the fifteenth Day in the year of our Lord one thousand seven Hundred and thirty

7 Edwd Hartwell Clerk

### Lunenburg November the 2<sup>d</sup> 1730.

furvaved for Mr Nathaniel Harris Second 2d Division No. 66. Division Number fixty fix upon flatt Hill the Contents of Which is fourty feven acres of Land and a half. Begining at a ftak and Heap of ftones Erected for the most foutherly Corner and runing north feventeen degrees East on Land Left for a high way fixty one rod there making an Angle and Runing West thirty one Degs thirty minits North on Lott Number fixty feven which is the Lott above faid one hundred and twenty Eight Rod there making an Angle and runing fouth feventeen degrees Weft fixty one rod there making an Angle and runing East thirty one deg thirty minits fouth on Lott number fixty five one Hundred and twenty Eight Rod to Where it began

Survayed by Nathan Heywood and approved of by the Committee viz Edw<sup>d</sup> Hartwell Jonathan Willard Jofiah Willard and Nathan Heywood

Recorded December the fifteenth Day in the year of our Lord one thousand seven Hundred and thirty

7 Edward Hartwell Clerk

# [31] ARCHA MACPHEADRIS & JOHN SCOTT.

Granted unto Arch? Maepheadris & John Scott by the Committee appointed by the Greate and General Court to a Lott and Grant out the Lands Within the township of Lunenburg to Granttees fifty one acres of Land and a quarter Within said town for a House Lott bearing Number 32 there being a Lowanee in it for a two rod road together with all the Rights and Divisions of upland and meadow that belongs thereto or that shall arise therefrom.

Entered January 13th 1729:

P Edwd Hartwell proprietors Clerk

# Lunenburg october the 31th 1747

House Lott furvayed for John Scott House Lott NumNo 32. ber thirty two which Contains fifty one acre
and a quarter there being allowance in it for a two rod
road it begins at a pillar of stones which is the south east
Corner of faid Lott and it Runs north two Degrees West
on Land of Esqr Harris one hundred and fixty four rod
to a pillar of stones then it runs West one Degree fouth
on Land of William Jones fifty one rod to a pillar of
stones then it runs fouth three Degrees thirty minits East
on Land of Arrington Gibson one hundred and fixty three
rod to a pillar of stones then it runs East forty nine rod
to where it began

furvayed by Nathan Heywood and approved of by the Committee viz Nathan Heywood Edward Hartwell

Recorded December the 17<sup>th</sup> 1747

P Edward Hartwell proprietors Clerk

Lunenburg June the 5th 1729.

acres of third Division Land to John scott arising from House Lott No: 32: And Lyeth Near the Menoosnoek Hill beginning at a pillar of stones and Runs north 28 Degrees West fifty rod to a pillar of stones there making an angle and runing East twenty Eight Degrees north 160 rod to a pillar of stones there making an Angle and Runing south 28: Degrees East 50: rod to a

pillar of ftones there making an angle and runing West 28 Deg<sup>r</sup> fouth 160: rod upon Nathaniel Harrises Line to where it began

furvayed by me Nathan Heywood and approved of by the Committee viz Edward Hartwell Jonathan Willard and Nathan Heywood

Recorded November the 5th 1747

P Edward Hartwell proprietors Clerk.

 $[31^{\circ}]$  Lunenburg January the  $13^{\text{th}}$  1729/30

2d Division furvayed for Archabald Mackfeddrich a fec-No 49. ond Division Lott No: 49: the Contents of Which is 63 acres and 70 rod begining at a stake set up for the West Corner and runing north 27 deg East 157 rod there making an Angle and runing East 32 degrees south 65 rod on styles Lott there making an Angle and Runing south 27 deg West 157 rod to a stake there making an Angle and Runing West 32 north 65 rod to Where It began

furvayed by Nathan Heywood

Lunenburg January the 13th 1729:/30

acres of third Division Land to archabald Mackfadrich ariseing from house Lott No 32 and is adjoyning to Groton Line begining at a stake set up for the West Corner and Runing North 27 Degrees East 157 rod on his own second Division there making an Angle and runing East 32 deg. south 45 rod on styles Lott there making an Angle and runing west 32 deg north 68 rod to Where it Began

furvayed by Nathan Heywood and approved of by the Committee to Wit Edward Hartwell Jofiah Willard Nathan Heywood and Jonathan Willard

Recorded December the 29<sup>th</sup> Annoque Domini 1731.

Laid out for John Scott of Lunenburg fifty acres of Land to the Right of the faid John fcott and Archabel Macfedris the Right arising from from House Lott Number thirty two and is in full of what was wanting in in the forth Division that belonged to faid Right. begining at a Chesnut tree and runs north forty five Degrees East partly on Common Land and partly on Land of William Russell one hundred and twenty two Rod to a stak and heap of stones then Runs West forty sive Degrees north on Common Land sixty rod to a beach tree then Runs south forty sive Degrees West on Common Land one hundred and twenty two rod to a stake and heap of stones then runs East forty sive Degrees south on Common Land forty sive rod to where it began

Survayed by Benjamin Bellows Jun<sup>r</sup> furvayor Laid out by the Committee appointed for that purpose viz

{Edward Hartwell {Jonathan Willard Ephraim pearce

Entered november 22d 1742

7 Edward Hartwell proprietors Clerk

### [32] Timothy Gibson

House Lott Granted unto Timothy Gibson by the Greate No. 33 and General Courts Committee who was appointed to a Lott and Grant out the Lands Within the town of Lunenburg to Granttees forty four acres and a half of Land Within fd town for a house Lott bearing Number 33 together With all the rights and Divisions of Land belonging thereto or arifeing therefrom Granted unto the faid Timothy Gibson by the Committee appointed by the Greate and General Court to House Lot aLott and Grant out the Lands Within the No 72 town of Lunenburg to Granttees forty fix acres and a quarter Within faid town for a house Lott bareing No 72, to Gether With all the rights and Divisions of Land that belongs thereto or fhall arife therefrom

Lunenburg November the 7th 1730.

Survayed for Timothy Gibson House Lott Number 72 the Contents of Which is forty fix acres and a quarter Begining at a stake which is the Most Northerly Corner and Runing Weft 31 deg fouth on Benjamin Goodridges Lott 45 rod there making an Angle and runing fouth 25 Degrees Eaft on Farnfworths Lott 168 rod to a ftake there making an Angle and runing East 27 deg north on Ephraim pearces Land 42 rod there making an Angle and runing north 24 degrees Weft on faid pearces Land 172 rod to Where it Began

Survayed by Nathan Heywood and approved of by the Committee viz Josiah Willard Jonathan Willard, Edward Hartwell and Nathan Heywood Recorded December the 30<sup>th</sup> Anno Domini 1731

7 Edward Hartwell Cler.

Lunenburg November the 7th 1730.

furvayed for Timothy Gibson House Lott Number 38 the Contents of Which is forty four acres and a half Begining at a stake which is the fouth east Corner and runing north 3 deg West on John Scots Land 160 rod to a stake there making an Angle and runing West on Joneses Land 45 rod to a stake there making an Angle and runing south 3 deg East on Lott No 34: 160 rod there making an Angle and runing East on the highway 45 rod to Where it Began

furvayed by Nathan Heywood and approved of by the Committee to wit Edward Hartwell Nathan Heywood Jonathan Willard and Jofiah Willard

Recorded December the 30<sup>th</sup> annoque Domini 1731 7' Edward Hartwell Cler

Lunenburg June the ve 17th 1730.

2d Division Number 34 the Contents of Which is 53 acres and a halfe Begining at a stake and heep of stones Which is the foutherly Corner and runing West 31 degr 30 minits north 56 rod there making an Angle and runing north 30 deg East 152 rod on Lott No 33 there making an Angle and runing East 31 deg 30 minits fouth on the north range of Lotts 57 rod there making an Angle and runing fonth 30 degrees West on Lott No 35, 152 rod to Where It began

Survayed by Nathan Heywood and approved of by the Committee viz Josiah Willard Jonathan Willard Edward Hartwell and Nathan Heywood

Recorded December ye 31<sup>th</sup> anno domini 1731 7 Edward Hartwell Clerk

 $[32^2]$  Lunenburg March the  $18^{th}$  1730/1

Survayed for Timothy Gibson 2<sup>d</sup> Division No 69 number 69 the Contents of Which is 60 acres In the fouth east part of the township Begining a red oak tree which is the fouth east Corner of faid Lott and runing north 6 deg West partly on the Land of Benjamin Cory and partly on the Land of David pearce 161 rod to a stake there making an Angle and runing West 5 deg fouth on Land of surving fouth 18 deg East on Land of Capt Willard 160 rod to a stake there making an Angle and runing East 5 degrees north partly on Common Land and partly on Land of John heywood 61 rod to Where It began

furvayed by nathan Heywood and approved of By the Committee viz Josiah Willard Edward Hartwell Nathan Heywood and Jonathan Willard.

Recorded the 31<sup>st</sup> day of December annoque Domini 1731.

7 Edward Hartwell Clerk

Lunenburg April the 17th 1729.

Laid out to Timothy Gibson by the Committee appointed two peices of third Division Land the Rights ariseing from house Lott Number thirty three and seventy two. Lying near the East side of the pearl hill begining at a pillar of stones and runing East one hundred and forty one rod to a pillar of stones there making an Angle and runing north Eighteen Degrees East two hundred rod to a pillar of stones there making an Angle and runing West nineteen Degrees north thirty six rod to a pillar of stones there making an Angle and runing south thirty nine Degrees West two hundred and sixty sive rod to Where it began

the other Lott Begins at an oak tree ftanding in the Line of the first Lott and runing South forty Degree Eaft one hundred and twenty Eight rod to a pillar of ftones there making an Angle and runing Eaft forty Degrees north one hundred and fix rod to a pillar of ftones there making an Angle and runing north forty Degree Weft one hundred and ninety five rod to a pillar of ftones there making an Angle and runing fouth Eighteen Degrees West upon the first Lott one hundred and twenty five rod to Where it began

Nathan Heywood furvayer

approved of by the Committee viz Jofiah Willard Edward Hartwell and Jonathan Willard

Recorded may the 29th 1729

7 Edward Hartwell Clerk

the other Lands of the faid M<sup>r</sup> Timothy Gibson are Recorded in fecond part of this book at page 37.

LEIUT. JOSIAH JONES of Weston.

Granted unto Lieu! Josiah Jones by the Committee appointed by the Greate and General Court to a lott and Grant out the Lands Within the township of Lunenburg to Grantees 44 acres and an half of Land Within faid town for a house Lott No. 34 to gether with all the Rights and Divisions of Land and meadow that belong thereto or shall arise therefrom

### Lunenburg November the 7<sup>th</sup> 1730

House Lott furvay<sup>d</sup> for Josiah Jones House Lott the No 34 Contents of which is 44 acres and an half begining at a Certain stake set up for the south East Corner and runing North 3 degrees West on House Lott No 33 160 rod to a stake there making an Angle and runing West 45 rod to a stake there making an Angle and runing south 3 Degrees East on Lott No 35, 160 rod to a pillar of stones there making an Angle and Runing East on Land Lest for a high way 45 rod to Where it began

furvayed by Nathan Heywood and approved of by the Committee viz Johan Willard Jonathan Willard Edward Hartwell and Nathan Heywood

Recorded December ye 15th 1732.

7 Edward Hartwell Clerk

[34] in trust for MADM WILLARD of Boston.

House Lott Granted to Jacob Wendell Esq<sup>r</sup> and m<sup>r</sup> JoNo 35. feph Brandon seosse in trust for Mrs Hannah
Willard of Boston for the use of her and her heirs and
assigns by the Committee appointed by the Greate and
General Court to a Lott and Grant out the Lands Within
Town of Lunenburgh to Granttees forty sour Acres and a
half for a House Lott Number 35 to Gether With all the
Rights and Divisions of Land beLonging thereunto or
ariseing therefrom

# Lunenburg November 7th 1730.

furvayed for Jacob Wendell Esq<sup>r</sup> and M<sup>r</sup> Joseph Brandon fesees House Lott No: 35 the Contents of Which is 44 Acres and a half Begining at a Certain pillar of stones Ereced for the fouth East Corner and Runing North 3 degree West on Lott No 34. 160 rod to a pillar of stones there making an Angle and runing West 46 rod to a pillar of stones there making an Angle and runing fouth 4 degrees East on Lott No: 36: 160 rod to a pillar of stones there making an Angle and Runing East 44 rod to Where it began

Surveyed by Nathan Heywood and approved of by the Committee viz Jofiah Willard Edward Hartwell Jonathan Willard and Nathan Heywood.

Recorded april the 20<sup>th</sup> annoque Domini 1731 †2 Edward Hartwell Clerk

### Lunenburg November the 2d 1730

fercond furvayed for Maddam Willard 2<sup>d</sup> Division No 68. on flatt hill the Contents of Which is 46 Acres and three quarters

Begining at a ftake and Heep of ftones Which is the Moft foutherly Corner and runing North 17 degrees Eaft on Land Left for a highway 60 rod there making an Angle and runing Weft 31 deg 30 minits North 128, there making an Angle and runing fouth 17 degr Weft 60 rod there making an Angle and Runing Eaft 31 deg 30 mins fouth on Lott No: 67: 128 rod to Where it began

furvayed by Nathan Heywood and approved of by the Committee viz Edward Hartwell Nathan Heywood Jonathan Willard and Jofiah Willard.

Recorded May the 28th 1731

P Edward Hartwell Clerk

### [34<sup>2</sup>] Lunenburg May the 29<sup>th</sup> 1731

Meadow Lott Mo 5. in mulpus meadows the meadow Lott No 5. in mulpus meadows the Contents of Which is four acres. Begining at a Certain ftake fet up for the fouth west Corner and runing East 10 degrees fouth on meadow Land one hundred and two rod to a stake there making an Angle and runing West thirty seven degrees north near the Brook twenty rod to a stake there making an Angle and runing West 6 Degrees north on Mr Clark Meadow Lott Eighty sive rod to a stake on the upland there making an Angle and runing south on the upland sour rod to Where it began

furvayed by Nathan Heywood and approved of by the Committee viz Jofiah Willard Edward Hartwell Nathan Heywood and Jonathan Willard

Recorded March the 4<sup>th</sup> Anno Domini 1731

†? Edward Hartwell Clerk.

### [35] DAVID GOULD.

Granted unto David Gould by the Committee apointed by the Great and General Court to alott and Grant out the Lands Contained in the township of Lunenburg to Grantees 44 acres and a half for a house Lott baring Number 36.

# [36] Benjamin Cory of Lunenburg.

Granted to Benjamin Cory By the Committee appointed by the Greate and General Court to aLott and Grant out the Lands Within the town of Lunenburg to Granttees forty four acres and a quarter number 37 to Gether With all the rights and Divisions of Land ariseing therefrom or belonging thereto

## Lunenburg November ye 7th 1730.

House Lott
No 37
Number 37 the Contents of Which is 44 acres
and a quarter begining at a Certain heap of Stones Erected
for the fouth East Corner and runing north 4 degrees West
on Lott No 36. 158 rod there making an Angle and Runing West 45 rod to apillar of stones there making an Angle and Runing fouth 4 deg East on Lott No 38 158 there
Making an Angle & runing East on Land Left for a high
Way 45 rod to Where it Began

furvayed by Nathan Heywood and approved of by the Committee viz Jofiah Willard Edward Hartwell Jonaathan Willard and Nathan Heywood

Recorded May the 26th 1732

P Edward Hartwell Cler

# Lunenburg March the 18 1730/1

furvayed for Benjamin Cory fecond Division

Number No 71 the Contents of which is 70

acres Begining at a stake which is the sowwest

Corner and runing north 5 degree West on Land of Capt
Willard 160 rod to a stake there making an Angle and
runing west 5 Degrees south on Land of Lit Hartwell 70
rod to a dead white pine tree there making an Angle and
Runing south 5 Degrees East on Land of John Heywood
160 rod to a stake there making an Angle and runing
East 5 Degrees north on land of said Cory 70 rod to
where it began

furvayed by Nathan Haywood and approved of by the Committee viz Jofiah Willard Edward Hartwell Nathan Heywood and Jonathan Willard

Recorded February ve 6th 1722/3

7 Edward Hartwell Clerk

### [36<sup>2</sup>] Lunenburg May the 17<sup>th</sup> 1729

Laid out to Benjamin Cory by the Committe appointed thirty Eight aere and one Hundred and forty one rod of third Division Land the Right ariseing from house Lott No 37 and adjoyning to his 2<sup>d</sup> division and it bounds north on the Land of the

above faid Cory. West on the land of John Heywood south on Lancaster old township and East on the Land of Josiah Willard

Begining at a ftake which is the fouthwest Corner of his 2<sup>d</sup> Division and runing fouth five Degrees East seventy five rod to apillar of stones there making an Angle and Runing East twenty degrees south seventy seven rod to a pillar of stones there making an Angle and runing north sive Degrees West one hundred and Eight rod there making an Angle and Runing West sive degrees south seventy rod to Where it began

furvayed by Nathan Heywood and approved of by the Committee viz Jofiah Willard Edward Hartwell and Hilkiah Boynton

Recorded may the 31th 1729

P Edward Hartwell Clerk

### Lunenburg March the 18th 1730/1

Laid out to Benjamin Cory by the Committee appointed Eleven Acres and a quarter of Land in the foutheafterly part of faid township for an Equevilent to the town way which gos through his second Division

Begining at a red oak tree which is the fouth east Corner of Gibsons Lott and Runing East 5 Degrees North on land of John Heywood 25 rod and a half to a stake and heep of stones there making an Angle and runing north on Captain Goulds Land 63 rod to a stake there making an Angle and runing West on Land of David pearce 32 rod to a stake there making an angle and Runing south 6 degrees East on Land of the aforesaid Gibson 65 rod to Where it began

Survayed by and approved of by the Committee viz Jofiah Willard and Jonathan Willard Recorded February ve 6th 1732/3

7 Edward Hartwell Cler

### [37] NATHAN HEYWOOD

Granted to Nathan Heywood by the Committee appointed by the Greate and General Court to aLott and Grant out the Lands Within the town of Lunenburg to Granttee fifty one acres and a quarter of Land Within faid town for a house Lott bareing number thirty Eight to gether with all the rights and Divisions of Land and meadow beLonging thereto or ariseing therefrom

Lunenburg February the 24th 1729/30.

Survayed for Nathan Heywood House Lott House Lot No 38. No 38, the Contents of Which is fifty one acres and a quarter Begining at a pillar of ftones Erected for the Northeafterly Corner and runing West fourty nine rod to apillar of ftones there making an Angle and runing fouth one hundred and fifty two rod to an oak tree there making an Angle and runing East fifty nine rod to a pillar of ftones there making an Angle and and runing North five deg Weft one hundred and fifty three rod to Where it began bounded fouth on Northfield Road East on on Lott No 37 north and West on third Division Land furvaved by Nathan Heywood and approved of by the Committee viz Iofiah Willard Edward Hartwell Ionathan Willard and Nathan Heywood

recorded February the 25<sup>th</sup> annoque Domini 1730/31 Edward Hartwell Clerk

2d Division The Land of Nathan Heywood where he No 73 now Lives is fivety nine acres and a half of fecond Division Land and seventeen ares and a half of third Division Land all ariseing from house Lott No. 38.

Begining at a Certain Chefinut tree marked for the fouth Eafterly Corner of the fecond Division and runing fouth five degrees East on Land of John Heywood fourty fix rod to a pillar of stones in Lancaster Line there making An Angle and runing on said Line to the Corner of said township there making An Angle and runing on the Line of sale Lancaster new grant one hundred and seventy Eight rod to a pillar of stones there making An Angle and Runing East sive Deg North on Liue<sup>t</sup> Hartwells Land seventy nine rod to a pillar of stones there making an Angle and runing south sour deg East on Land of the aforesaid John Heywood one Hundred and sixty rod to Where it Began

furvayed by Nathan Heywood and approved of by the Committee viz Edward Hartwell Jofiah Willard Jonathan willard and Nathan Heywood

Recorded March the 17<sup>th</sup> annoque Domini 1730/31 P Edward Hartwell Clerk

# [37<sup>2</sup>] Lunenburg February ye 18<sup>th</sup> 1730<u>31</u>

furvayed for Nathan Heywood His Meadow Meadow Lott Lott belonging to House Lott No thirty Eight Lying Within William Wallases House Lott the Contents of Which is fix Acres begining at a Certain pine tree marked for the fouth eaft Corner and Runing Eaft thirty four deg thirty min North fixteen Rod and a half to apine ftump there Making an Angle and Runing North thirty degrees East Eight rod to a pine stump there Making An Angle and runing North twenty three Deg West fourteen rod to a black oak ftumpe there making an Angle and Runing North East Eighteen rod to an Elm stump there making an Angle and Runing fouth forty deg East nine rod to a pine ftump there making an Angle and Runing fouth fix deg West thirteen rod to a stak there making an Angle and runing Eaft thirty two Dege fouth fourty rod to a heep of ftones in borman's Line there making an Angle and runing West one deg fouth fixty three rod to where it began bounding all round on faid Wallafes Land

furvayed by Nathan Heywood and approved of by the Committee viz Josiah Willard Jonathan willard Nahan Heywood and Edward Hartwell

Recorded march the 17<sup>th</sup> anno Domini 1730/31 Edward Hartwell Clerk

# Lunenburg February the 4th 172930

Laid out for Nathan Heywood by the Committee appointed one Acre and 17 rod of Meadow Land on the East side of M<sup>r</sup> Bormans farm in part of the Equevelent for the Town way going in his home Lott

Begining at Catacoonamoug brook in the afore faid farm Line and runing North fixteen deg East on fi Line

twenty two rod to the brook again, there making an Angle and runing Eaft fourty deg fouth upon the brook fixteen rod there making an Angle and runing west forty degrees fouth upon the Brook fourteen rod there making an Angle and runing West twelve deg fouth on the brook Eight rod to where it began.

furvayed by nathan heywood and approved of by the Committee viz Jofiah Willard Jonathan Willard Edward Hartwell.

Recorded march the 17th 1730/31

Edward Hartwell CLerk

The other Lands of the above  $f^{d}$  Heywood are in the fecond part of this book at page -21.

# [38] MINISTERIAL LOTT.

Lunenburg April ye 24th 1733

Survayed the minifterial House Lott the Contents of which is fixty five acres and three quarters begining at a Certain pillar of Stones Erected for the Northeast Cornner of Woburn Farm and Runing South 15 Degrees East on said farm 147 rod to a pillar of stones thence Runing East 28 Degrees north on Isaac Farnsworths Lott 62 rod thence Runing North 28 degrees West on pools Lott 38 rod to a stake thence runing East 28 Degrees north on said pools Land 75 rod to a stake thence Runing West 42 Degrees north on Isaac Farnsworth meadow Lott 69 rod to a stake in the meadow thence runing West 46 rod to a stake thence Runing West 4 Degrees south 44 rod to where it Began

furvayed By Nathan Haywood and approved of By the Committee viz. Jofiah Willard Edward Hartwell and Recorded april the 9th 1736

7 Edward Hartwell Cler

Laid out by the Committee appointed fifty four acres and a half of Land in the foutheasterly Cornner of the Township of Lunenburg for part of the ministerial Land Begining at a pillar of stones Erected for the Corner of faid Township and runs North 17 degrees East on stow Line. 102. rod to apillar of stones then runs west on Capt Goulds Land 116 rod to a pillar of stones then runs south on Land of Nathan Heywood 40 rod to a pillar of stones then runs west on faid Heywoods Land 12 rod to a pond then runing by said pond 38 rod to Lancester Line then runing East 17 Degrees south on Lancaster Line 85 rod to where it Began.

furvayed By Nathan Heywood and approved of By the Committee viz Jofiah Willard Jonathan Willard and Edward Hartwell

Recorded April the 9th 1736.

P Edward Hartwell Cler

[38<sup>2</sup>] Lunenburg October ye 2d 1732

Survayed ye Minifteariel 2d Division number 45 the Contents of which is 55 acres and a half Begining at a Certain pillar of stones Erected for ye south Corner and runing North 30 degrees East on 2d Division No 44. 150. rod to a pillar of stones thence runing West 31 degrees 30 min. North on ye North range of 2d Divisions 64 rod thence runing south 26 Degrees West on 2d Division No 46. 151. rod to a pillar of stones thence runing East 31 degrees 30 minuts south 54 rod and a half to Where it began To Nathan Heywood survayer and approved of by the Committee viz Josiah Willard Edward Hartwell Jonathan Willard and Nathan Heywood

Record march ye 10th 1734

7 Edward Hartwell Clerk

Laid out by the Committee appointed for that purpose 68 acres of Land in the East part of the township of Lunenburg for part of the ministerial Land Granted by the Great and General Court Begining at a pillar of stones in stow Line Just By Groton south west Corner and runing by Groton Corner and runing north 17 Degrees East on Groton Line 308 rod to Catacoonamoog brook then runs up the Brook 26 rod then runing by and bounding on Catacoonamooge meadow 88 rod till it Coms to

Ephriam pearces, Land then runs Eaft 25 degrees fouth on faid pearces Land 6 rod to a ftake and heape of ftones then runs fouth 4 degrees Weft on faid pearces Land 77 rod to a ftake then runs Weft 25 degrees north on faid perces Land 20 rod to a pine tree then runs fouth 42 degrees Weft on on Land of Nathaniel page 91 rod to a ftake then runs fouth 34 rod on Capt Goulds Land to a pillar of ftones then runs Eaft 17 degrees fouth on faid Goulds Land 90 rod to where it Began

furvayed By Nathan Heywood and approved of by the Committee viz. Josiah Willard Edward Hartwell and Jonathan Willard

Recorded april the 9th 1736

P Edward Hartwell Cler

### [39] JEREMIAH ALLEN ESQR of Boston

Granted unto Jeremiah Allen Esq<sup>r</sup> by the Committee apointed by the Greate and General Court to aLott and grant out the Lands Within the Town of Lunenburgh to grantees forty nine ares and a half for a house Lott and Meadow Lott all in one Intire piece Lying in faid town and the House Lott is bareing Number forty the f<sup>d</sup> house Lott to gether with all the rights and Divisions of Land and meadow belonging thereunto or arising therefrom within faid Township are granted unto y<sup>e</sup> f<sup>d</sup> Jeremiah allen by the Committee above faid

### Lunenburg march ve 23d 1730

House Lot Survayed for Jeremiah allen Esqr house No. 40 Lott No – 40 With the meadow Lott Lying in and by the same the Contents of the Whole being forty nine acres and a half Begining at Certain popler tree marked for the Easterly Corner and runing North 26 Degrees West on Land of Joseph page 50. rod to a white oak tree there making an Angle and runing West 26 Degree fouth on Land of John Heywood 160 rod to a pillar of stones there making an Angle and runing fouth 29 Degrees East on Land of Ephraim Wetherbe and Daniel austin 49

rod to a heep of ftones there making an Angle and runing Eaft 21 Degrees North on Burbeens meadow Lott 84 rod to a ftake there making an Angle and runing North 9 Degrees East on Land of faid Joseph page 5 rod to a stake there making an Angle and runing Eaft 25 Degrees North on Land of faid page 70 rod to Where it began.

furvaved by Nathan Heywood and approved of by the Committee viz Edward Hartwell Nathan Heywood Iosiah Willard and

Recorded may the first day anno Domini. 1731 7 Edward Hartwell Clerk

### Lunenburg January the 22d 17301

2d Division Survayed for Jeremiah allen Esqr 2d Divi-No 57 fion No 57 on the foutherly fide of flatt hill the Contents of which is 57 acres and a half. Begining at a ftake which is the most wefterly Corner and runing North 17 deg East on Land Left for a high way 61 rod and a half to a ftak there making an Angle and runing East 31 degrees fouth on Lott Number 56, 152, rod to a ftake in groton Line there making an Angle and runing fouth 17 Degrees West on faid Line 62 rod to a stake there making an Angle and runing Weft 31 Degrees North on Lott No: 58, 152 rod to Where it began

furvaved by Nathan Heywood and approved of by the by the Committee viz the bounds of this Lott Include 6 acres of meadow of Nathaniel Harwoods this Lott being but 57 Acres and a half

(Edward Hartwell Hosiah Willard | Jonathan Willard & Nathan Heywood

Recorded May the first Day anno Domini. 1731 P Edward Hartwell proprietors Clerk

# [39<sup>2</sup>] Lunenburg February the 23<sup>d</sup> 1729/30

meadow Lotts Laid out by the Committee appointed 135 Acres of third Division Land to the Right of Jeremiah Allen Esqr three meadow Lotts and alowance

for Wayes Excepted in faid Lott Cituate by and In Cluding the pearl hill meadow.

Begining at a pillar of ftones in the Line of the north town being Erected for the Eafterly Corner of faid Lott and Runing fouth 32 deg. Weft by 2<sup>d</sup> Division Land of Johna Hutchens 145 rod to a pillar of stones there making an Angle and Runing West 32 deg north 149 rod to a stake on Common Land there making an Angle and Runing north 32 deg East 145 rod to the north town Line bounding on Common Land there making an Angle and runing East 32 deg south on faid Line 149 rod to Where It Began.

furvayed by Nathan Haywood and approved of by the Committee viz

Josiah Willard Edward Hartwell Nathan Heywood

Recorded December the 30<sup>th</sup> annoque Domini 1731 7 Edward Hartwell Cler

Lunenburg october the 12th 1747.

Laid out by the Committee appointed Eleven acres and one 100 rod in faid Township near the pearl hill meadows to make up whats an Equivilent for what is wanting in the Honourable James Allin second Division on flatt hill Number 57 which hath Nathaniel Harwoods meadow Contained in it it begins at a piller of stones fixteen rod from the southeast Corner of said Allins 135 acres and runs West 32 deg north on said Land twelve rod to a heap of stones then it runs south 31 degs West 160 rod on Mr William Browns Land to a heep of stones then it runs East 9 degrees north on Common Land 15 rod to a heap of stones thence runs north 31 degrees East on second Division Land 150 rod to where it began survayed by Nathan Heywood approved of by the Committee viz Nathan Heywood Edward Hartwell

Recorded December the 15th 1748

P Edward Hartwell Clerk

### [40] Joseph Page of

House Lott Granted to Joseph Page by the Committee appointed by the Greate and General Court to a Lott and Grant out the Lands within the town of Lunenburgh to grantees fifty two acres and forty four Rod for a House Lott Bareing Number forty one together With all the rights and Divisions of Land be Longing thereunto — —

Survaved for Joseph Page January the 14th 1729 30 House Lott No forty one the Contents of Which is fifty two Acres and forty four rod and a meadow Lott and a piece of third Division Land ariseing from the above said House Lott which are ten acres and seventy five rod the Contents of the Whole being fixty two Acres and one Hundred and nineteen rod all in one intire piece highwayes going through the fame. Begining at a stake set up for the fouth Corner of the House Lott and Runing Thirty feven degrees thirty minits East one Hundred and fixty rod on fifk Lott making an Angle and runing Weft thirty fix degrees thirty minits North twenty Eight rod and a half partly on Capt Goulds meadow Lott and partly on Common Land, making an Angle and runing West thirteen degrees south one hundred and seven rod and a half to apillar of ftones bounding Chiefly on Land Laid out to faid page making an Angle and Runing fouth twenty fix degrees feventy fix rod on ftiles and Allen making an Angle and Runing West twenty five degrees fouth on Allen feventy two rod there making an Angle and Runing fouth fourteen Degrees West fix rod there making an Angle and runing fouth twenty nine Degrees East twenty one rod and a half on burbeen and wetherbe. making an Angle and runing West twenty nine Degrees fouth twelve rod on Wetherbe, making an Angle and runing fouth Eleven degree Eaft twenty one rod on Auftan making an Angle and Runing East twenty degrees North thirty one rod on fiffs meadow making an Angle and Runing north fix Degrees Eaft twenty fix rod making an Angle and Runing East fifteen Degrees fouth thirty one rod to Where it began

furvayed by Nathan Heywood and approved of by the Committee viz Josiah Willard Edward Hartwell Jonathan Willard and Nathan Heywood

Recorded August the feventh Day in the year of our Lord one thousand seven hundred and thirty

7 Edward Hartwell Clerk.

### Lunenburgh april ye 22d 1729.

Laid out to Joseph Page by the Committee twelve acres and one hundred and thirty nine rod of third Division Land with a Lowance for a highway belonging to house Lott Number forty one adjoyning to his house Lott beginning at apillar of stones and Runing East thirty five degrees North fifty nine rod there making an Angle and runing West thirty three degrees north forty nine rod there making an Angle and Runing West twenty Eight Degrees fouth thirty four rod there making an Angle and Runing south twenty Eight Degrees East forty Eight rod to where it began

furvayed by me Nathan Heywood and approved of by the Committee viz Josiah Willard, Edward Hartwell and Isaac Farnsworth

Recorded August the feventh Day in the year of our Lord one thousand seven Hundred and thirty.

P Edward Hartwell CLerk

## [41] JOHN FISK of

Granted to John Fisk by the Committee appointed by the Greate and General Court to a Lott and Grant out the Land Within the town of Lunenburgh to Granttees forty Eight acres and twenty five rod for a house Lott and meadow Lott Lying in the House Lott together with all the rights and Divisions of Land beLonging thereunto—

### Lunenburgh January the 26th 1729/30

Hofe Lott furvayed for John Fisk four pieces of Land No 42 the first was his house Lott Number forty two the Contents of which is fourty Eight acres and twenty-five rod Begining at a stake set up for the norwest Corner

and runing East 36 degrees thirty minits fouth fifty rod on the highway there making an Angle and runing north thirty: 7: East one hundred and fourty nine rod fixty nine rod on Whetneys Lott and Eighty rod on Common Land making an Angle and runing north twenty degrees West fifteen rod on Common Land making an Angle and runing West fourty degrees North thirty five rod to a stake in the meadow there making an Angle and runing fouth thirty feven degree thirty minits west one hundred and fixty rod on Joseph Pages Lott to where it Began fecond peice was one acre and a half adjoyning to the abovefaid house Lott. begining at a Chesnut tree marked for Whitneyes Corner and runing fouth forty two Degrees Eaft feven rod and a half on Com-Divition mon Land to a Chefnut tree there making an Angle and runing North thirty nine Degrees thirty minits East twenty two rod to a popler tree on Common Land

nineteen rod on Common Land to a pine tree which is a rangeing mark for his house Lott there making an Angle and runing fouth thirty feven Degrees Weft on his own house Lott thirty Eight rod to Where it Began 3dthe third piece was three acres and feventy Divition two rod on the other fide of the highway one acre and one hundred thirty five rod to make up what is wanting in the house Lott the Remainder is third Division Land begining at a White oke tree and Runing West twenty four Degrees North twenty three rod to a ftake there making an Angle and Runing fouth four Degree Weft twenty Eight rod to a stake there making an Angle and runing fouth twenty four Degrees West thirty fix rod to a White oke tree there making an Angle and Runing North thirty feven deg Eaft fixty three rod to where It began

there making an Angle and runing North Ten degrees Eaft

Survayed by Nathan Heywood and approved of by us the fubscribers and ordered to be recorded viz Josiah Willard Edward Hartwell Hilkiah Boynton Jonathan Willard and Nathan Heywood

Recorded August the Eight Day in the year of our Lord one thousand seven Hundred and thirty

p<sup>r</sup> Edward Hartwell Clerk

### [41<sup>2</sup>] Lunenburgh January the 26<sup>th</sup> 1729/30

furvaved for John Fisk Claimer meadow Meadow Lott No three which belonged to the right Lott No. 3. formerly was William Blunts and begins a greate White oke tree at the easterly End of the Meadow and runing North twelve Degrees West three rod to a ftake there making an Angle and Runing West twenty Degrees fouth partly on pages and on Auftins meadow feventy five rod to a White oke tree there making an Angle and Runing fouth fourty one Degrees East on the Clay pitt Land thirteen rod to a ftake there making an Angle and runing East nineteen Degree thirty minits North fixty rod to a ftake there making an Angle and runing North twenty five Degrees East fourteen rod to Where it began

Survayed by Nathan hewood and approved of by the Committee viz Jofiah willard Edward Hartwell Hilkiah Boynton Jonathan Willard and Nathan Haywood

Recorded August the Eight Day in the year of our Lord one thousand seven Hundred and thirty

Pr Edward Hartwell Clerk

# Lunenburgh June the 16th 1729.

description and to John fifk ariseing from house Lott No fourty two on the Northerly fide of mulpus begining at a black oke tree and runing fouth thirty rod to a pine tree there making an Angle and runing south thirty Degrees East thirty rod to a pine tree there making an Angle and runing East twenty Degrees thirty mints south ten rod to a tree there making an Angle and runing fouth there there making an Angle and runing fouth fourty two Degrees East fixty rod to a little pine tree there making an Angle and runing North ninteen degrees East seventy six rod to a pillar of stones there making an Angle and runing West twenty five degrees North Eighty six rod to where it began

furvayed by nathan Heywood and approved of by the Committee viz Jofiah willard Edward Hartwell Nathan Heywood and Jonathan Willard Recorded August the Eight Day in the year of our Lord one thousand seven hundred and thirty

\* Edward Hartwell Clerk

The other Lands of the above faid John Fifk are Recorded in the fecond part of this book at page 23.

### [42] JONATHAN WHITNEY. of

Granted to Jonathan Whitney By the Committee appointed by the Grate and General Court to a Lott and Grant out the Lands within the town of Lunenburg to Granttees fifty acres of Land Within faid town for a House Lott Number forty five to gether with all the Rights and Divisions of Land that shall arise therefrom or be Longs thereto

# Lunenburg Sept ye 5th 1733.

House Lott Number 45 the Contents of Which is 50 acres Begining at a pillar of stones Erected for the North Corner and Runing fouth 24 Degrees East. 56. rod to a pillar of stones bounding on the Highway thence runing south 36 Degrees West on Jacob Goulds Lott. 164. to a pillar of stones thence runing North 24 degrees West on Jonas Gibsons Land 57 rod to a pillar of stones thence runing north 37 Degrees East: 164: rod to Where it Began survayed by Nathan Heywood approved of By the the Committee viz Josiah Willard Jonathan Willard Edwd Hartwell and Nathan Heywood

Enterd with the Records in the proprietors Book may the 4<sup>th</sup> annoque Domini 1734

P Edwd Hartwell proprietors Clerk:

# Lunenburg. Septim ye 5th 1733.

Meadow furvayed for Jonathan Whitney meadow Lott No 2. Lott No 2 the Contents of Which is 4 acres and  $\frac{3}{4}$  Begining at a ftake and heape of ftones Erected for the weft Corner and runing Eaft 20 degrees north on John Fifks meadow Lott 63 rod to a ftake thence runing fonth 32 degrees Weft on Land Land Left for away 24 rod to a pillar of ftones then runing Weft 24 degrees

fouth on m<sup>r</sup> prefcootts Land 34 rod then runing North 46 Degrees Weft on m<sup>r</sup> prefcotts Land 18, rod to Where it Began

furvayed by Nathan Heywood and approved of By the Committee viz Jofiah Willard Jonathan Willard & Edw<sup>d</sup> Hartwell and Nathan Heywood

entered with the Records in the proprietors Book May the 4<sup>th</sup> annoque Domini 1734.

† Edward Hartwell pro Clerk

[42<sup>2</sup>] Lunenburg December v<sup>e</sup> 7<sup>th</sup> 1731

House Lott furvayed for Jonathan Whitney House Lott No: 43 the Contents of Which is 22 Acres 34

Begining at a Certain heap of ftones which is the moft Wefterly Corner of faid Lott and runing North 36 degrees Eaft on John Fifks Lott 70 rod to a Chefnut tree there making an Angle and runing fouth 28 Degrees Eaft partly on faid fifks Land and partly on Common Land 56 rod to a pillar of ftones there making an Angle and runing fouth 37 degrees Weft on Thirftins Lott 71. to a black oak tree there making an Angle and runing north 30 Degrees weft 26 rod to a Chefnut tree there making an Angle and runing North 24 degrees Weft 24 rod to a white oak tree there making an Angle and runing north 20. degrees Weft. 6. rod to Where it Began

P Nathan Heywood furvayer

approved of by the Committee viz Josiah Willard Jonathan Willard Edward Hartwell and Nathan Heywood

Record may ye 4th 1734.

7' Edw! Hartwell pro! Clerk

[43] Benjamin Prescot of Salem

House Lott Granted to the Reverend Mr Benjamin No 44 Prescott By the Committee appointed By the Greate and General Court to aLott and grant out the Lands within the town of Lunenburgh to Granttees forty nine acres and a quarter of Land Within said town for a house Lott No forty four to gether With all the Rights and Divisions of Land Belonging there unto

Lunenburgh April the 10th 1730.

furvayed for the Rnd Mr Benja Prescott House Lott Number forty four the Contents of Which is forty nine acres and a quarter begining at a White oak tree for the Westerly Corner. and Runing fouth thirty degrees East fifty five rod to a stake and a heep of stones there making An angle and Runing North thirty seven degrees East one Hundred and sixty rod, there making an Angle and Runing West thirty six degrees North sifty rod, there making An Angle and Runing West sixteen degree north six rod there making an Angle and Runing south thirty six degree West one hundred and thirty sive rod to where It began

furvayed by Nathan Heywood and approve of by the Committee viz Josiah Willard Edward Hartwell Nathan Heywood and Jonathan Willard.

Recorded June the fifth day in the year of our Lord one thousand seven hundred and thirty by me

Edward Hartwell CLerk

### Lunenburgh April the 10th 1730.

furvayed for the reverend Mr Benja Pref-Second Divition cott a feeond Division Lott No: 44 which is No:44: Coupled to the house Lott a bove said by the General Courts Committee the Contents of Which is fifty one acres and one hundred and Eight rod. Begining at a Certain ftake fet up for the most foutherly Corner and runing North thirty degrees East one hundred and forty fix rod bounding on a Lott of Eleazar Boynton there making an Angle and Runing West thirty one Degree thirty minits North on John fifks Lott fifty five rod to a pillar of ftones there making an Angle and Runing fouth thirty one Degrees Weft on fecond Division one Hundred and forty fix rod to a ftake there making an Angle and Runing East thirty one Degrees thirty minits fouth fifty feven rod to Where it Began

furvayed by Nathan Heywood and approved of by the Committee viz Edward Hartwell Nathan Heywood Jofiah willard and Jonathan willard. Recorded october the tenth day in the year of our Lord one thousand seven Hundred and thirty by me

Edw<sup>d</sup> Hartwell Clerk

Lunenburgh June the 11th 1730.

furvayed for the Revd Mr Benja Prescoott Meadow meadow Lott No. one in Clay pit meadow No 1 in Clay pit and also Laid out by the Committee appointmeadow ed \*[Eight] acres and \*[3 quarters] of Land adjoyning thereto to make up what is Wanting in his fecond Division the Contents of the whole is Eight acres and fifty one rod Begining at a Cartain White oak tree marked for ve fouth Corner and runing North thirty degrees West on mr Gardner and on astains Lott fifty fix rod there making an Angle and runing North twenty fix degrees thirty mints East on said Aftain twenty two rod to a White oak tree there making An Angle and runing fouth forty one degrees thirty minits Eaft on Mr Fifks and on Whitneys meadow thirty one prescootts rod there making an Angle and runing Eaft other Lands twenty degrees North on Whitneys meadow are Recorded 41 rod there making an Angle and runing in ve fecond part of this fouth thirty fix degrees West on fd mr prefbook at cotts House Lott seventy one rod to where It page 5 Began

furvayed By Nathan Heywood and approved of by the Committee viz Jofiah willard Edward Hartwell Nathan Heywood and Jonathan Willard. ----

Recorded October the tenth Day in the year of our Lord one thousand seven Hundred and thirty

By me Edward Hartwell Clerk

# [43<sup>2</sup>] Lunenburgh May ye 28th 1730 -

Laid out by the Committe appointed Division Eighty Acres of Land to the Revent mr. Benjamin Present for a forth Division ariseing from the right or house Lott No forty sour Cituate and and Lying southeasterly from his third Division, beginning at a Chesnut tree

<sup>\*</sup>In the original the words in brackets are stricken out.

Which is the fouth East Corner of said third Division and runing runing south seventeen deg East on Land alreaddy Layed out Eighty one rod there making an Angle and runing West forty Degrees south Chiefly on Common Land a houndred rod there Making an Angle and runing North forty degrees West on Common Land forty rod there making an Angle and runing North nine Degrees West on Common Land one hundred and forty rod there making an Angle and runing East sisteen degrees south on the afore said third Division one hundred and three rod to Where it Began

furvayed By Nathan Heywood and approved of By the Committee viz Jofiah Willard Edward Hartwell and Jonathan Willard.

Recorded October the  $10^{\rm th}$  1730 — by me Edward Hartwell Clerk

Lunenburgh April ye 14th 1729.

Dailer by the Committe appointed one hundred and feventeen acres and a hundred and twenty rod of Land for a third Division the right ariseing from house Lott number ten. Cituate at the aple tree hill Begining at a pillar of stones and runing North twenty five deg East one hundred and seventy two rod to a pillar of stones there making an angle and runing East twenty sive degrees south one hundred and twenty rod to a pillar of stones there making an Angle and runing south twenty sive degrees west one hundred and forty two rod to a pillar of stones there making an Angle and runing west nine degrees North one hundred and twenty two rod to where it Began

furvayed by Nathan Heywood and approved of by the Committ viz Johah Willard Edward Hartwell and Nathan Heywood

Recorded october the tenth Day in the year of our Lord one thousand seven hundred and thirty —

P Edward Hartwell CLerk

Lunenburgh February the twenty feventh. 1729/30—
3d Division

Laid out by the Committee appointed one

Hundred and twenty ares of third Division

Land to the Reverend Mr Benjamin Prescott. ariseing from
the right number forty four scituate and Lyeth towards
the southwest Corner of said Township. Begining at a
Cartain Chestnut tree marked for the southeastly Corner
and runing north sisteen degrees East on Common Land
one hundred and sixty rod to a heepe of stones there
making an angle and runing west sisteen degree north one
hundred and twenty rod on Common Land there making
an angle and runing south sisteen degrees west on Common Land one hundred and sixty rod making an angle
and runing East sisteen degree south on Common Land

furvayed by Nathan Heywood and approved of by the Committee Jofiah Willard Edward hartwell and Nathan Heywood

Recorded october the Eight Day in the year of our Lord one thousand seven hundred and thirty ——

P Edward Hartwell Clerk

# [44] JONATHAN WHITNEY Junior of

one hundred and twenty rod to where it began.

### [45] Moses Gould of

Granted unto Moses Gould by the Committee appointed by the Great and General Court to a Lott and Grant out the Lands Contained Within the township of Lunenburg to Granttees 49 acres for a House Lott Number 46 to Gether With all the Rights and Divisions of upland and meadow that beLongs thereto or that shall arise there from.

Recorded December ye 27, 1732.

7 Edward Hartwell Cler-

Lunenburg September the 5th 1733.

House Lott Survey! for Jacob Gould Claimer House No. 46 Lott No. 46. the Contents of which is 49 acres. Begining at the most northerly Cornner and runing fouth 36. degrees west on Jonathan whitneys Land 164 rod to a pillar of stones then runing south 24 deg

Eaft on Gilfons Land 55 rod and a half to a ftake then runs north 35 degrees Eaft on George Wheelers Land 164 rod to a heep of ftones then runing North 24 degrees Weft on the high way 54 rod to Where it Began

P Nathan Haywood Survayer

and approved of by the Committee viz Josiah Willard Edward Hartwell Nathan Heywood and Jonathan Willard Recorded January the 28th 1734

7 Edward Hartwell Clerk

### [45<sup>2</sup>] Lunenburg March ye 23<sup>d</sup>: 1730<u>31</u>

principal desired furvayed for mofes Gould 2d Division No. No. 52 52 on flatt hill the Contents of Which is 53. Acres Begining at a pillar of stones Erected for the south West Corner and Runing East 31 degree fouth 59 rod to a stake there making an Angle and runing North 17 Degrees 30 minits East on Lott No. 51: 148 rod to a stake there making an Angle and runing West 31 degrees North 60 rod to a stake there making an Angle and runing south 18 Degrees West 148 rod to Where it Began

furvayed by Nathan Heywood and approved of By the Committee viz Jofiah Willard Edward Hartwell Jonathan Willard and Nathan Heywood

Recorded march ve 7th 1733./4

P Edward Hartwell Clerk

### [46] WILLIAM WHEELOR of

Granted to William Wheeler by the Committee appointed by the Great and General Court to a Lott and Grant out the Lands within the Town of Lunenburg to Granttees fifty one acres and an half of Land within faid Township for a house Lott No. 47 together with all the wrights and Divisions of Lands that beLongs thereto or shall arise therefrom.

## Lunenburg March the 5th 1744.

House Lott Then survayed for William and Francis
No 47 Allexander Claimers House Lott Numer forty
seven originally William Wheelers Lying in Lunenburg afore faid Containing fifty one Acres and an half

it begins at a pillar of ftones Erected for the moft northerly Corner of faid Lott and runs fouth thirty fix degrees Weft on Jacob Goulds Land and on Land belonging to the Heirs of Jonas Gilson Deceafed one hundred and fixty Eight rod then it runs fouth twenty four degrees Eaft on faid Gilfons Land and on Land belonging to John fwan fifty feven rod and an half then it runs north thirty fix degrees Eaft on Land of Mr. Robert Clark one hundred and fixty Eight rod to appillar of ftones then it runs north twenty four degrees Weft on a highway fifty feven rod and an half to where it first began

P Nathan Heywood fur!

approved of by the Committee viz Nathan Heywood Jonathan Willard and Edward Hartwell

Recorded may the 21st 1745

P Edward Hartwell proprietors Clerk

Lunenburg march the 6th. 1744.

Then furvayed for William and francis Al-2d Division exander Claimer fecond Division Number fixty No. 63 three in Lunenburg afore faid Cituate and Lying on the foutherly fide of flatt Hill Containing fixty one acres it begins at appillar of ftones Erected for the most foutherly Corner of faid Lott and runs West thirty one degree thirty minuts north on Land of Nathaniel Page and Mofes Mitchel one hundred and fixty one rod to a stake and heap of ftones then it runs North fixteen Degrees East on Land of Mr. Robert Clark fixty four rod to a heap of ftones then it runs East thirty one degrees thirty minuts fouth on Land of William and Joseph Moffet one hundred and fixty one rod then it runs fouth fixteen degrees West on a highway Laid out between the Lotts fixty four rod to where it began.

P Nathan Heywood fur

approved of by the Committee viz

Nathan Heywood Jonathan Willard & Edward Hartwell

Recorded may the  $21^{\text{ft}}$  1745.

Dedward Hartwell proprietors Clark

# [47] WILLIAM CLARK ESQR of Boston.

House Lott Granted to William Clark Esqr by the No. 48 Committee appointed by the greate and General Court to a Lott and Grant out the Lands Within the Township of Lunenburgh to Granttees forty nine acres of Land within said Town for a house Lott bearing number forty Eight to gether With all the Rights and Divisions of Land belonging thereunto — —

### Lunenburgh May the 4th 1730.

furvayed for William Clark Esq. House Lott Number forty Eight the Contents of Which is forty nine Acres. Begining at a heep of stones near the South side of the House by the High Way, and runing East ten Degrees thirty minits south twenty rod to a stake there making an Angle and runing North thirty seven degrees East on Beaths Lott one Hundred and sifty one rod to a maple tree, there making an Angle and runing north thirty three Degrees thirty minits West sifty sive rod to a stak near Wheelers fraim there making an Angle and runing south

The other lands of mr Clark are in ye fecond part of this book at page one: 2:

thirty fix Degrees thirty min West one hundred and fixty rod to a stak there making an Angle and runing south twenty sour degrees East thirty seven rod to where it Began

furvayed by Nathan Heywood and approved of by the Committee viz Josiah Willard Edward Hartwell Jonathan willard and Nathan Heywood

Recorded the twenty third Day of November In the year of our Lord one thousen seven Hundred and thirty

7 Edward Hartwell Clerk

- 22 By the Reverend Mr Andrew Gardner, for two third divisions of Two hundred and forty Acres arrising from House Lotts Number One and number Eighty four, lying East of Neesepegesuck Ponds.
- 24 By Capt Josiah Willard for four third divisions of. Four hundred and Eighty Acres arrising from House Lotts Number Forty Six Number Fifty four Number Eighty five and Number Eighty Six
  - 9 By Joshua Hutchins for three Common Rights after the Second division arrising from House Lotts Number Three Number Nineteen, and Number Seventy five.
- 22 By the Reverend Mr. Andrew Gardner for two Common rights after the third division arrising from House lotts Number One and Number Eighty four.

# [48] WALTER BEATH of Lunenburgh.

Granted unto Walter Beath by the Comfirst fecond mittee appointed by the Greate and and Genthird eral Court to a Lott and Grant out the Divition Lands Within the township of Lunenburg to Granttees forty five acres of Land Within faid town for a house Lott Number forty nine to gether With all the Rights and Division of Land and meadow arising therefrom or belonging thereto The Land of Walter Beath in Lunenburg the Contents of Which is two hundred and twenty two acres there being a first fecond and third Division. Begining at a Certain white pine tree near the Lower end of Mulpus meadows and runing Weft 30 Deg fouth by the meadows 72 rod to a ftake there making an Angle and runing fouth one Deg East near faid meadows 71 rod to a ftake there making an Angle and runing West on Heals meadow Lott 25 rod to a stake there making there making an Angle and runing north on Said Heals meadow 26 rod to a pillar of ftones there making an Angle and runing West 36 Deg fouth on thirstins Land 50 rod to a pillar of ftones there making an Angle and runing fouth thirty three Deg Eaft miftake on mr Clark Land thirty three rod to a ma-33: should have been 83 ple tree there making an Angle and runing fouth 37 Deg West on faid Clarks Land 151 on Clark rod. to a ftake there making an Angle and runing Eaft 10 Deg fouth partly on the road which goeth to Groton 108. rod to a ftake there making an Angle and runing fouth 17 Degs West on faid Clarks Land 50 rod to a ftake there making an Angle and runing Eaft 31 Degrees 30 minits fouth on faid fecond Division Land 143 rod to a ftake there making an Angle and runing north feventeen degr Eaft on faid fecond Division Land fixty four rod to a ftake there making an Angle and Runing West 31 Degs 30 minit north on Harwoods Land 143 rod to a ftake there making an Angle and runing North 17 Degs East on 2d Division Land 136 rod to a stake there making an Angle and Runing Weft 17 Degs north on faid Harwoods Land 40 rod to a ftake there making an Angle and Runing North 17 Degres Eaft on fd harwoods Land 40 rod to a ftake there making an Angle and Runing Eaft 17 Degs fouth on fd Harwood Land 40 rod to a stake there making an Angle and runing north 17 Degrees East on 2d Division Land 199 rod to a stake and pillar of ftones there making an Angle and Runing West 31 Degres north on 2d Division Land 44 rod to a stake there making an Angle and Runing fouth 10 Degrees West on Common Land 78 rod to Where it began approved of by the Committee viz Edward Hartwell Jonathan Willard Nathan Heywood and Benoni Boynton

Recorded December the 15th 1732.

P Edward Hartwell Clerk

# [48<sup>2</sup>] Lunenburg May the 9<sup>th</sup> 1729 ---

Meadow Lott Laid out to Walter Beeth by the Commit-No tee appointed  $5^a=52$  rod of Meadow Land and fom up Land tow acres to make up What is Wanting In his House Lott and three quaters and the remaider is third Division Beginning at a stake in the meadow and runing North 1 deg 30 mints East 70 rod to appillar of

ftones there making an Angle and runing Weft 34 deg fouth 18 rod to a White oake tree there making an Angle and runing fouth 59 rod to apillar of ftones there making angle and runing Eaft 3 deg fouth 13 rod to Where it began furvayed by Nathan Heywood and approved of by the Committee viz Jofiah Willard Jonathan Willard and Edward Hartwell

Recorded June the first anno Domini 1731.

7 Edward Hartwell Clerk.

### [49] Daniel Thurstain of

House Lott Granted unto Daniel Thurston by the Com-No. 50 mittee appointed by the Greate and General Court to a Lott and Grant out the Lands Within the town of Lunenburg to Granttees thirty four acres and fifty Rod Within faid town for a house Lott and meadow Lott all in one Intire piece to Gether With all the after Draughts and Divisions ariseing there from or belonging thereto. and the fd House Lott is Number (50) and Begins at a ftak and heap of ftones and runs fouth twenty four Deg East 101 rod to a stake there making an Angle and runing fouth 36 deg 30 mint West 36 rod there making an Angle and runing fouth 18 Degrees 30 min Eaft 14 rod there making an Angle and runing West 36 Deg fouth 20 rod there making an Angle and Runing north 24 deg West 104 rod there making an Angle and runing north 36 Deg 30 min East 60 rod to a stake and heap of Stones to Where it Began furvaved By Nathan Heywood July the 22d. 1729 and approved of By the Committee viz Edward Hartwell, Jofiah Willard Jonathan Willard Nathan Heywood and Jofhua Hutchens

Recorded march ye 3d 1729/30

🕆 me Edward Hartwell Cler

Lunenburg october ye 2d 1732.

Division Survayed Daniel Thirstin 2<sup>d</sup> Division No. No. 46
 46. the Contents of which is 64 acres. Begining at a certain Heap of Stones Erected for the fouth Corner and Runing North 26 Degrees East on on ye ministeriel 2<sup>d</sup> Division 151, rod to a pillar of stones thence run-

ing Weft 31. degrees. 30. minits north on the northerly range of Lotts 67 rod thence runing fouth 27 Degrees Weft on 2<sup>d</sup> Division No. 47. 151 rod. to a pillar of Stones thence runing Eaft 31 degrees 30 minits fouth 68 rod to Where it Began. pr Nathan Heywood furvayer.

allowed and approved of by the Committee viz Jofiah Willard Edward Hartwell Jonathan Willard and Nathan Heywood

Recored December the 5th 1732

pr Edward Hartwell Clerk

 $[49^2]$  Dec<sup>m</sup> 29. 1729.

Laid out By the Committee appointed 135 acres and 60 rod of third Division Land to Daniel Thurston belonging to House Lott No. 50) 15 acres and 110. rod of Which Land is to make up what is wanting in his house Lott and 119 acres & 110 rod of third Division Land belonging to said House Lott.

Begining at a pillar of ftones Erected for the fouth West Corner and Runing north 10. Deg East nineteen rod there making an Angle and runing north 34 deg 30 minits East 20 rod there making an Angle and Runing west 34 Degrees 30 minits north 70 rod there making an Angle and runing north 10 Degrees East 230. rod to a black oak tree there making an Angle and runing East 10 Degrees south 80 rod there making an Angle and runing fouth 10 Degree West 272. rod to a black oake tree there making an Angle and runing West 10 Degrees north 80. rod to Where it Began

furvayed by nathan Heywood and approved of By the Committee viz Edward Hartwell Nathan Heywood and Jonathan Willard

Recorded march ye 3d 172/30

7 Edward Hartwell Cler

Lunenburg November ye 30th 1731.

4th Division Laid out by the Committee appointed 86 acres of Land to Daniel Thurston for a 4th division ariseing from House Lott No. (50) adjoyning to his own 3<sup>d</sup> Division Begining at a White pine tree

marked for the most foutherly Corner and runing West 34 degrees 30 min north on Land of Jonathan Willard 72 rod to a black oak tree there making an Angle and runing north 10 deg Eaft on Common Land 200 rod to a pillar of Stones there making an Angle and runing Eaft 10 degrees fouth on Common Land 64 rod, to a read oak tree there making an Angle and runing fouth ten degrees West on the aforefaid third Division 230, rod to Where it Began

7) Nathan Heywood fur.

approved of By the Committee viz Jonathan Willard Edward Hartwell and James Jewell

Recorded June ye 23d anno Dommini 1732

P Edward Hartwell Cler

# [50] Jonas Gilson of

Granted to Jonas Gilson by the Committee appointed by the Greate and General Court to a Lott and Grant out the Lands within the Township of Lunenburg to Granttees forty five acres of Land within faid Township for a house Lott Number fifty three together with all the Divifions of upland and meadow that belongs there to or shall arise therefrom within said Town.

# Lunenburg November the 30th 1747.

House Lott furvaved House Lott Number fifty three No. 53 be longing to the Heirs of Jonas Gilson Late of Lunenburg Deceased it Contains forty five acres it begins at a Certain white oak tree marked for the most north eafterly Corner and runs Weft twenty nine Degrees fouth on Land of Robert Clark twenty four rod to a heap of ftones which is pages north Eaft Corner then it runs fouth one Degree East on pages Line two hundred and Eight rod to a heap of ftones by the north fide of Aaron Browns floop then it runs East Eight Degree fouth on the town road forty rod and an half to a ftump then it runs north four Degrees Weft on fecond Divifion Land of faid Gilsons two hundred and fixteen rod then runs North thirty Degrees West twelve rod to where it began † Nathan Heywood furvayer

and allowed of by the Committee viz Nathan Heywood Edward Hartwell and Jonathan Willard
Recorded December the 24th 1747

P Edward Hartwell proprietors Clerk

Lunenburg November the 30th 1747.

furvaved for the Heirs of Jonas Gilson Meadow Lott Late of Lunenburg Deceafed meadow Lott No 3 number three belonging to House Lott No: 53: scituate and lying in the meadow Called turkey Hill meadow the Contents of which is fix acres and 54 rod it begins at a Certain Dead tree marked for the fouth Corner and runs East twenty seven Degrees thirty minuts north on meadow Laid out to famuell page Late of Lunenburg Deceased forty three rod then it runs north twenty four Degrees Weft on Land of William Allexander twenty fix rod to a ftake then runs West twenty seven Degrees thirty minuts fouth on Meadow original Capt Ionathan Willards but now belonging to the Heirs of the faid Ionas Gilson thirty fix rod to a white oak tree then it runs fouth ten Degrees East on said Gilsons second Divifion Land twenty feven rod to where it began

7 Nathan Heywood furvayer

allowed of by the Committee viz Edward Hartwell Nathan Heywood and Jonathan Willard.

Recorded December the 25th 1747

7) Edward Hartwell proprietors Clerk

[50<sup>2</sup>] Lunenburg November the 30<sup>th</sup> 1747.

2d Division furvayed part of a second Division Number
 No 97
 97 belonging to the Heirs of Jonas Gilson
 Late of Lunenburg Deceased and is adjoyning to His first
 Division and Contains twenty seven acres

it begins at a Certain white pine bufh by the bever Damm of Turkey Hill meadow and runs north nine Degrees West twelve rod then it runs West nine Degrees south twelve rod then it runs north Eighteen Degrees thirty minuts West Eleven rod then it runs West twenty seven Degr north twelve rod then it runs West thirty one Degrees fouth ten rod and a half then it runs fouth thirteen Degrees West fix rod then it runs West twenty fix Degrees fouth twelve rod then it runs north twenty Degrees thirty minuts West Eight rod then it runs north twenty three Degrees East twelve rod to a stump then it runs north twelve Degrees thirty minuts East nine rod to a dead tree all the afore mentioned Lines bounding on the meadow Lotts belonging to the Heirs of famuell page Late of Lunenburg Deceased then it runs north ten Degrees West on meadow Lott belonging to the faid Gilsons Heirs twenty feven rod to a white oak tree then it runs North fix degrees West on Meadow Lott now belonging to the faid Gilfons Heirs but originally Capt Ionathan Willards thirty fix rod to a black oak tree then it runs East twenty seven Degrees thirty minuts north on faid meadow three rod and an half then runs north Eight Degrees West on Common Land fixty nine rod then it runs north twenty four Degrees West Eleven rod to a heap of ftones then it runs north thirty Degrees West forty three rod then it runs fouth four Degrees East on faid Gilsons House Lott two hundred and fixteen rod to a stump by the road then it runs East one Degree north by the Town Road feventy rod to where it began

7 Nathan Heywood furvayer

allowed of in order for Recording by the Committee viz Nathan Heywood Edward Hartwell and Jonathan Willard. Recorded December the 25th 1747.

7 Edward Hartwell proprietors Clerk

### [51] JACOB STILES OF

House Lott Granted to Jacob Stiles by the Committee No 56 appointed by the Greate and General Court to alott and Grant out the Land Within the town of Lunenburgh to Granttees fourty five acres and fixty Rod of Land Within faid town for a house Lott baring Number fifty fix to gether Withall the rights and Divisions of Land belonging there too or ariseing there from —

Survayed for Jacob Stiles House Lott Number fifty fix the Contents of Which is fourty five acres and fixty rod. Begining at a pillar of ftones Which is the Most northerly Corner of house Lott number fifty seven which said Stiles purchased of Cap<sup>t</sup> Josiah Willard and west thirty six deg South one Hundred and sourty seven rod upon the Northerly Line of the afore Said Lott to the pillar of stones which is the Corner of both Lotts there making an Angle and runing north thirty Degrees West sifty sour rod to a hemlock tree there making an Angle and and Runing East thirty two degrees north one hundred and sifty sour rod there making an Angle and runing south twenty one deg East sourty sour rod and a half to Where it began —

Survayed by Nathan heywood and approved of by the Committee viz Edward Hartwell Josiah Willard Benoni Boynton Hilkiah Boynton

Recorded December the twenty third Day in the year of our Lord one thousand seven hundred and thirty — — F Edward Hartwell Clerk

Meadow No furvayd meadow Lott Number feven feituLott 7 ate in uper Mulpus the Contents of which is four acres and and hundred and thirty rod and it is diferibed with meadow Lott nomber Eight as they ware both furvayed to gether for mr Nathaniel woods who bought the faid meadow Lott Number feven of the above faid ftiles and both meadow Lotts are discribed at page 52 which is mr Woods page and the Said meadow Lott Number feven was Coupled to Jacob ftiles house Lott Number 56. by the general Courts Committe

# Lunenburgh may ye. 15. 1729

Angle and Runing Weft twenty Eight Deg South one hundred and Eight rod upon Laneafter new Grant Line there making an Angle and Angle and and runing North thirty Degres Weft nine rod there Making an Angle and Runing Eaft

thirty feven Degree north one hundred and thirty two rod to Where it began

furvayed by Nathan Heywood and a lowed by the Committee viz Edward Hartwell Isaac Farnsworth and Jonathan Willard

Recorded December the twenty fourth Day in the year of our Lord one thousand seven hundred and thirty — — F Edward Hartwell Clerk

# [51<sup>2</sup>] Lunenburgh August ye 18th 1730

2d Division Survayed for Jacob Siles fecond division No 10 number ten the Contents of Which is fifty three Acres and a quarter beginning at a ftump and a ftake it being the most foutherly Corner and runing north thirty one degrees East on No 9 one Hundred and fourty nine rod to a ftake there making an Angle and Runing West thirty one deg thirty minits north on the North town Line fifty Eight Rod there making an Angle and runing fouth thirty five deg West on No Eleven one hundred and fourty nine rod there making an Angle and Runing Eaft thirty one degrees 30 minits South on Meadows and upland fifty fix rod to Where it began, furvaved by Nathan Heywood and approved by the Committee viz Edward Hartwell Josiah Willard Jonathan Willard and Nathan Heywood. Recorded December the twenty fix day in the year of our Lord one thousand seven Hundred and thirty

T Edward Hartwell Clerk

### Lunenburgh May the 15th 1729

House furvayed for Jacob Stiles Claimer House Lott Number — 57 — the Contents of Which is thirty seven acres and Eighteen rod begining at a pine tree and Runing West thirty seven degrees fouth one hundred and thirty two rod to a black burch tree there making an Angle and runing North thirty deg West fourty sour rod to a pillar of stones there making an Angle and Runing East thirty six degr North one hundred and sourty seven rod there making an Angle and

runing fouth twenty one degrees Eaft thirty rod to a pillar of ftones there making an Angle and runing fouth feven deg Weft nineteen rod to Where it began. furvayed by Nathan Heywood and approved of by the Committee Jofiah Willard Edward Hartwell Jonathan Willard and nathan Heywood

Edward Hartwell Clerk

# Lunenburg March the 19th 17301

3dLaved out by the Committee appointed Division one hundred and thirteen acres of Land on the West fide of Dorchefter farm in faid township to Iacob Stiles for his third Division belonging to house Lott No 56 and for an Equevilent to What is wanting In his house Lott and In his 2d Division and In his Meadow Lott Begining at Certain Elme tree in faid Dorcherster Line and runing West 42 degr fouth on Common Land 123 rod to apitch pine tree there making an Angle and runing Eaft 37 deg fouth on Common Land 16 rod to a ftake and heape of Stones there making an Angle and Runing fouth 7 deg Weft on Common Land 52 rod to a White pine tree there making an Angle and runing fouth 34 deg East on Common Land 130 rod to a pillar to a pillar of ftones there Making an Angle and Runing Eaft 30 degrees North on Common Land 55 rod to Dorchester there making an Angle and runing north 10 degrees Weft on faid Dorchester 225 rod to Where it began

furvayed by Nathan Heywood and approved of by the Committee viz Edward Hartwell Jonathan Willard and Nathan Heywood

Recorded January the 24<sup>th</sup> anno Domini 1731<sup>2</sup>
<sup>7</sup> Edward Hartwell Clerk

### [52] NATHANIEL WOODS of

Granted to Nathaniel Woods by the Committee appointed by the Greate and General Court to aLott and grant out the Lands Within the Town of Lunenburgh to granttee forty five acres of Land within faid town for a

house Lott Bareing Number fifty Eight to gether with all the rights and Divisions of Land belonging there unto

Hofe Lott No 58. House Number fifty Eight Bounds Norwesterly on the Land of Edward Hartwell 100 & seventy two rod and it Bounds northeasterly 55 rod on the Land of Jacob Stiles south easterly on the Line between Lancaster new grant and Lunenburgh southwesterly on Common Land.

### Lunenburgh august the 18th 1730

 $^{2d}$  Division Survayed for Nathaniel woods fecond Division No Eleven the Contents of Which is fifty four acres and a quarter — —

Begining at a pillar of ftones which is the Wefterly Corner and runing North thirty four deg East on Woods Lott one Hundred and forty nine rod to a pillar of ftones there Making an Angle and runing East thirty one deg thirty Min. fouth on the North Town Line fifty Eight rod and ½ to a pillar of ftones there making an Angle and runing fouth thirty five deg West on stiles Lott one Hundred and fourty Nine rod to a pillar of ftones there Making an Angle and runing West thirty one deg thirty minits North fifty feven rod to where It began, also aded by the Committee a piece at the fouth westerly end of faid Lott in part to make up What is Wanting in fd Lott. Confisting of one acre and a quarter and twelve rod — Begining at a ftake on the fouth fide of the brook Which is the corner of fome Land Laid out to Benoni Boynton thence runing North forty two deg East ten rod to the Corner of fd 2d division there Making an Angle and runing East thirty one deg thirty mins fouth on faid Division and so bounding on said Division on one side and on the other fide on the Brook furvaved by nathan Hevwood and approved of by the Committee

> Jofiah Willard Edward Hartwell Jonathan Willard & Nathan Heywood

#### Lunenburgh January the 6th 1729/30. — —

Meadow furvayed for Nathaniel Woods Claimer No.8 two Meadow Lotts the one being Number meadow 7 Eight Laid to his house Lott the other being Number feven which fd Woods bought of Jacob Stiles both feituate in uper mulpus the Contents of one being fix acres and a 1 the other being four acres and one hundred and thirty rod begining at pillar of ftones Which is the Northerly Corner and runing Eaft thirty one deg thirty Min. fouth Crofs the Ends of both meadow Lotts thirty nine rod there making an Angle and runing fouth twenty Eight deg. West fifty four rod there making an Angle and runing Weft twenty four rod there making an Angle and runing North thirteen deg East seventy one rod to Where It began

furvayed by Nathan Heywood and approved of by the Committee viz Jofiah Willard Edward Hartwell Jonathan Willard and Nathan Heywood

Recorded october the twenty Ninth in the year of our Lord one thousand seven Hundred and thirty

7 Edward Hartwell Clerk

### [53] Peter Harwood of.

House Lott Granted unto Peter Harwood By the Com-No. 59 mittee appointed By the Greate and General Court to a Lott and Grant out the Lands Within the town of Lunenburgh to Granttees fourty five Acres of Land Within Said Town for a house Lott Numbur fifty nine to to gether With ail the Rights and Division of Land belonging there unto. Laid out to Nathaniel Harwood Claimer By the Committee appointed thirty five acres of Land feituat Eafterly from the apple tree hill it being a part of the House Lott No. 59 and it is bounded northwesterly on Common Land Eighty rod fouthwesterly it Bounds on Common Land feventy two rod fouth eafterly it Bounds on Common Land fixty two Rod Northeasterly It Bounds on John Whitneys house Lott Recorded by order of the Committee viz Josiah Willard Edward Hartwell Hilkiah Boynton and Jonathan Willard

and Survayed By Sam! Jones. Recorded December the twenty fecond Day in the year of our Lord one thousand feven hundred and thirty

7 Edward Hartwell Clerk

Lunenburgh May the Eighth Day 1729 ---

House Lott Laid out to Nathaniel Harwood Claimer ten acres of first Division Land to make up the whole of the above sd house Lott No 59. Begining at a pillar of stones and Runing North Eighteen Deg East fourty Rod to a pillar of stones there making an Angle and runing West Eighteen Degrees North sourty rod to a pillar of stones there making an angle and Runing south Eighteen Degrees West sourty rod to a pillar of stones there making an Angle and Runing East Eighteen deg south sourty rod to Where it began — Survayed by Nathan Heywood and approved of by the Committee viz Edward Hartwell Josiah willard Jonathan willard and Nathan Heywood

Recorded December the twenty feeond Day in the year of our Lord one thousand seven Hundred and thirty

7 Edward Hartwell Clerk

# Lunenburgh November 2d 1730

Survayed for Nathaniel Harwood Claimer fee-2d Division No 65 ond Division Number fixty five on the flatt hill the Contents of Which is fourty feven acres and a half begining at a ftake and Heap of Stones Which is the Most foutherly Corner and runing North feventeen Deg Eaft on Land Left for a highway fixty rod there making an Angle and runing west thirty one degrees thirty minits north on Lott No fixty fix one hundred and twenty Eight rod there making an angle and and runing fouth feventeen Degrees West on Beaths Land fixty one rod there making an Angle and runing East thirty one degres thirty minits fouth one hundred and twenty Eight rod to Where it began Survaved by nathan heywood and approved of by the Committee viz Josiah willard Jonathan willard Edward Hartwell and Nathan Heywood

Recorded December the twenty fecond Day in the year of our Lord thousand seven hundred and thirty . . . By me Edward Hartwell Clerk.

[532] Lunenburgh December the 28th 1729 ----

Laid out by the Committee appointed fixty 3d Division fix acres and fixty rod of third Division Land to Nathaniel Harwood Claimer arifeing from house Lott No 59-lying between pearl hill and apple tree hill. begining at a pillar of ftones at the Corner of Land Laid out fd Harwood and runing west twenty five degres north one hundred and Eighteen rod on Whitneys Land there making an Angle and and runing fouth twenty five deg West one hundred rod there making an Angle and runing East fifteen degr fouth one hundred and nineteen rod there making an Angle and runing north twenty five degres East Eighty rod on faid harwoods Line to Where it began Survayd by nathan heywood and approved of by the Committee viz Edward Hartwell Josiah Willard Jonathan Willard and Nathan Heywood

Recorded December the 22<sup>d</sup> annoque Domini. 1730. Bdward Hartwell Clerk

# Lunenburg December the 18th 1730.

meadow Lott Survayed for Nathaniel Hawood Claimer No. 1 meadow Lott No. 1. in Beaver pond meadbeaver pond ows the Contents of which is fix acres. bemeadows gining at a Certain take and heape of ftones on the Westerly fide of faid meadow Lott and Runing fouth 30 Degree on a pine ridge 8 rod there making an Angle and runing East 24 Degrees fouth on fd pine ridge 17 rod to Groton Line there making an Angle and runing fouth 17 deg West on s.d Line 32 rod to a stake there making an Angle and runing Weft 31 dege 30 minits north on 2d Division Land 12 rod there making an Augle and runing north by the upland 4 rod there making an Angle and runing weft 40 dege north on the upland ten rod there making an Angle and runing north 25 Degrees Eaft on the upland 16 rod there making an Angle and runing weft 20 Degrees North 4 rod by the upland there making an Angle and runing Weft 34 degre fouth 14 rod by the upland there making an Angle and runing Weft 40 degrees north by the upland. 6. rod there making an Angle and runing north 48 Degrees Eaft by the upland 4 rod there making an Angle and runing north 22 rod there making an Angle and runing Eaft 40 Degree north by the upland 5 rod to an oake ftumpe there making an angle and runing fouth 45 Degrees Eaft on meadow 18 rod to Where it Began

Survayed By Nathan Heywood and approved of by the Committee viz Jofiah Willard Edward Hartwell Jonathan Willard and Nathan Heywood

Recorded October the 8<sup>th</sup> annoque Domini. 1731.

†\* Edward Hartwell Cler

Lunenburg December the 18th 1731.

Laid out by the Committee appointed 80 3d Division acres of Land to nathaniel harwood Claimer — for part of a third Division ariseing from house Lot No. 59: and to make up what is found wanting in his 2d Division Begining at a Certain White oake tree marked to Ward the northwest Corner of said Land and runing north 17 Degrees Eaft 23 rod to a stake which is prescott Corner and making an Angle and runing Eaft 32 Degrees fouth on faid prescotts Line 115 rod there making an Angle and Runing South 32 Degree West on Common Land .119. rod to Ensign Willards Land there making an Angle and runing West 30 Degrees north partly on faid Willards Land 29 rod there making an Angle and runing West 43 Degrees 30 minits north on Common Land 92 rod there making an Angle and runing north 40 Degrees Eaft on Common Land 80 rod to Where it Began. Survayed by Nathan Heywood and approved of by the Committee viz Edward Hartwell Jonathan Willard Jofiah Willard and Nathan Heywood

Recorded october the 8th annoque Domini. 1731.

# [54] Benoni Boynton of

# [ $\mathbf{54}^2$ ] Lunenburgh October the $14^{th}$ 1730 — —

Laid out By the Committee appointed 4th Division two Hundred acres of Land to Elifha Smith Claimer the right arifeing from house Lott number Eighty one Hundred and twenty acres of Which Land is third Division. and Eighty acres of which Land is fourth Divifion scituate and Lyeth in the Westerly Part of said townflip. Begining at a Cartain ftake and Heepe of ftones Erected for the Southeast Corner and runing North fifteen degr West on Common Land one hundred and fixty rod to a pillar of ftones there making an Angle and runing West fifteen Degr south on Common Land two Hundred rod to a pillar of ftones there making an Angie and runing fouth fifteen degrees Eaft on Common Land one Hundred and fixty rod to pools Land there making an Angle and runing East fifteen degr north two hundred rod one hundred and Eighty rod on the Land Laid to three of the pools and twenty rod on Common Land to where it began furvaved by Nathan heywood and approved of by the Committee viz Jofiah Willard Edward Hartwell and Ionathau Willard

Recorded November the twenty feventh Day in the year of our Lord one thousand seven hundred and thirty

† Edward Hartwell Clerk

# Lunenburg January ye 11th 1730/1

Meadow Survayed for Benoni Boynton meadow Lott No. 5 in upper mulpus the Contents of which is five acre.

Begining at a red oak tree marked on the wefterly fide of faid meadow Lott and runing Eaft 31 Degrees fouth 31 rod and a half to a pillar of ftones there making an Angle and runing north one Degree Weft on meadow Lott Number four. 48 rod to a ftake there making an Angle and runing Weft 38 Degrees north nine Rod and a half to a ftake there making an Angle and

Runing South 25 degrees Weft 43, rod to Where it began Survayed by nathan Heywood and approved of by the Committee viz Josiah Willard Jonathan Willard Nathan Heywood & Edward Hartwell

Recorded December the 9th 1732.

7 Edward Hartwell Clerk

### [55] WILLIAM WALLIS

Granted unto William Wallis By the Committee appointed by the Greate and General Court to a Lott and Grant out the Lands Within the town of Lunenburgh to Grantees House Lott No 62 together With all the rights and Divisions of Land beLonging there unto or ariseing there from, and the said House Lott No 62 falling within Lancaster new Grant, the Committee appointed by the proprietors of the town of Lunenburg for that purpors Laid out to the said William Wallis sixty acres of Land Within said Lunenburg for an Equevilent for his house Lott afore fil

January the 13th 173031 furvaved for Wil-House Lott No. 62 liam Wallis House Lott No. 62. Includeing Nathan Heywoods meadow Lott, the Contents of the Whole is 67. Acres and a half -- Begining at a Certain White oak tree marked for the Northeast Corner and Runing fouth 2 deg 30 minits East fifty nine rod to a ftak there making an Angle and runing West thirteen degree thirty minits fouth partly on Bormans farm Eighty nine rod to a ftak there making an Angle and runing West 2 deg 30 minit fouth on faid farm feventy Eight rod to a ftake there making an Angle and runing North 2 degs 30 mits West fixty five rod to a stak there making an Angle and runing Eaft 6 deg North one hundred and fixty fix rod to Where it began, furvaved by Nathan Heywood and approved of by the Committee viz Jofiah Willard Edward Hartwell Jonathan Willard and Nathan Heywood. Jonathan Hartwell

Recorded March ye 26. annoque Domini. 1731.

7 Edward Hartwell Clerk

Lunenburg march ye 24. 172930

furvayd for William Wallas fecond Divi
Division fion No. 25 the Contents of Which is 53 Acres. Begining at a maple tree marked for the West Corner and runing East 31 degr 30 mints south 57 rod and a half to a heep of stones there making an Angle and runing North 28 deg 30 min East on Lott No. 24. 150. rod to a stake there making an Angle and and runing West 31. deg. 30. mini North on the North town Line 56 rod to a stake there making an Angle and runing south 30. deg West. 150 rod to Where it Began

furvayed by Nathan Heywood and approved of by the Committee viz Edward Hartwell Hartwell Josiah Willard Jonathan Willard and Nathan Heywood ———

Recorded March ye 26 Annoque Domini. 1731

7 Edward Hartwell Clerk — —

\*the other Lands of the faid William Wallas are Recorded at page 33 in the in the 2<sup>d</sup> part of this Book.

[55<sup>2</sup>] Lunenburg December the 16<sup>th</sup> 1729.

Laid out to William Wallas by the Com-3d Divition mittee appointed 55 acres and 94 rod of third Division Land the right ariseing from house Lott No 62. begining att a stake set up for the south west Corner of faid wallases first division and runing west 2 deg south 82 rod Chiefly on bormans farm there making an Angle and runing north 25 deg west 94 rod on Houghtons 2d Division there making an Angle and runing East 18 degres north 30 rod Cheifly on Land Laid out to Houghton to make up what was wanting in his first Division Lott there making an Angle and runing East 72 rod on Common Land there making an Angle and runing fouth 3 deg East 32 rod on Land Laid out to Capt Josiah willard to a pine tree there making an Angle and runing East 8 deg north 20 rod there making an Angle and runing fouth 62 rod to Where it begun on faid Wallases first division

furvayed by Nathan Heywood and approved of by the Committee — viz Edward Hartwell Johah Willard Jonathan Willard and Nathan Heywood

<sup>\*</sup>In the original this was written in the margin.

Recorded March the 26 annoque Domini. 1731.

P Edwd Hartwell Clerk

Lunenburg December the 16th 1729.

3d Division Laid out by the Committee appointed 31 acres and 72 rod of third Division Land to William wallas arifeing from house Lott No. 62. Begining at a pillar of ftones Erected for the Norwest Corner and runing fouth one degree East 55 rod to a white oak tree on Land Laid out to Haftings there making an Angle and runing East 7 Degr north 28 rod to a white oak tree on fd wallases first division there making an Angle and runing fouth 2 deg Eaft 59 rod on faid wallases first Division there making an Angle and runing west 13 deg fouth 8 rod to a white pine tree marked for Bormans Corner there making an Angle and runing fouth 16 deg weft 7 rod on Bormans farm there making an Angle and runing East 10 degr fouth 12 rod on Common Land there making an Angle and runing north 18 deg Eaft 40 rod to a black oake tree on Common Land there making an angle and runing Eaft 34 deg north 63 rod on Common Land there making an Angle and runing West 26, deg north 109 rod on third division Land Laid out to famil page to where it began furvayed by Nathan Heywood and approved of by the Committee viz Edward Hartwell Jonathan willard and Nathan heywood

Recorded march the 26. annoque Domini 1731. Edw<sup>d</sup> Hartwell Clerk

Lunenburg January the .13th 1730.

acres of third Division Land to make up What is wanting in William Wallases third Division. ariseing from House Lott No 62. adjoyning to said Wallases meadow Lott begining at a Certain pine tree marked on the Easterly part of said Land and runing north 11 deg on Common Land 76 rod to a burch bush which is dodges Corner there making an Angle and runing south 16 deg West on Bormans farm 71 rod there making an Angle and runing south 40 deg East by the brook 20 rod

there making an Angle and runing fouth 35 deg Weft on faid Wallafes own meadow 38 rod there making an Angle and runing 43 deg Eaft on faid meadow Lott 18 rod there making an angle and runing North 29 deg Eaft Cheifly on fd meadow Lott 60 rod to where it began Survayed by Nathan Heywood and approved of by the Committee viz Jofiah Willard Jonathan Willard and Edward Hartwell and Nathan Heywood

Recorded March the 26<sup>th</sup> annoque Domini 1731 7 Edwd Hartwell Clerk

[56] John Haistings of march the 28th 1766.

furvaved for Andrew mitchel Claimer the Land where he now Dwells in the Eafterly part of Luneuburg the Contents of which is fifty two acres it Begins at a Litle white oak tree which is the northeaft Corner of it and runs West Eight Degrees fouth ninty two rod bounding parly on Land of John Richards and parly on Land belonging to the Heirs of Robert Clark Deceased to a heap of ftones then it runs fouth two Degrees East ninty one rod Bounding on the the Land belonging to the faid mitchel to a heap of ftones then it runs East ten Degrees north ninty two rod bounding on Land belonging to mr James Gordon to a stake and heap of stones in the road thence north two Degrees West ninety four rod to the first mentioned white oak tree bounding Chiefly on or all the way on Common or undivided Land furvayed by Nathan Heywood furvayer approved of by the Committee viz Edward Hartwell Joshua Hutchings and Nathan Heywood and ordered to be Recorded.

Recorded April the 3d 1766.

P Edward Hartwell Proprietors Clerk

[57] School Lott.

Laid out for the use of the schoole in Lunenburg one hundred and fixty nine acres of Land on the Easterly side of pearl hill it begins at a heap of stones being southerly or foutheasterly Corner of faid Land and runs North feventy one rod on Land formerly belonging to Robert Commings to a heap of ftones then it runs West thirty one degrees north one hundred and thirty three rod bounding on the Land of feveral feeond Divifious thence West fourteen degrees fouth one hundred and Eleven Rod bounding on Land formerly belonging to Col. Brown thence runs fouth ninteen Degrees West twenty three rod on Land belonging to the Heirs of Capt John Gibson Deceafed thence West ninteen Degrees north five rod on faid Gibson thence fouth fixteen degrees West Eight rod then it runs forty degrees Eaft on Land of Reuben Gibson one hundred and ninty five rod then it runs north fourteen degrees Weft fixty feven rod on Land formerly belonging to Secretary Willard thence Eaft one hundred and forty rod on faid Willards Land to where it began furvaved by Nathan Heywood and approved of and ordered to be Recorded by Edward Hartwell Nathan Heywood and Benja Goodridge

Recorded February the 22d 1764
7 Edward Hartwell proprietors Clark

# [58] DAVID PEARCE of

Granted unto David peace by the Committee appointed by the greate and General Court to a Lott and grant out the Lands within the town of Lunenburgh to Granttees forty nine acres and a half of Land Within faid town for a house Lott bareing Number 65 together with all the rights and Divisions of Land belonging thereunto.

House Lott No. 65

Survayd for David pearce house Lott Number 65 the Contents of which is forty nine acres and a half. Begining at a stake set up for the fouth East Corner and runing West 26 Degree fouth on Joshna Goodridges Lott 48 rod to a stake there making an Angle and runing North 26 Degrees West on Benjamin goodridges 2d Division and on James Jewells Land. 168 rod to a stake there making an Angle and runing East 24 Degrees North party on the woborn farm and partly on the goare of Land by woborn farm 47 rod to a pillar of stones there making an Angle and runing south

26 Degrees East on Farmsworth Lott 166 rod to Where it began

furvayed by Nathan Heywood and approved of by the Committee to viz Edward Hartwell Jofiah Willard Jonathan Willard and Nathan Heywood

Recorded may the first Day annoque Domini. 1731 7 Edward Hartwell Clerk

Lunenburg December ye 30th 1730.

House Lott furvayed for David Pearce Claimer House No. 88 Lott No --- 88 and the fecond Division belonging to faid House Lott they both Lying together in one Intire piece the Contence of the Whole being 121 Acres and a half. Beginning at a pillar of ftones Which is the Norwest Corner and Runing East 5 Degrees North partly on Ephraim Pearce and Partly on Land of Eleazer Houghton 110 rod to a finall pine tree there Making an Angle and runing South 22 deg East on Bormans farm 37 rod to a White oak tree there Making an Angle and Runing fouth 7 Degrees East on third Division Land belonging to the fame right 106 rod to a ftake there making an Angle and runing West 6 Degres 30 min fouth on Land of Gibson and Richardson 126 rod to a stake there making an Angle runing North 5 degrees 30 minits West on Land of Lt Hartwell 163 rod to Where it began

furvayed by Nathan Heywood and approved of by the Committee viz Jofiah Willard Edward Hartwell Jonathan Willard and Nathan Heywood. Recorded may the 28th 1731.

THE Edward Hartwell Clerk.

Lunenburg December the 30th 1730.

Laid out by the Committee appointed 34 Division acres of 4th Division Land to David pearce Claimer in the fouth east part of faid township arising from house Lott No. 88: beginning at a Certain stake Which is the fouth East Corner and runing West partly on Capt Goulds Land and partly on Common Land 82 rod to a stake there making an angle and runing north 7 degree West on Gibsons Land 62 rod there making an

Angle and runing Eaft on third Division Land Laid out to the same right 100 rod there making an Angle and runing south 20 Degres West on Land of Nathaniel page 62 to Where it began, survayed by Nathan Heywood and approved of by the Committee viz. Edward Hartwell Jonathan Willard and Josiah Willard

Recorded May the 28th 1731.

The Edward Hartwell Clerk

\*The other Lands of David pearce are Recorded in the fecond part of this Book at page 31

[58<sup>2</sup>] Lunenburg December the 30<sup>th</sup> 1730: . . .

4th Division Laid out to David Pearce Claimer by the Committee appointed 13 acres and a half of fourth Division Land in the foutheasterly part of faid township ariseing from house Lott Number. 88: . . .

Begining at a pillar of ftones in Bormans Line it being the moft Wefterly Corner and runing Eaft 12 degrees North on faid Bormans Line 55 rod to a pillar of ftones there making an Angle and runing north 16 Degrees Eaft on fd Bormans Land 12 rod there making an Angle and runing Eaft 20 deg fouth on CattaCoonamog brook 20: rod there making an Angle and fonth 20 Degres Eaft on meadow Land Laid to L<sup>t</sup> Hartwell 28 rod there making an Angle and runing Weft 25 Degres on Land belonging to Nathaniel page 50 rod there making an Angle and runing Weft 43, degree North on third Divifion Land Laid to the fame right No S8: 50: rod to Where it began, furvayed by Nathan Heywood and approved of by the Committee viz Edward Hartwell Jofiah Willard and Jonathan Willard.

Recorded May the 28th anno Domini, 1731.

†\* Edward Hartwell Clerk

Lunenburg December the 15<sup>th</sup> 1729.

2d Division furvayed for David Parce a second Division number 86 the Contents being 54 acres and a quarter. Begining at a pillar of Stones Erected for the north East Corner and runing south 30

<sup>\*</sup>In the original this was written in the margin.

deg Eaft 96 rod on Ephraim Pearces fecond Division there making an Angle and Runing West 5 deg fouth 132 rod Chiefly on L<sup>t</sup> Hartwells Land making an Angle and runing north 25 deg 30 min West 49, rod on Joshua Goodridges Land there Making an Angle and Runing East 25 deg 30 min North 118 rod to Where it Began partly on Harris and partly Gibson surveyed by Nathan Heywood and approved of by the Committee viz Edward Hartwell Jonathan Willard Joshua Hutchens Nathan Heywood and Joshah Willard

Recorded January the 17<sup>th</sup> Day annoque Domini 1731/2 7 Edward Hartwell Clerk

Lunenburg Septemr ye 25th 1731.

4th Division Laid out by the Committee appointed forty five ares of fourth Division Land in ve foutheasterly part of faid township to Ephraim Pearce arifeing from house Lott No. 88. Begining at a Certain ftake and heep of ftones in Lancaster Line which is Erected for the fouthwesterly Corner of faid Land and runing Eaft 23 degrees fouth on faid Line 88 rod to the Littele pond there making an Angle and runing north 21 degrees East by faid pond 13 rod to a stake there making an Angle and runing north on Land of Nathan Heywood 38 rod to a ftake there making an Angle and runing Weft on Land of Capt Gould 14 rod to a ftake there making an Angle and runing north on faid Goulds Land 58 rod to a pillar of ftones there making an Angle and runing West partly on Land of Ebenezer Richardson and partly on Common Land 72 rod there making an Angle and runing fouth 5 degrees Eaft partly on faid Richardfons 2d Division and partly on Common Land 77 rod to where it began furvayed

7 Nathan Heywood

approved of by the Committee viz Edward Hartwell Ephraim Pearce and Jonathan Willard.

Recorded December ye 22d: 1732.

7 Edward Hartwell Clerk

[59] The Heirs of Samuel Farnsworth deceased

Granted to the Heirs of Samuell Farnsworth deceafed by the Committee appointed by the Greate and General Court to a Lott and Grant out the Lands Within the township of Lunenburg to Grantees acres Within said township for a House Lott Number (66) to Gether with all the rights and Divisions of Land ariseing there from and belonging thereunto

# February the 17th 1730/1

House Then survayed the House Lott No. 66.

Lott Laid out to Samuell Farnsworth by the General Courts Committee it being the Lott which said Farnsworth Bult a House and field upon it bounds southeasterly on north easterly on Norwesterly on Land Laid out to Josiah Willard and southwesterly mostly on Benjamin Goodridges Lott a Little peice bounds on Land Left for a Highway.

It begins at a Chefnut a mark for faid Goodridges Lott and Runs and Runs fouth eafterly ten rod to a red oak then North eafterly forty two Rod to a heap of stones then Nor westerly one Hundred and fifty fix rod to a heap of Stones: then westerly forty seven Rod to a Heap of stones and then It runs south easterly to Where it first began 157 rod. survay. Jonas Houghton and approved of by the Committee viz Josiah Willard Nathan Heywood Jonathan willard and Edward Hartwell

Recorded December the 14th 1732.

t<sup>9</sup> Edward Hartwell Cler —

[59 $^2$ ] October the 2 $^d$  & 3 $^d$  1730.

3d & 4th Laid out to the Right of Samuell Farns-Division worth two Hundred and fifteen acres in Lunenburg viz one hundred and fifteen acres for the 3d Division and one hundred acres for the fourth Division of upland. (there is allowed for in faid Land five acres for a high way and thirty acres Laid out to Nathaniel Harwood. It Bounds foutherly part on Dorchefter farm part on Common Easterly partly on fd farm It Begins at heep of ftoons in the north Line of faid farm near to the northeaft Corner of It and Runs north twenty fix rod to a heep of ftoons then Wefterly two hundred and twenty five rod to a heep of ftones then norwefterly one hundred and fixty rod to a heep of ftoons then fouthwefterly ninety five rod to a heep of ftoons then foutheafterly one hundred and forty fix rod to a heep of ftoons then southerly wefterly one hundred and ninety three rod to a heep of ftoons then Eafterly fifty one rod to a heep of ftoons then foutherly Eighty rod to a heep of ftoons and thirty rod to a heep of ftoons then Eaft ten Degrees north fourty Eight rod to faid Dorchefter farm and then it runs northerly by faid farm two hundred and Eighty five rod and Eafterly two Hundred fixty and two rod to Where it began

furvay<sup>d</sup> T Jonas Houghton and approved of by the Committee viz Jofiah Willard Jonathan Willard Nathan Heywood and Edward Hartwel Recorded December y<sup>e</sup> 14<sup>th</sup> 1732

7 Edward Hartwell Clark

# [60] Benjamin Goodridge of Lunenburg

House Granted unto Benjamin Goodridge By the Lott Committee appointed by the Greate and General Court to aLott and Grant out the Lands Within town of Lunenburg to Grantee forty one Acres and seventy one rod of Land for a House Lott bareing number fixty seven to gethere Withall the Rights and Divisions of Land belonging there unto or a Riseing therefrom Within the township of Lunenburg

### Lunenburg December the 15th 1729

furvayed for Benjamin Goodridge Houle Lott Number 67 the Contents of Which is forty one acres and feventy one rod Begining at a pillar of ftones Erected for the North Corner and runing fouth 25 Degrees 30 min Eaft. 149. rod on Ephraim Pearces Houle Lott there making an Angle and runing West 25 Degrees 30 min. fouth 44 rod on Gibsons Lott there making an Angle and runing North 25 deg. 45. min West 149 rod on farusworth Lott

there making an Angle and runing Eaft 25 deg 30 min North 45, rod on Willards Land to Where it Began furvayed by Nathan Heywood and approved of by the Committee viz Edward Hartwell Nathan Heywood Jofiah Willard and Jonathan Willard

Recorded January the 17<sup>th</sup> Day annoque Domini. 1731/2

7) Edward Hartwell Cler

### Lunenburg November the 19th 1734

Laid out by the Committee appointed one hundred acres of fourth Division Land to the Heirs of Philip Goodridge Decest Scituate and Lying Westerly from Role stone hill. Beginning at a stake and heep of stones Erected for the south West Corner of said Land

#### Lunenburg February 25: 1736/7

furvaved for Benjamin Goodridge fecond 2d Division No. 91 Division No. 91 scituate and Lying neer mashapooge pond Containing Eighty five acres in the whole there being four meadow Lotts included in it, and allowance for ways to them beginning at a Certain pine tree marked for most foutherly Corner of the same and runs East Eighteen degrees north on upland and swamp and pond belonging to the faid goodridge one hundred and fixteen rod the Corner should be aboute ten rods in the pond then runs north twenty fix degrees West on Land now belonging to Jofhua Goodridge and John Divoll 97 rod to a ftak then runs West three degrees fouth on Land of faid Divoll and his own Land feventy Eight rod to a white pine flump where the faid Goodridge got a greate Deal of Good timber then runs West three Degrees North on faid Goodridge fifty Eight rod then fouth thirty one Degree Eaft on Lancafter Line one hundred and thirty rod to where it began furvaved by Nathan Heywood approved of By the Committee viz Edward Hartwell Jonathan Willard

Recorded feptember the 31st 1750.

7) Edward Hartwell proprietors Clerk

[60<sup>2</sup>] Lunenburgh April the. 27<sup>th</sup> 1730 . . . . the 300 Laid out to Benjamin Goodridge by the ares Committee appointed by the proprietors of Lunenburgh three Hundred acres of Land Granted to the faid Goodridge for the payment of the proprietors Debts also thirty two acres for an aquivelent for half a meadow Lott be Longing to the fa Goodridge, scituate and Lyeth aboute a mile Westerly from the aple tree Hill Begining at a Certain Rock by ve river and runing north thirty feven degrees East on Common Land to the Corner of Ionathan Willards Lott there making an angle and runing Weft thirty four Degrees thirty minites North on faid Willards Lott one Hundred and fifty two Rod there making An Angle and Runing North thirty four Degree thirty minits East on fd Willards Land one Hundred and Eighty two rod there Making An angle and runing West fifteen Degrees fouth on John Brewers Lott feventy nine rod there making an Angle and runing fouth fifteen degr East on fd Brewers Lott fixty Eight rod there making an Angle and runing West fifteen degr south on sd Brewers Land two Hundred forty four rod there making an Angle and Runing fouth thirty five degrees west on Common Land two hundred and one Rod there making an Angle and runing East fifteen degrees North on Common Land one Hundred and thirty rod there Making an Angle and runing by the river to where It Began furvaved by Nathan Heywood and approved of by the Committee viz Josiah Willard Edward Hartwell and Isaac farnsworth

Recorded July the  $3^{\rm d}$  day in the year of our Lord one thousand seven Hundred and thirty by me — — —

Edward Hartwell CLerk — —

Lunenburgh august the 15th 1729.

Laid out for Benjamin Goodridge by the Committee appointed Eighty Eight acres and ninety nine rod of third division Land ariseing from house Lott No fixty seven southerly from apple tree hill on the other side of the river beginning at a heap of stones and Runing East sisteen degrees North one Hundred and seventy two rod to a pillar of stones there making an Angle

and Runing North one Degree West fixty three rod there making an Angle and Runing West fifteen degrees North fixty three rod to a poplar tree thre making an Angle and Runing West twenty seven degrees south 140 rod to a pillar of stones there making an Angle and runing south twenty degrees East fixty two rod to where it began — furvayed by nathan Heywood and approved of by the Committee viz Edward Hartwell Jonathan Willard and Nathan Heywood

Recorded the Eight Day of July in the year of our Lord one thousand seven Hundred and thirty by me Edward Hartwell Clerke — — —

Lunenburg August ye 11th 1729:

3d Division Laid out for Benjamin Goodridge 12 acres and 15 rod of third Division Land be Longing to house Lott No 67 and is on the Westerly side of Massapoge pond begining at a stake set up for the Corner of his fecond Division and runing north 44 dege West 12 rod to Lancaster Line there making an Angle and Runing fouth 30 Degrees East on faid Line 114 rod to a black oak tree there making an Angle and runing north 8 dege Weft 77 rod by faid pond there there making an Angle and Runing North 29 degrees West 18 rod there making an Angle and runing Weft 6 degrees fouth 30 rod on the afore faid fecond Division Line to Where it Began furvaved By Nathan Heywood and approved of by the Committee viz Jonathan Willard Edward Hartwell and Nathan Heywood. -

Recorded December 29<sup>th</sup> annoque Domini. 1731 Edward Hartwell Cler

[61] EPHRAIM PEIRCE Jun! of

[62] SAMUEL BENNET of.

House Lott
No. 69

Granted unto Samuell Bennit by the Committee appointed by the Greate and General Court to a Lott and Grant out the Lands Within the Township of Lunenburg to Granttees thirty Eight Acres

and three Quarters of Land Within faid town for a house Lott No 69 to gether With all the Rights and Divisions of Land belonging there unto or ariseing there from. A platt of the feverail divisions of Land of Eleizer Houghton Claimer Where he now Lives the Contents of the whole is one hundred and fivety 7 acres and the Contents of Each particuler is Set Down in Each perticuler platt and the out fide Lines fet fourth by points of Compas. Begining at a Certain pillar of Stones by the gravill pitt near Capt Jofiah Willards Sawmill and runing Eaft 7 deg fouth on Land of fd Capt Josiah Willard 59 rod to a pillar of ftones there making an Angle and Runing fouth 25 deg 30 East on Land of fa Willard 58 rod to a stak Which is the Corner of the meadow Lott there making an Angle and Runing East 20 degrees north on meadow of faid Willard 60, rod, to a ftake there making an Angle and Runing fouth 17 Deg Eaft 28 rod to a pine tree there making an Angle and runing East 25 deg north three rod and a half to a heep of ftones there making an Angle and runing fouth 17 degrees Eaft 35 rod to a pine tree there making an angle and runing fouth 38 deg West on Woodmans meadow Lott 18 rod to a popler tree there making an angle and runing West 24 deg. fouth on Auftins meadow Lott 34 rod to a ftake there making an Angle and runing fouth 18 deg East on faid Austins meadow Lott 20 rod to a ftake there making an Angle and runing East 9 deg North on severail meadow Lotts a 106 rod to a heep of ftones on the other fide of Cataconamong Brook there making an Angle and runing fouth 2 Deg East 35 rod to a stake there making an Angle and runing West on Wallases Land 97 rod to a heap of stones there making an angle and runing Weft 20 Degrees fouth on faid Wallases Land four rod to a pine tree there making an Angle and runing West 18 Degs fouth on faid Wallases Land 26 rod to a stake there making an angle and runing fouth 25 Degrees Eaft on faid Wallases Land 94 rod to a stake there making an Angle and runing East 6 deg North on fil Wallases Land 8 rod and a half to a white oak tree Which is Bormans Corner there making an Angle and runing fouth 19 degrees East on sd Bormans

Line 138 rod to a pillar of ftones there making an Angle and runing West 5 Degrees fouth on Ephraim Pearces Land 30 rod to a stake

there

[62<sup>2</sup>] there making an Angle and runing North 25 degrees Weft on pearces Land 280 rod to a ftake there making an Angle and runing Eaft 25 Degrees 30 minits north on Land of faid pearce 14 rod to a ftake there making an angle and runing north 25 degrees 30 mints Weft on Land of f<sup>4</sup> pearce 143, rod to Where it began a high Way going through f<sup>4</sup> first Division

Survay<sup>d</sup> by Nathan Heywood and approved of by the Committee viz Jofiah Willard Jonathan Willard Edward Hartwell and Nathan Heywood Recorded May the 7<sup>th</sup> annoque Domini. 1731

7 Edward Hartwell Clerk

### Lunenburg april ye 10th 1729

do not to Eleazer Houghton Claimer by the Committee appointed 89 acres and 51: rod for a third Division ariseing from house Lott No. 69 Begining at a pillar of stones and runing West ten Degrees south 80. rod to a pillar of stones there making an angle and runing north 10 Degrees West 160 rod to a heape of stones there making an angle and runing East 10 Degrees north 83 rod to a pillar of stones there making an Angle and runing south 39 Degrees East to a pillar of stones. 51. rod there making an Angle and runing south 113 rod to Where it Began Laid down by me me Nathan Heywood survayer and approved of By the Committee Edward Hartwell Hilkiah Boynton and nathan Heywood

Recorded march ye 7th 1733./4

7 me Edward Hartwell Clerk

### Lunenburg November the 19th 1734

4th Division Laid out by the Committee appointed feventy acres of fourth division Land to Eleazer Houghton Claimer ariseing from house Lott No. 69. seituate Lying Westerly from Role stone hill. Begining at a

Certain hemLock tree marked by ye River fide which is Nathaniel Harris Esqr and John Whitneys Corner and runing East 15 degrees fouth on faid Harris and Whitney 134 rod to a pine tree then runing fouth 15 degrees West on faid Harris and Whitneys 98 rod to a stake then runing East 15 degrees fouth on John Brewer 59 rod to a stake then runing north 8 degrees East on Land now Laid out to the Heirs of philip Goodridge Deecest 178 rod then Runing West 10 degrees south on Common Land 184 rod to Where it began

P Nathan Heywood furyr

and approved of by the Committee viz Josiah Willard Edward Hartwell and Jonathan Willard

Recorded January the 31ft 1734/5

P Edward Hartwell Clerk

# [63] PHILIP GOODRIDGE

House Lott Granted unto Philip Goodridge by the No. 70 Committee appointed by the Greate and General Court to a Lott and Grant out the Lands Within the town of Lunenburg to Grantees .50. acres and .148. rod of Land Within faid town for a House Lott No. 70. and meadow Lott to Gether Withall the rights and Divisions of Land belonging there unto or ariseing there from

### Lunenburg March the 26th 1730. . . .

furvayed for Jofhua Goodridge Claimer House Lott and meadow House Lott Number 70 the Contents of Which Lott is all is .50, acres and one Hundred and forty in one Intire Eight rod. Begining at a stake in the Meadneice ow Which is the fouthwesterly Corner and which Runing Eaft 26 degrees North on Pearces is: a. 50 and R. 148 Land 48 rod to a Chesnut tree there making an Angle and Runing North 27 Degrees West on Farnsworth Lott .168. rod to a ftake there making an Angle and Runing West 26. fouth on the Lott that Benjamin Goodridge now Pofsesses 48 rod to a stake there Making an Angle and Runing fouth 27 Degrees Eaft 168, rod to Where it Began, furvayed by Nathan Heywood and approved of By the Committee viz Edward Hartwell Jonathan Willard Nathan Heywood and Johah Willard — — Recorded the 11<sup>th</sup> Day of October annoque Domini. 1731

P Edward Hartwell Cler

Lunenburg March the 26, 1730

Survayed for Jofhua Goodridge Claimer a 2d Division fecond Division No. 85 the Contents of Which No. 85 is fourty acres. Begining at the foutherly part of Mafhapage pond being the Westerly Corner of said second Divifon and Runing fouth .5. Degrees Eaft on Lt Hartwells Land 27 rod to a chesnut tree there making an Angle and runing Eaft .5. Degree north on faid Hartwells Land 94 rod to a ftake there making an Angle and runing north 27 degrees West partly on pearces Land and partly on faid goodridges first Division 159 rod to the pond there making an Angle and runing by the pond to Where it Began Survayed By Nathan Heywood and approved of by the Committee viz Edward Hartwell Jonathan Willard Nathan Heywood and Josiah Willard

Recorded October y<sup>e</sup> 11<sup>th</sup> annoque Domini. 1731.

Laid out to Joshua Goodridge an Equevilent for the town way Laid through his first and second Division Land Laid out in the southeasterly part of said Township the pice Containing thirty acres of pine Land Laid out by the Committee appointed viz Edward Hartwell and Jonathan Willard and Nathan Heywood survayer, and it Begins at a Certain pine tree on the southerly side of Cataconamoug meadows below the ridge hill and runs West on Common Land 25 rod yn runs south 3. degrees East on Land of Nathaniel page 95 rod yn West 26 rod on said pages Land then south on Capt Goulds Land 60 rod then north 42 Degrees East on Common Land 91 rod then north .8. degrees East on Land of Ephraim Pearce 20. rod then North .15. degrees West on said pearces Land .68. rod to where it Began

Recorded march 25th 1735.

P Edward Hartwell proprietors Cler

[63<sup>2</sup>] Lunenburg april ye 10<sup>th</sup> 1729

Laid out for Heirs of Philip Goodridge 3d Divition Deceft. by the Committee appointed one hundred and Twenty acres and a hundred and twenty feven rod of third Division Land five acres belonging to the House Lott. Begining at a pillar of stones Erected for Jewells North weft Corner and runing fouth 28 Degrees Eaft thirty four rod to a pillar of ftones there making an Angle and runing West twenty five degrees fouth one hundred rod to a pillar of ftones There making an Angle and runing north one hundred and thirteen rod to a pillar of ftones there making an Angle and Runing North thirty nine Degrees Weft Sixty rod to a pillar of ftones there making an Angle and Runing Eaft twenty Eight Degrees North to a pillar of ftones fixty two rod there making an Angle and Runing fouth forty nine degrees Eaft one hundred and forty three rod to a pillar of ftones there making an Angle and Runing West twenty Eight Degrees South fixty five rod to where it began Laid Down by Nathan Heywood fury and approved of By the Committee viz Edward Hartwell Jofiah Willard and Hilkiah Boynton

Recorded January the 14<sup>th</sup> annoque Domini. 1734/5 T<sup>1</sup> Edward Hartwell proprietors Clerk

# Lunenburg November ye 19th 1734

Laid out by the Committee appointed one hundred acres of fourth division Land to the Heirs of Philip Goodridge Deceast. scituat & Lying Westerly from Role stone hill Begining at stake and heep of stones Erected for the southwest Corner of said Land and Runing East 15 degrees south on Land of John Brewer 65 rod to a stake in a swamp then Runing East 13 degrees 30 minuts North on Land of Colle Fitch 53 rod to a stake then Runing North 11 degrees West on Common Land 193 rod then West 10 degrees south on Common Land 53 rod then south 8 degrees West on Land Now Laid out to Eleazer Houghton 178, rod to Where it Began P Nathan Heywood surveyer

•			

Lico Colle and Lartwell of Sumonburgh DI Counts and and and the Energy Hartwell of Sumonburgh DI Hard and count and the Energy Hartwell of Sumon Crame and the Land in them to the part of the sum of interesting the Grantles of the first and the Right and the part of the country of the countr Lico! Edu ard Hartwell of Sunonburgh De in the second historial historial historial hill top (China and the second level to act of any from the second level to act of any from the second level to act of the second to the sec p Folward Hartwood Cork

and approved of by the Committee viz

Josiah Willard Edward Hartwell & Jonathan Willard

Recorded January ye 31ft 1734/5

7) Edward Hartwell Clerk

Laid out By the Committee appointed fixty acres of Land to the Heirs of philip goodridge Deceaft to make up what is wanting in faid Goodridges feeond Division Cituat and Lying in the fouth part of Lunenburg. Begining at a stake set up for foutheasterly Angle of said Goodridges third Division and runing west 25 Degrees south on said third Division 100 pole to a stake then runing south 28 Degrees East Chiffy on Thomas Richardsons Land 102 pole to a stake then runs East 28 Degrees north on Common Land 100 pole to a stake then runs 28 Degrees West on land of Josiah White 94 pole to where it Began, survayed by Nathan Heywood and approved of By the Committee viz Edward Hartwell Jonathan Willard and Josiah Willard

Recorded march the 16th 1735/6

7 Edward Hartwell pror Clerk

# [64] Liev T. Edward Hartwell of Lunenburgh

Granted and Laid out to Edward Hart-House Lott No. 87 well by the Committee appointed by the greate and General Court to a Lot and Grant out the Lands Within the Town of Lunenburgh to Granttees fixty acres of Land In faid town for a House Lot Number Eighty feven, with all the Rights and Divifions belonging thereunto, and there being Laid out adjoyning to faid house Lot two fixty acre Lots being second Divisions the one being number Ninety three and is Coupled to the House Lot above faid. the other is Number Eighty Nine and is Coupled to House Lot Nomber seventy three and alfo two meadow Lots five acres Each within the Land above faid. and the three fixty acres Lots to gether with the two meadow Lots Lveth in one Intire piece scituate near to the foutheafterly fide of Lunenburgh and is Containing one Hundred and ninety acres and It Begins at a Chefnut tree marked for the norwest Corner there making An Angle and Runing south five degrees East one Hundred and fixty five rod to a Chesnut tree there making an Angle and Runing East five degrees North one Hundred and ninety rod to a pillar of stones there making an Angle and Runing North five degrees West one Hundred And fixty five rod to a pillar of stones there making an Angle and Runing West five degrees fouth one Hundred and ninety rods to where It began, and it Bounds North on the Land of Ephraim Pearce and Philip Goodridge West on the Common Land south on the Land of Nathan Heywood John Heywood and Benjamin Cory East on the Land of David Pearce P Samuell Jones strayer

Recorded January the third day in the year of our Lord one thousand seven Hundred and twenty Eight nine by order of the Committee viz Josiah Willard Edward Hartwell Jonathan Willard Joshua Hutchins Hilkiah Boynton and Nathan Heywood

. . . Edward Hartwell Clerk —

Granted to Edward Hartwell by the Com-House Lot no mittee appointed by the greate and General 73 Court to alot and Grant out the Lands within the town of Lunenburgh to granttees forty five acres of Land within faid town for a house Lot to gether with all Rights and Division be Longing there unto and the faid House Lot Bounds Northerly on Dorchester farm Westerly on Common Land southerly on the Land of Nathaiel woods and the faid House Lot is bareing Number feventy three and Begins at a pillar of ftones made for a Corner from thence runs weft thirty fix degree fouth one hunder and fixty rod to a pillar of ftones made for a corner from thence runs forty five rod to Chefnut tree made for a Corner from thence runs one hundred and fixty rod to a pillar of ftones made for the foutheast Corner then runs forty five rod to where it began furvayed by famuell Iones

Recorded by order of the Committee appointed to make a Book of Records for the Town of Lunenburg viz

Jofiah Willard Edward Hartwell Benoni Boynton Hilkiah Boynton Jonathan Willard Jofhua Hutchings and Nathan Heywood Recorded the 4th Day of January A. D. 1728/9 P Edward proprietors Clerk

#### Lunenburgh february the 10th 1729/30

Meadow Laid out to Edward Hartwell by the Committee appointed by the Proprietors of the town of Lunenburgh for that purpors five acres of meadow and fwompey Land feituate within the town above faid and adjovning on or neer the Eafterly Line of Mr Bormans fairm for the average in part the way being Laid through faid Hartwells Land and is accepted and allowed by faid town and It Begins at a pine tree and Runs West Eleven deg fouth nineteen rod there making an Angle and Runing fouth fixteen degr West twenty five rod there making an Angle and Runing Eaft ten degr thirty min north fifty five rod there making an Angle and Runing West thirty three degr north thirty four rod to where It Began — furvaved By Nathan Heywood and approved of by the Committee viz Jofiah Willard Edward Hartwell and Jonathan Willard. Recorded march the twenty feventh day in the year of our Lord one thousand seven hundred and thirty

7 Edward Hartwell Clerk

[64²] Laid out to Edward Hartwell By the Committee appointed by the proprietors of Lunenburgh for that purpurs thirty feven acres and a half of third Division Land Within said town the Right ariseing from house Lott Number Eighty seven and It Bounds East on the Land where said Hartwell now Lives on, north on Massapog Pond West on Lancaster new Grant and south on Land Laid out to Nathan Heywood it Extends the south Line of said Hartwells Land where he now Lives to sd Lancaster new Grant twenty rod and from thence it Runs Northward to said massapog Pond by said Hartwells Land and Land of Goodridges and said new grant surveyed By Jonas Houghton and approd of

by the Committee viz Jofiah Willard Jonathan Willard and Nathan Heywood

Recorded march the twenty fixth Day in the year of our Lord one thousand seven Hundred and thirty

7 Edward Hartwell Proprietors - Clerk . . .

#### Lunenburgh march the 5th 1729

Laid out to Edward Hartwell fourty feven 3d Divition acres of third Division Land ariseing from house Lott number. 87, by the Committee appointed for that porpos and it is Bounded all round By Common Land begining at a pillar of ftones & Runing fouth thirty five degr Eaft one Hundred and fixty rod to a pillar of ftones there making an Angle and Runing East thirty five degr North fourty feven rod to a pillar of ftones there Making an Angle and Runing North thirty five Degr Weft one Hundred and fixty rod to a pillar of ftones there making an Angle and Runing West thirty degr fouth fourty feven rod to where It began, the faid 47 acres is feituate within ve town of Lunenburgh near to the South Weft End of the pearl hill taking in a fwompe a Crofing the north Branch of Lancafter north River furvaved By Nathan Heywood and approved on by the Committee viz Ionathan Willard Iofiah Willard and Edward Hartwell —

Recorded March the twenty fixth Day in the year of our Lord one thousand seven Hundred and thirty

pr Edward Hartwell Clerk — — —

# Lunenburgh June the 7th 1729

Laid out to Edward Hartwell by the Committee appointed ten acres of third Division Land It Being Cheifly meadow belonging to house Lott Number Eighty seven begining at a stake and Runing south one Degr East sifty one rod there making making an Angle and runing North thirty six degr thirty min. East sourty two rod there making an Angle and Runing north twenty six rod there making an Angle and runing north twenty degr West twelve rod there making an angle & runing West Eight degr north thirty two rod there making an Angle

and runing fouth feventeen dgr Eaft twenty fix rod to where It Began and the faid ten acres of meadow Bounds Wefterly on meadow Lott number three fontherly on Common Land Eaft on the Cataconamoug Brook and northerly on Common Land and fd ten acres Lyeth above Cataconamoug pond furvayed by Nathan Haywood and approved on by the Committee viz Nathan Heywood Jonathan Willard and Jofhua hutchens Recorded march the twenty fixth Day in the year of our Lord one thousand feven Hundred and thirty

7 Edward Hartwell Clerk

# Lunenburgh June the 25th 1729

3d divition Laid out to Edward Hartwell by the Committee appointed twenty fix acres and Eighty four rod of third Division Land to the right Number Eighty feven begining at a pillar of stones and runing North twenty fix degr West fifty five rod and a half to a pillar of ftones there making an Angle and Runing West thirty five degr fouth feventy Eight rod to a pillar of ftones there making an Angle and Runing fouth twenty fix degr East fifty five rod and a halfe to a pillar of ftones there making an angle and runing East thirty five degr North feventy Eight rod to where it Began - furvaved by Nathan Heywood and approved on by the Committee viz Josiah Willard Nathan Heywood and Edwd Hartwell. Recorded March the twenty fixth Day in the year of our Lord one thousand seven Hundred and thirty pr Edward Hartwell Clerk — —

The other Lands of the above faid hartwell are Recorded at page 17 in the fecond part of this Book.

the above faid half acre and 4 rod belongs to 3<sup>d</sup> Divifion arifing from house Lott No. 73 and part of that right

# [65] Elnathan Jones of

Granted unto Elnathan Jones by the Committee appointed by the Greate and General Court to a Lott and Grant out the Lands Within the town of Lunenburg to Grantees a house Lott Within said town Number 74, to

gether With all the Rights and Divisions of Land and meadow that belongs thereto or shall arise there from within the township of Lunenburg a fore said

Recorded feptember the 2d 1732.

P Edward Hartwell Clerk

House Lott
No. 74
House Lott Number 74 Contains fifty three acres and ¼ begins at a poplar tree marked for the most southerly Corner of said Lott and runs West 31 degrees 30 minits north on land of John White sixty rod to a heap of stones then runs north 37 degrees East one hundred and sifty rod to a heap of stones then Runs East 31 degrees 30 minuts south on the town line sifty sive rod to a heap of stones then runs fouth 35 degrees West on fandersons Lott one hundred and sifty rod to Where it began by nathan Heywood survayer

approved of by the Committee viz Edward Hartwell Jofiah Willard Jonathan Willard & Nathan Haywood

Recorded December the 20th 1739.

7 Edward Hartwell Clerk

2d Division Survayed for Jonathan Wheeler Claimer No 14 fecond Division Number fourteen the Contents fifty Eight acres and ¼ begining at a White oak tree marked for the northerly Corner of faid Lott from thence runs fouth thirty degrees West on Cap! Woodmans Lott seventy six rod to a hemlock tree then runs East nine rod and an half on Land of John White then runs fouth on faid White one hundred and twenty rod then runs East thirty Degrees North seventy two rod then runs North on faid White one hundred and thirty rod to a heap of stones then runs West thirty one Degrees and an half north on faid second Division Land forty rod to where it began by Nathan Heywood

approved of by the Committee viz Edward Hartwell Jofiah Willard Jonathan Willard and Nathan Heywood Recorded December the 20th 1739.

P Edward Hartwell Clark

Lott Number fix in uper mulpus Contains five acres and a quarter Begining at a maple tree marked for the most northerly Corner of faid Lott from thence runs fouth twenty two degrees East on upland twenty fix rod then runs fouth twenty nine Degrees West on upland forty rod to the Brook then bound upon the Brook to where it began. by Nathan Heywood and approved of by the Committee viz Edward Hartwell Josiah Willard Jonathan Willard Nathan Heywood

Recorded December the 22d: 1739

7 Edward Hartwell Clerk

Laid out by the Committee appointed one 4th Division hundred acres of Land in Lunenburg Lying neer the fouth West Corner of faid Township for Jonathan Wheeler Claimer it being for a fourth Division arising from House Lott Number seventy four Begining at a Certain white pine tree marked for the North west Corner of faid Land and Runs East twelve Degrees fouth on Common Land one hundred and thirty fix rod to a ftake then runs fouth fifteen degrees West on Land of the Reve Mr. Benjamin Prefeott one hundred and Eight rod to a stake then Runs fouth twelve Degrees West on Common Land to a ftake then runs Weft twelve Degrees North on Land Laid out at the same time to Jonathan Poole Esqr one hundred and thirty one rod then Runs North twelve Degrees East on the General Courts Committees farm one Hundred and twenty rod to where it began

7 Nathan Heywood furvayer and approved of by the Committee viz Edward Hartwell Ephraim Pearce Jonathan Willard and Jofiah Willard.

Recorded December ye 22d 1739.

7 Edward Hartwell Clerk

the fourth Division above Recorded to Jonathan Wheeler proves to be Laid out in Land that was Laid out before to the Reverend M. Benjamin Prescoutt therefore the Committee have Laid out the said sourth Division in another place and have ordered the Records of the above faid fourth Division to be null and void.

# [66] John Wood. of

Granted unto John Wood by the Committee appointed by the Great and General Court to alott and Grant out the Lands Within the township of Lunenburg to Granttees forty five acres of Land Within said township for a house Lott bearing Number seventy five to Gether with all the rights & Divisions both of up Land and meadow that be Longs thereto or shall arise there from within the township of Lunenburg afore said

# Lunenburg March the 1st 1728/9

House Lott Laid out to Mr John Wood by the Com-No. 75 mittee appointed by the proprietors of the town of Lunenburg for that purpose forty five acres of Land Within faid town for a house Lott in the Lew of that Lott which was taken by Lancaster new additinal Grant the faid Lott bearing Number feventy five and it bounds fouth on Woborn farm East on the Land of Jofiah Willard Esqr of Boston north on Northfield road West on Common Land and partly on Dorchester farm and it begins at a ftake and heap of ftones made for the northwest Corner and from thence runs south one hundred and twenty rod to Dorchester farm from thence runing to the Corner of faid Dorchefter farm and from thence runing to Woborn farm and then runing Eaft thirty fix rod to a pillar of ftones from thence runing north one hundred and fixty rod to a pillar of ftones from thence runing Weft to where it Began. furvayed by famuell Jones and approved of By the Committee viz Josiah Willard Edward Hartwell and Jonathan Willard. Recorded august the 30th 1729.

#### P Edward Hartwell Clerk

# [67] EDWARD EMERSON Esq<sup>r</sup> of

House Lott 78 Granted unto Edward Emerson by the Committee appointed by the Greate and Generall Court to a Lott and Grant out the Lands Within the Township of Lunenburg to Granttee fourty five acres for a house Lott Nº 78 With all the rights and Divisions of Land belonging thereunto

#### february the 25th 1728/9.

By order of the Committee for the Laying out of an aquivelent for the Loft Lotts. (that was Laid out in Lancafter additional Grant of Land) Haveing Laid out fourty five acres for the Lott Nº 78 Which Lies north Eafterly from apple tree hill nere against the fouth end of one of the perl hills and it is bounded round by undevided Land It begins at a hemLock tree ftanding by a brook: then fouth Eighty rod to a red oke tree then Weft ninety rod to a heep of ftones and then north to Where it first began

furvayed by Jonas Houghton and approved of by the Committee viz Jofiah Willard Edward Hartwell Jonathan Willard and nathan Heywood. Recorded December the twenty ninth Day in the year of our Lord one thoufand feven Hundred and thirty

7 Edwd Hartwell Clerk

#### Lunenburg June the 12th 1730:

2d Division 21 Survayed for Edward Emerson second Division No 21 the Contents of Which is fourty seven acres and a half. Begining at a stak and heap of stones Which is the south Corner and Runing North thirty one Deg East on Lott No: 20: 147 rod there making an Angle and Runing West thirty one Deg thirty minits North on the North town Line sifty five rod there making an Angle and Runing South twenty Eight Deg West on John Whitneys Lott 147 rod there making an Angle and Runing East thirty one deg thirty Minits South sourty Seven rod to Where it began

furvayed by Nathan Heywood and approved of by the Committee viz Jofiah Willard Edward Hartwell Jonathan Willard and Nathan Heywood.

Recorded December the 29th Day in the year of our Lord one thousand seven Hundred and thirty

7' Edward Hartwell Clerk

[67<sup>2</sup>] Lunenburgh December the 9<sup>th</sup> 1730 - - -

3 & 4 Laid out by the Committee appointed two Division Hundred and fifteen acres of third and fourth Division Land to Edward Emerson, arising from House Lott Number Seventy Eight, in the West part of the township — —

Begining at Certain Red oak tree marked for Collo Browns Southeast Corner and Runing south sour Degres West on John Brewers Land one Hundred and twenty two Rod to a pillar of Stones there making an Angle and Runing West twelve Degres North on the Land of Robert Comin two Hundred and ninety rod to the West Line of said township there making an Angle and Runing North twelve Deg East on said Line one hundred and twenty rod there Making an Angle and Runing East twelve Deg south on Collo Browns Land two Hundred and seventy seven Rod to Where It Began. Survayed By Nathan Heywood and approved of by the Committee viz Edward Hartwell Josiah Willard Jonathan Willard and Ephraim Pearce

Recorded December the twelfe day in the year of our Lord one thousand seven hundred and thirty

P Edward Hartwell Clerk

# may the 24th 1744.

then Laid out to the Heirs of Edward Emmerfon Deceaft thirty fix acres of Land in Lunenburg allowance for a two rod road to go through the fame which Land is to make up what is wanting in the fecond Division No: 21: belonging to the Heirs of faid Emmerson it begins at a small white oak tree marked for the fouth Corner of Land belonging to the Heirs of John White Late of Lunenburg Deceased and it runs West ten Degrees fouth 31: rod on said Whites Land to a white burch thence Extending said Line to the river thence runing down the river and bounding on the river till it Comes to a White oak tree marked then it runs East ten Degrees north on Common Land 13 rod to a pine tree marked then it runs North ten Degrees West 72, rod on Common Land and 66: rod on Land of Ephraim pearee to where it began

furvayed by Nathan Heywood and allowed by the Committee viz Jonathan Willard Nathan Heywood and Edward Hartwell

Recorded may the 28th 1744.

7 Edward Hartwell proprietors Clark

[68] John Whitney of

House Lott number 76 the greate and General Court unto John Whitney fourty five ares of Land for a House Lott to gether With all the rights and Divisions of Land beLonging thereunto Within the Township of Lunenburgh

Lunenburgh April the 9th 1729 — —

Laid out for John Whitney by the Committee apointed two Lotts fourty four acres and a hundred and one rod for a House Lott number seventy six and Eighty acres and sifty one rod for a third Division the first Lott being at a pillar of stones and runing north twenty sive degr East sourty six rod to a pillar of stones there making an Angle and runing East twenty sive degrees south one hundred and seventy sive rod to a pillar of stones there making an Angle and runing upon Dorchester Line sixty rod there making an angle and runing West twenty sive degrees north to where It began

the third Division Lott begins at the same 3d Division place where the other Lott ends and runs West twenty five degres North one hundred and twenty two rods there making an angle and runing East thirty five degr north fifty four rod there making an Angle and runing north thirty five degrees West seventy two rod there making an Angle and runing Eeaf twenty five degres North Eighty four rods there making an angle and Runing fouth twenty degre East one hundred and fourty four rod to a pillar of ftones there making an Angle and Runing fouth twenty five deg West forty fix rod to Where it began aproved of by the Committee and furvaved by Nathan Heywood. viz Edward Hartwell Nathan Heywood and Jofiah Willard and Jonathan Willard Recorded December the 15th anno. Domini. 1730:

7 Edward Hartwell Clerk

# Lunenburg June the 12th 1730:

No Survayd for John Whitney fecond Divifion 2<sup>rd</sup> Divifion 2<sup>2d</sup> No 22 the Contents of Which is fifty acres of Land. — Begining at a ftak and a heap of ftones Which is the fouth Corner and runing North twenty Eight Degs Eaft on Emerfons Lott one Hundred and fourty feven rod there making an Angle and Runing Weft thirty one degr thirty minits North on the North Town Line fifty five rod there Making an angle and Runing South twenty Eight degrs Weft one Hundred and fourty feven Rod there Making an Angle and Runing Eaft thirty one Deg thirty minit fouth fifty five rod to Where it Began. furvayed by Nathan Heywood and approved of by the Committee viz Jofiah Willard Edward Hartwell Joshua Hutchens and Nathan Heywood

Recorded December the fifteenth Day in the year of our Lord one thousand seven hundred and thirty

\* Edward Hartwell Clerk

# [68<sup>2</sup>] Lunenburgh November the 7<sup>th</sup> 1730

Laid out by the Committee appointed 3. 4th Divisions three Hundred Acres of Land to Nathaniel Harris and to John Whitney in the fouthwest part of faid Township, two Hundred and fourty acres for three fourth Divisions two for faid Harris ariseing from House Lotts Number thirty one and feventy one and one for faid Whitnev arifeing from his own house Lott No 76 and fixty acres of faid Land is to make up What is found wanting in there former Divisions. Begining at a Certain hemlock tree marked for the most Northerly Corner Standing by the River fide, and Runing East fifteen degrees South on Common Land one hundred and thirty four rod to a pine tree there making an Angle and Runing fouth fifteen deg West on Common Land ninety Eighty rod to a pillar of ftones and a ftake there making an Angle and Runing West fifteen Deg north on John Brewers Land one Hundred and twelve rod there making an Angle and Runing fouth fifteen degr West on faid Brewers Land one Hundred and Eighty three rod there making an Angle and Runing West fifteen degrees North partly on the Land

Laid out to ye Reverend Mr Prefect and partly on Common Land two Hundred and five rod to a hemLock tree by the River, thence runing by and bounding on the river three Hundred and thirty fix rod upon a ftraight Line to Where It Began furvayed by Nathan Heywood and approved of by the Committe Edward Hartwell Jonathan Willard James Jewell and Jofiah Willard . . . . . . . .

Recorded December the fifteen Day in the year of our Lord one one thousand seven Hundred and thirty

F Edwd Hartwell Clerk

[69] JONATHAN WILLARD OF

House lot So 89 Committee appointed by the Greate and General Court to alott and Grant out the Lands Contained Within the township of Lunenburg to Granttees House Lott Number Eighty nine and also House Lott Number Seventy nine to Gether withall the Rights and Divisions of upland and meadow that belongs to both the faid Lotts or shall arise therefrom Within the township of Lunenburg a bove faid

#### Lunenburg August the 29th 1729.

furvayed for Jonathan Willard the Land 2d Divisions No 7 & 8 on which his house Standeth and the Land there a bouts being Laid out for two 2d Divisions the one being number feven and the other being Number Eight which was Laid out for forty five acres and also house Lott Number Eighty nine. the Contents is 183 acrs & a half Begining at a pillar of ftones and runing north 13 degrees West .220. rod on Woborn Line to apillar of ftones there making an Angle and Runing Eaft 4 degrees north 130 rod to a pillar of ftones there making an Angle and runing fouth 23 degrees 30 minits East 100 rod to a White oak tree there making an Angle and Runing Eaft 7 degrees 30 minits fouth 67 rod to a pillar of ftones there making an Angle and runing fouth 8 degrees 40 minits West 34 rod to a pillar of ftones there making an Angle and runing Weft 26 Degrees fouth two hundred rod to Where it Began

furvayed by Nathan Haywood and approved of By the Committee viz Edward Hartwell Jonathan Willard Nathan Heywood and

Recorded January the 17th 1732/3

7 Edward Hartwell Clerk

Lunenburg January the 7th 1729/30.

acres of third Division Land to Ensign Jonathan Willard belonging to the Rights No 79 & 89\} five acres belongs to another right begining at a spruce tree near Groton Line and Runing West 30 Deg North 90 rod there making an Angle and runing south 30 Degrees West 80 rod there making an Angle and Runing East 30 Deg south 90 rod to apine tree there making an Angle and Runing north 30 Deg East Eighty rod to where it began survayed by Nathan Heywood and approved of by the Committee. viz Josiah Willard Edward Hartwell Nathan Heywood and Jonathan Willard.

Recorded December ye 15th 1732

7 Edward Hartwell Clerk

the other Land of the faid Willard are Recorded at page 43 in the feeond part of the Book

[69<sup>2</sup>] Lunenburg october the 27<sup>th</sup> 1729.

two hundred acres of third Division Land ariseing from house Lotts No 79 and 89. beginning at a pillar of stones by a black oak tree and runing south 34 Degrees 30 minits west 200 rod to a white oake tree there making an Angle and runing west 34 Degrees 30 minits north 160 rod to a pillar of stones there making an Angle and runing north 34 Degrees 30 minits East 200 rod to a red oak tree and a pillar of stones there making an Angle and runing East 34 Degrees 30 minits fouth 160 rod to Where it began surveyed by nathan Heywood and approved of by the Committee viz Josiah Willard Edward Hartwell Nathan Heywood and Jonathan willard

Recorded December ye 9th 1732

7 Edward Hartwell Clerk

#### Lunenburg April the ye 27, 1731.

Laid out by the Committee appointed 100 4th Division acres of Land in the Westerly part of faid township to Enfign Jonathan Willard for a fourth Divifion arifeing from house Lott No 79 begining at a Certain maple tree marked and mentioned in in the plan and runing East 17 Degrees fouth on Common Land 118 rod to hills fouth west Corner there making an Angle and runing north 5 Degrees East on faid hills Lott 101 rod to a pillar of ftones there making an Angle and Runing weft 12 Degrees North on land of David wait 179 rod to a pillar of ftones there making an Angle and Runing fouth 12 Degrees West Chiefly on Land of Samuell Brown Esqr 87 rod to a pillar of ftones there making an Angle and runing East 15 Degrees north on land of Elifha smith 68 rod to a fmale horn wood tree there making an Angle and runing fouth 15 Degrees East on Land of faid fmith 22 rod to Where it began furvayed by Nathan Heywood and approved of by the Committee viz Jofiah Willard Edward Hartwell and Jonathan Willard.

Recorded December the 9th 1732.

7 Edward Hartwell Clerk

# Lunenburg october ye 21st 1732.

Laid out by the Committee appointed 15 acres of Land in the eafterly part of faid township to L<sup>t</sup> Jonathan Willard (which) with five acre as Laid out to the faid willard fom time before, is in stead of half a meadow Lott which he the faid Willard purchased of John Heywood, it begins at a Certain Stake set up in the Line of the Land Laid out to Jacob Gould and Runs south 30 Degrees West partly on said Land and partly on Common Land 80 rod to apine tree on a ridge hill thence runs north 43 degrees partly on Common Land and partly on Wallases meadow Lott 48 rod upon a straight Line to apine tree which is said Wallases Corner thence runing north 28 Degre West on Common Land 5 rod to apine tree thence Runing East 42 Degres north 66 rod on Common Land to a little stake thence runs East 30 Degrees

fouth on Common Land 30 rod to Where it began  $\mathfrak{P}$  Nathan Heywood furvayer

and approved of by the Committee Jofiah Willard Edward Hartwell and Jonathan Willard.

Recorded December, 11th 1732.

₹ Edward Hartwell Clerk

#### [70] EBENR WHEELOR & JONAN BALL of.

No. Granted unto Ebenezer Wheeler and Jona-Houf Lott 81 than Ball by the Committee appointed by the greate and General Court to a Lott and Grant out the Lands Within the town of Lunenburg to Granttees fifty three acres within faid town for a house Lott Number Eighty one togather With all the Rights and Divisions of Land that shall arise therefrom or Belongs thereto

#### Lunenburg December the 6th 1731.

Begining at a Certain stake and heape of stones Erected for the most foutherly Corner and runing East .30. Degrees north on Benoni Boyntons Land. 190, rod to apine tree there making an angle and Runing north ten Degrees West on Lott No. 87. 21. rod and a halfe to stake and heap of stones there making an Angle and Runing Eaft 30 Degrees north on faid Lott number 87. 74. rod to a pillar of ftones there Making an Angle and Runing Weft 31 Degree 30 minits North on the Range Line 165. rod to a stake and pillar of stones there making an Angle and runing fouth 130 rod on Number 83. in 2d Division to a stake there making an Angle and Runing West 30 Degrees fouth on faid 2d Division 72 rod to a stake and heape of Stones there making an Angle and Runing fouth on Land Left for a highway .40, rod to a pillar of ftones there making an Angle and runing West: 9 Degrees

approved of by the Committee viz Edward Hartwell Nathan Heywood Jofiah Willard and Jonathan Willard Recorded December the 15<sup>th</sup> annoque Domini. 1731 7' Edward Hartwell Cler.

#### Lunenburg August ye 19th 1732

3d Division Laid out by the Committee appointed 85 acres of 3d Division Land south easterly from the apple tree hill to Ebenezer Wheeler and Jonathan Ball ariseing from House Lott No. 81. Beginning at a pillar of ftones Erected for the most foutherly Corner and runing East 10 Degrees north on Common Land 30 rod to a White oak tree there there making an angle and runing north 10 Degrees West 96 rod on Land of Ephraim pearce to apine tree there making an Angle and runing Eaft 10 Deg north on Land of fd pearce 100 rod to a pillar of ftones there making an Angle and runing north 10 deg west on Common Land 80 rod to a pillar of stones there making an Angle and runing Weft 10 Deg fouth 136 rod to a pillar of ftones there making an Angle and runing fouth 10 Deg East on Common Land 70 rod to a pillar to a pillar of ftones theremaking an Angle and runing fouth 38 Deg Weft on Common Land 39 rod to a hemlock tree by the river thence runing Down the river to where it began.

furvay<sup>d</sup> by Nathan Heywood and approved of by the Committee viz Edward Hartwell Jonathan Willard and Nathan Heywood.

Recorded august the 24th 1732.

7 Edward Hartwell Clerk

this third Division is more fully discribed in the fecond part of this book at page 30 and is one hundred acres allowed by ye Committee [70<sup>2</sup>] Lunenburgh May the fixth day 1730

Laid out by the Committee appointed one Hundred and Eighty five acres and one Hundred rod of forth division Land to Ebenezer Wheeler and Jonathan Ball Claimers arising from the Rights No fifty nine and No fixty three Including Necepegeesuck fow west pond there being a Lowance for the same . . . .

Begining at a Certain maple tree marked for the Northerly Corner and runing fouth thirty two Degrees West on Common Land two Hundred and feventy rod, there making an Angle and Runing East thirty two degrees fouth on Common Land one Hundred and ten rod there making an Angle and runing north thirty two degree East on Common Land two Hundred and feventy rod there making an angle and runing West thirty two deg north on the North town Line one Hundred and ten rod to Where It Began Survayed by Nathan Heywood and approved of by the Committee viz Josiah Willard Edward Hartwell and Ionathan Willard. Laid out by the Committee appointed ninety two acres and one Hundred and thirty rod of fourth division Land to Ebenezer Wheeler and Jonathan Ball to the right No Eighty one Including part or all the northeasterly nesepegeefuck pond. Begining at a pillar of ftones Erected for the Eafterly Corner and Runing west thirty two degrees north on the north town Line seventy rod there making an Angle and runing fouth thirty two degrees West two hundred and feventy rod there making an angle and runing Eaft thirty two degrees fouth on Common Land fourty two rod there making an Angle and Runing North thirty Eight degree Eaft on mr Clark's Land and on Common Land two Hundred and feventy two rod to where it furvayed by Nathan Heywood and approved of by the Committee viz Jofiah Willard Edward Hartwell and Jonathan Willard.

Recorded July the 3<sup>d</sup> Day in the year of our Lord one thousand seven Hundred and thirty by me

Edward Hartwell Clerk-

#### may the 23d 1732.

Laid out by the Committee appointed twenty acres of Land to Ebenezer Wheeler and Jonathan Ball as an addition to there Land by Reason of two ponds which Lyeth therein. Lying on the north weft fide of faid Land 170 rod in Length and 19 rod in Bredth and is bounded northerly on the town Line Wefterly on Common Land foutherly on Common Land and Eafterly on the Land of the f<sup>d</sup> Wheeler and Ball furvayed by nathan Heywood and approved of by the Committee viz Edward Hartwell Jofiah Willard

Recorded June the 5th 1732.

7 Edward Hartwell Cler-

#### [71] ISAAC FARNSWORTH of

House Granted to Isaae Farnsworth by the Committee appointed By the Greate and General Court to a Lott and grant out the Lands Within the Township of Lunenburgh to granttee fixty one acres and a half of Land within faid town for a house Lott baring number Eighty two to gether with all the rights and Divisions of Land belonging thereunto.

# Lunenburg August the 13th 1730- . . . .

furvayed for Isaac Farnsworth House Lott number Eighty two the Contents of Which is fixty two acres. Begining at a ftake and Heape of ftones Which is the fourtheast corner and runing West one Degree thirty minits North on Lott Number Eighty three one hundred and four rod pillar of ftones there making an Angle and runing North fifteen degs Weft on Woborn farm one hundred and fix rod to a pillar of ftones there Making an Angle and Runing East twenty Eight degrees north on the minifterial Lott or Common Land fixty two rod there making an Angle and runing fouth twenty nine degrees Eaft partly on pools and partly on Burbeens and partly on Wetherbes Lotts one hundred and fifty three rod to to Where it began A high Way being Laid out four rod Wide Within the Last Line mentioned from the foutheast Corner to the a fore faid Burbeens Lott there being a Lowance in y<sup>c</sup> Lott for the fame furvayed by nathan Haywood and approved of by the Committee viz Josiah Willard Edward Hartwell Jonathan willard and Nathan Heywood

Recorded December the first day in the year of our

Lord one thousand seven Hundred and thirty

7 Edward Hartwell Clerk

Lunenburg January y: 5, 1729.

furvayed for Isaac Farnsworth meadow Meadow Lott Lott No. 3 in Horse meate meadows the No. 3 Contents of Which is fix acres. Begining at a Certain stake and heape of stones Erected for the fouth Corner and runing north ten degrees East on Colborns Land 22: rod to a ftake there making an Angle and runing West 38 degrees North on pooles meadow Lott 65: rod to a ftake there making an Angle and runing fouth three degrees West on hills meadow Lott 13: rod to a ftake there making an Angle and runing fouth 45: degree East on the ministerial Land and meadow 68 rod to Where it Began, furvayed by Nathan Heywood and approved of by the Committee viz Johah Willard Edward Hartwell Ionathan Willard and Nathan Heywood.

Recorded June the 14<sup>th</sup> annoque Domini. 1731

† Edward Hartwell Clerk

# [71<sup>2</sup>] Lunenburg March the 23<sup>d</sup> 1730<sup>31</sup>

Survayed for Isaac Farnfworth 2<sup>d</sup> Divifion Division No 51, on flatt hill the Contents of Which is 55 acres and a half — Begining at a Certain pillar of ftones Erected for the fouth Corner and runing North 18 degrees Eaft on Lott No. 50, 149 rod to a pillar of ftones there making an Angle and runing Weft 31 degrees North 61 rod and a half to a pillar of ftones there making an Angle and Runing fouth 17 dege 30 minits Weft on Lott No 52: 148 rod to a pillar of ftones there making an Angle and runing Eaft 31 degrees fouth 63 rod and a half to Where it began.

furvayed by Nathan Heywood and approved of By the Committee viz Jofiah Willard Edward Hartwell Jonathan Willard and Nathan Heywood. Recorded June the 14th . . . . . annoque Domini. 1731

7 Edward Hartwell Clerk

Lunenburg April the 9th 1729. — —

Committee appointed and Impowered by the proprietors of Lunenburg 80. Acres of third Division Land ariseing from house Lott No. 82: Lying West from perl hill brook begining at a Chesnut tree marked for the south west Corner and runing North 160: rod to a pillar of stones there making an Angle and runing East: 80: rod to a pillar of stones there making an Angle and runing south 160 rod to a pillar of stones there making an Angle and runing south 160 rod to a pillar of stones there making an Angle and runing west. 80: rod to Where it began

furvayed by Nathan Heywood and approved of by the Committee to viz Jofiah Willard Benoni Boynton and Jofhua Hutchens.

Recorded June the 14<sup>th</sup> annoque Domni 1731 pr Edward Hartwell Clerk

[72] John Grout of.

Lunenburg March the 15th 17323

House Survayd for John Grout House Lott Number 83 the Contents of Which is .53. acres and a quarter there being alowance in faid Lott for a high way four rod wide Begining at a pillar of stones which is the fouth east Corner and runing West 2 Deg south on Lott Number 84. 122 rod to Woborn farm thence runing north 15 degrees west on said woborn Line 82, rod to a pillar of stones thence runing East one Degree thirty minits south on Lott Number 82, 104 rod to a pillar of stones thence runing fouth 29 Degrees East Chiefly on Lott Number twelve 83 rod to Where it began

Survayed by Nathan Heywood and approved of by the Committee viz Jofiah Willard Jonathan Willard Benoni Boynton Hilkiah Boynton Nathan Heywood.

Recorded april the 27th 1733.

7' Edward Hartwell Clerk

[72 $^2$ ] Lunenburgh June the 16 $^{th}$  1729. . . .

Laid out to John Grout by the Committee
Lot appointed five acres and ten rod of meadow
beLonging to the right No Eighty three It Lyeth foutherly from Coln Tayers meadow Lott. Begining at a pillar
of ftones and runing fouth one Degree fifteen minits Eaft
thirty rod to a maple bush there making an Angle and
Runing Eaft one Degree fifteen minits north twenty seven
rod to a pillar of stones, there making an Angle and Runing North one Degree fifteen minits West thirty rod there
making an Angle and Runing West one degree fifteen minits south twenty seven Rod to where it began, survayed
by nathan heywood and approved by the Committee viz
Josiah willard Edward Hartwell and Jonathan Willard

Recorded September the fifth Day in the year of our Lord one thousand seven hundred and thirty

P Edward Hartwell Clerk

# [73] SAMUEL AUSTAIN OF

House Granted to Samuell austin by the Committee appointed by the Greate and General Court to a Lott and Grant out the Lands Within the town of Lunenburg to grantees (51) aeres of Land Within said town for a house Lott to gether With all the Rights and Divisions Belonging there unto Recorded January ye 10th 1732/3

Edward Hartwell Clerk

#### Mr Gardner

House Lott Committee appointed by the Grate and General Court to alott and Grant out the Lands Within the town of Lunenburg to Granttee 43 acres for a house Lott Number 23 within the town of Lunenburg to gether With all the Rights and Divisions of upLand and meadow that belongs thereto or shall arise there from

# Lunenburg January the 12th 1730/31

furvayed for the Rnd mr Andrew Gardner House Lott Number 23 on the fouth side Northsield road the Contents of Which is 43 acres. Begining at a Certain Chesnut tree marked for the Northwest Corner and runing south 3 Degrees West on Lott Number 24, 155 rod to a pillar of stones there making an Angle and runing East on Woborn farm 45 rod to a stake there making an Angle and runing North 3 degrees East on Lott No: 22: 155, rod to a stake there making an angle and runing West on said Northsield road 44 rod to Where it began

furvayed By Nathan Heywood and approved By the Committee viz Jofiah Willard Edward Hartwell Jonathan Willard and nathan Haywood Recorded February ye 25th 1733./4.

P Edward Hartwell Clark

#### [732] Mr Andrew Gardner

Granted to mr Andrew Gardner By the Committee appointed By the Greate and General Court to alott and Grant out the Lands Within the town of Lunenburg to Grantees 44 acres and a quarter number one feituate Lying and being within the townfhip of Lunenburg in the County of Worcefter for ahouse Lott to gether With all ye Rights and Divisions of up Land and meadows that beLongs thereto or shall arise there from

Recorded october ye 30th 1732

7 Edward Hartwell Clerk

# Lunenburg January the 12th 1730/31

House Lott furvayed for the Rend mr andrew Gardner

No 1 the ministers Lott No. 1. the Contents of
which is forty four acres and a quarter Begining at a heape of stones which is the fouth Corner
and Runing north 29 degrees West 45 rod and a half to
a stump there making an angle and runing East 31
degrees north partly on Land of Benoui Boynton 159 rod
to astake there makeing an angle and runing south 29
degree East 44 rod to a heap of stones there making an

Angle and runing Weft 31 degrees fouth on Hilkiah Boyntons Lott 159 rod to Where it began. furvayed by Nathan Heywood and approved of By the Committee viz Jofiah Willard Edward Hartwell Jonathan Willard and Nathan Heywood Recorded February ye 25. 1733/4

7 Edward Hartwell Clerke

#### Lunenburg January the 22d 1730/31

2<sup>d</sup> Division furvayed for Rnd m<sup>r</sup> andrew Gardner No 58 Claimer 2<sup>d</sup> Division No. 58. the Contents of Which is 57. acres and a half. Begining at a stake and heap of stones which is the Westerly Corner and runing North 10 degrees 30 minits East on Land Left for a high Way 62 rod to a stake there making an Angle and runing East 31 Degrees south on 2<sup>d</sup> Division No: :152. rod to a stake there making an Angle and runing south. 17. degrees West on Groton Line 62 rod to a stake there making an Angle and runing West 31 degrees North on Lott No. 59: 152 rod to Where it Began

furvayed By Nathan Heywood and approved of By the Committee viz Edward Hartwell Josiah Willard Jonathan Willard and Nathan Heywood

Recorded February ye 25th 1733/4

P Edward Hartwell Clerk

#### [74] WILLIAM TAILER Esor of Dorchester

Granted William Tayler Esq<sup>r</sup> by the Committee appointed by the Greate and General Court to a Lott and Grant out the Lands Within the town of Lunenburg to Granttee 56 acres and  $\frac{3}{4}$  for a House Lott No 53 to gether Withall the rights and Divisions of Land beLonging there unto.

# Lunenburg November the 2d 1730

House Lott furvayed for Co<sup>II</sup> William Tayler House No. 53 Lott No 53 upon flat Hill the Contents of Which is fifty fix Acres and three quarter. Begining at a ftake and heep of ftones Which is the Westerly Corner and Runing North 17 Degrees East on Land Left for a high Way fixty rod there making an Angle and runing

Eaft 31 Deg 30 min fouth 153 rod to Groton Line there making an Angle and Runing fouth feventeen Dege Weft on faid Line 60 rod there making an Angle and runing Weft 31 Deg 30 minits North 153 rod to Where it began.

furvayed by Nathan Heywood and approved of by the Committee to viz Edward Hartwell Jofiah Willard Jonathan Willard and Nathan Heywood — —

Recorded April the 16th annoque Domni. 1731.

† Edward Hartwell Clerk

Lunenburg June the 16th 1729

Laid out to William Tayler Esq<sup>r</sup> five acres & ten rod of meadow belonging to the right No. 53 and is Northerly from mulpus meadows. — Begining at a White oak tree and Runs fouth one Degree 15 mints Eaft 30. rod. there making an Angle and runing Eaft one Degree 15 minits north 27. rod there making an angle and runing North one Deg 15. min West 30 rod there making an Angle and West one Degree 15 minits south to Where it began. Survayed by Nathan Heywood and approved of by the Committee to Witt Edward Hartwell Josiah Willard and Jonathan Willard. . . .

Recorded April the 16th anno Domini. 1731.

T' Edward Hartwell Clerk

[74<sup>2</sup>] Lunenburg November the 2<sup>d</sup> 1730.

2d Division Survayed for Co<sup>n</sup> Tayler a second Division No 54 on slat Hill No. 54 the Contents of Which is 56 acres and three quarters. Begining at a stak and heepe of stones Which is the Westerly Corner and Runing north 17 Degs East on Land Lest for a high Way 60. rod there making an Angle and runing East 31 deg 30 mints south on Lott No. 53: 153. rod there making an Angle and runing fouth 19 Deg West on Groton Line 60 rod there making an Angle and runing West 31 deg 30 mints north on Coll Thaxters Lott 150 rod to Where it began

furvayed by Nathan Heywood and approved of by the Committee viz Jofiah Willard Jonathan Willard Edward Hartwell and

Recorded April the 16th annoque Domini. 1731.

7 Edward Hartwell Clerk

#### [75] SAMUEL THAXTER Esq. of Hingham.

House Lott Granted to Samuell Thaxter Esar By the No. 55 Committee appointed by the Greate and General Court to a Lott and Grant out the Lands Within the town of Lunenburg to Granttee 55 acres of Land Within faid Town for a House Lott Baring No 55 to Gether Withall the Rights and Divisions of Land be Longing there unto. furvaved for Coll Samuell Thaxter Esqr House Lott No. 55. the Contents is 55 acres and it Lyeth on flatt hill within the town of Lunenburg. Begining at a ftak and heep of ftones Which is the Westerly Corner and Runing North 17 Deg East on Land Left for a high Way 61 rod there making an Angle and Runing Eaft 31 Deg 30 fouth on Coll Tylers Lott No. 54, 150, rod there making an Angle and runing fouth 19 Deg West on Groton Line .60, rod there making an Angle and Runing West 31 Deg 30 min North on Lott No .56, 150 rod to Where it began Survayed by Nathan Heywood and approved of by the Committee viz Edward Hartwell Jofiah Willard Jonathan Willard and Nathan Heywood. Recorded april the 16th Annoque Domni, 1731.

P Edward Hartwell Clerk

# Lunenburgh November the 2d 1730.

Survayed for famell Thaxter Esq<sup>r</sup> a fecond No 56 Division No. 56. on flatt Hill the Contents of which is 53 acres and three quarters. begining at a stak which is the most Westerly Corner and runing north 17 deg East on Land Left for a high way 61 rod there making an Angle and runing East 31 Deg 30 min South on Lott No. 55. 150 rod to Groton Line there making an Angle and runing south 17 Deg West on said Line 58. rod to a stake there making an Angle and runing West 31 deg 30 mint North 150 rod to where it began

Survayed by Nathan Heywood and approved of by the Committee viz Jofiah Willard Edward Hartwell Jonathan Willard and Nathan Heywood

Recorded Aprill ye 16th 1731.

7 Edward Hartwell Clerk

# [76] EPHRAIM PEIRCE of Lunenburg

Granted to Ephraim Peirce by the Committee appointed by the Greate and General Court to a Lott and Grant out the Lands Within the town of Lunenburgh to granttees fourty three acres of Land Within faid town for a house Lott bareing Number Sixty Eight to gether Withall the rights and Devisions of Land belong there unto—

#### Lunenburgh December the 15th 1729

furvayed for Ephraim Pearce House Lott House Lott No. 68 Number Sixty Eight above Said, the Contents is fourty three acres Beggining at a pillar of ftones by the gravel pit at Capt Willards Sawmill and Runing fouth twenty five degr thirty min East one Hundred and fourty three rod on Houghtons Lott there making an Angle and Runing West twenty five Degr thirty Min fouth partly on houghton feeond Division but Chiefly on Second Division belonging to faid lot fourty fix rod and a half there making an Angle and Runing North twenty five degr thirty min. Weft one Hundred and fourty nine rod on Benjamin Goodridges Lott there making an Angle and Runing East fixteenth degr north fourty fix rod on Capt Jofiah Willards Land to where It Began furvayed by nathan Heywood and approved of by the Committee viz Edward Hartwell Nathan Heywood Iofiah Willard and Jonathan Willard

\* Edward Hartwell Clerk

Laid out to the above faid Ephraim Pearce a fecond Division Division number Eighty seven and is Coupled to the house Lot above faid and the Contents is sixty two acres begining at a stake set up in the fouth End of the House Lott and Runing south twenty sive degr East two Hundred and Eighty rod on houghtons second Division there making an Angle and Runing West sive Degr south sourty rod there making an angle and runing north thirty Degr West ninety six rod on second Division No Eighty six there making an Angle and Runing East twenty sive degrees and thirty min: north twelve rod on Gibsons Lott

there making an Angle and runing north twenty five deg: Weft one Hundred and feventy rod on gibfons Lott there making an Angle and Runing Eaft twenty five Degrees thirty Min North thirty two rod on the afore fd Houfe Lott to where It began furvayed By Nathan Heywood and approved of by the Committee viz Edward Hartwell Nathan Heywood Jonathan Willard and Jofiah Willard. Recorded March the twenty feventh day in the year of our Lord one thoufand feven Hundred & thirty

7 Edward Hartwell Clerk

Houf Lott
No. 88
Committee appointed by the Greate and General Court to a Lott and Grant out the Lands Within the town of Lunenburgh to Granttee fixty acres of Land Within faid town for a Houfe Lott No 88, to Gether Withall the Rights and Divisions of Land be Longing there to or ariseing there from.

Recorded may the 28th 1731.

P Edward Hartwell Clerk

Lunenburg march the 23d 1729/30.

Laid out by the Committee appointed for that purpose Eleven acres and a half of Land to Ephraim Pearce Claimer to make up what is Wanting in his fecond Divifion Number Number Eigty fix Lying near Cataconamoug meadows begining at pine tree marked for the norwest Corner and runing fouth 15 Degrees Eaft 68 rod to a pillar of ftones there making an angle and runing fouth 8 degree west 20 rod to pine tree there making an angle and runing East 25 Degrees fouth 20 rod to a pillar of ftones there making an angle and runing north 4 deg East 77 rod to a heap of stones there making an angle and runing west 25 degrees north Chiefly on Wheelers meadow 40 rod to Where it began four Lines are bounded on Common Land furvaved by Nathan Hevwood and approved of by the Committee viz Edward Hartwell Ionathan Willard and

Recorded March ye 22d 1732/3

7 Edward Hartwell Cler . . .

# [76<sup>2</sup>] Lunenburgh April the 5<sup>th</sup> 1729 ———

3d Divition Laid out to Ephraim Pearce by the Committee appointed Eighty acres of third Divi-Arifeing from house Lott Number fixty Eight fion Land. being foutheafterly from apple tree hill Beging at a pine tree marked for the norwest Corner and Runing south ten Deg Eaft one hundred and fixty rod there making an Angle and Runing Eaft ten Deg North fixty rod there making an Angle and Runing North three degrees thirty mini East one Hundred and fixty four rod there Making an Angle and Runing Weft ten deg fouth one Hundred rod to Where it Began furvaved by Nathan Heywood and approved of By the Committee viz Edward Hartwell Ionathan Willard and Hilkiah Boynton and Nathan Hevwood. Recorded December the thirty first. Day in year of our Lord one thousand seven Hundred and thirty

7 Edward Hartwell Clerk

# Lunenburg march ye 23d 1729/30

For road and deficient. Laid out by the Committee appointed for that purpose 36 Acres of Land to Ephraim pearce for allowance for a town way Laid out in his Lotts and for wat is wanting In the faid Lotts feituat Lying and being near Cattaconamoug pond.

Begining at a pine tree marked for the Eafterly Corner and runing fouth 17 Degrees weft 44 rod to the brook there making an Angle and runing fouth 39 Degrees Weft by the Brook 26 rod there making an Angle and runing North 44 degrees Weft 120 rod to a pine tree there making an Angle and runing North 45 Degrees Eaft 36 rod to a pillar of ftones there making an Angle and Runing Eaft 30 Degrees fouth Chiefly on Land Laid out to Jonathan Willard 100 rod to Where it Began furvayed by nathan Haywood and approved of By the Committee viz Edward Hartwell Jofiah Willard and Jonathan Willard

Recorded January ye 4th 1733/4

7 Edward Hartwell Cler

# [78] NATHANIEL PAGE of Lunenburgh March the 23<sup>d</sup> 1729=30

Laid out by the Committee appointed third Division Eighty fix acres and a Half of third Division Land to Nathaniel Page Claimer ariseing from House Lott Number fifty two feituate and Lying near Cataconamoug Meadows and Including one meadow Lott alowed to be Eight acres. the Plan Confifting of ninety four acres and a half Begining at a stake and Heap of stones Erected for a Corner of the Meadow Lott and Runing West twenty five Degrees fouth on Common Land fourty Eight Rod to a White oak tree there Making An angle Runing Eaft fourty Degrees fouth on third Division Land Laid out to David Pearce twenty one rod to an afh tree there Making An angle and Runing fouth feventeen Degr West Cheifly on Land of faid Pearce one Hundred and fixty rod there Making An angle and Runing East party on the Land of Cap Joseph Gould one Hundred and twenty Rod to a ftake there Making An angle and Runing North three Degrees Weft on Common Land one Hundred and fixty five rod to a heepe of ftones on the Ridge hill By the pond, there making An angle and Runing West twelve rod on Common Land, there Making An angle and Runing South thirty fix Degrees thirty minits West on meadow Land Laid out to Lt Hartwell thirty Eight Rod there making An angle and Runing north one Degree Weft on faid Hartwells Meadow fifty one Rod to Where It began furvayed by Nathan Heywood and approved by the Committee viz Edward Hartwell Jofiah Willard and Jonathan Willard. . . .

# Lunenburg November the 20th 1729.

Geven acres and a quarter of third Division Land to Jonathan Page Claimer belonging to the Right No: 52: begining at a pillar of ftones at m! Clarks Corner and runing fouth thirty feven degrees Weft Eighty rod to a maple tree there making an Angle and and runing Eaft fix Degrees north fixty two rod to a pillar of ftones there making an Angle and runing Weft thirty three Degrees north thirty two rod to a white oak tree there making an Angle and runing north Eighteen Degrees fifteen minuts Eaft fourty two rod to where it began

furvayed by Nathan Heywood

and approved of by the Committee viz Edward Hartwell Jonathan Willard and Nathan Heywood

Recorded may the 25th 1744.

7 Edward Hartwell Proprietors Clerk

# [79] James Jewell of Lunenburgh

Granted unto James Jewell by the Committee appointed by the Greate and General Court to a Lott and Grant out the Lands Within the town of Lunenburg to granttees feventy acres of Land Within faid town for a fecond Division Number Sixteen which faid Committee Coupled to House Lott number two and the above faid fecond Division Number sixteen is Granted unto the above Named James Jewell to gether with the meadow Lott and all the rights and Divisions of Land arising from the a fore faid house Lott Number two. and also the a fore faid Committee Granted unto the above Named James Jewell fecond Division Number thirty one which second Division was Coupled to house Lott No thirty fix

# Lunenburgh May the Eight 1730.

No furvayed for James Jewell his feeond Divi-<sup>2d</sup> Division <sup>16</sup> fion Number fixteen the Contents of Which is feventy aeres and a half begining at Woborn Corner and Runing West fourty Deg north on Woborn Line twenty five rod there making an Angle and Runing West thirty degs thirty minits fouth on hastings Lott thirty seven rod there making an Angle and runing fouth thirty one deg East on Lancaster Line seventy rod there making an Angle and Runing East two deg thirty minits south on Land of Benjamin goodridge fifty Eight rod there making an Angle and runing East feven degres north on Land of faid goodridge Eighty two rod there making an Angle and runing north twenty fix degr thirty minits Weft on Land of faid goodridge one hundred and Eleven rod there making an Angle and runing Weft thirty degres fouth on Woborn Line Eighty nine rod to Where it began furvayed by nathan Heywood and approved of by the Committee Edward Hartwell Josiah Willard nathan Heywood and Jonathan Willard

Recorded December the twenty fecond Day in the year one thousand seven hundred and thirty

P Edward Hartwell Clerk

Lunenburg May the 8th 1730 . . . . .

4th Division Laid out by the Committee appointed one Hundred Acres of Land to James Jewell part of Which Land is to mak up his third Division one Hundred and twenty acres and the Remainder is for his fourth Division ariseing from house Lott No two and is ajovning to his third Division begining at a black oak tree marked for the Easterly Corner of his third Division and runing West twenty Eight degres fouth on his third Division Lott one hundred and fourty feven rod there making an Angle and runing north twenty Eight Degrees west partly on Harrifes and partly on Scotts and partly Common Land one hundred and fifty five rod there making an Angle and runing East twenty Eight deg north on Common Land one hundred and nine rod there making an Angle and runing fouth ten deg East on Eleazer houghtons Land one hundred and ten rod there making an Angle and runing East ten degrs north on said houghtons Land Eighty rod there making an angle and runing fouth Eighteen deg East on Common Land twenty four rod to where it began furvayed by nathan Heywood and approved of by the Committee viz Edward Hartwell Jonathan willard nathan heywood and James Jewell

Recorded December the 22<sup>d</sup> annoque Domini 1730.

7) Edward Hartwell Clerk

[79<sup>2</sup>] Lunenburg April y<sup>e</sup> 4. 1729

Laid out to James Jewel by the Commit-3d Divition tee appointed for that purpors two piceles of third Division Land the Contents of one being one hundred acres and ninety two rod the other being Eighty acres both Lying upon Lancafter Line ve first Begins at a pillar of ftones and runs West 28 Degrees fouth 149 rod to a pillar of ftones there making an Angle and runing north 28 Degrees West 108 rod to a pillar of stones there making an angle and runing East 28 Degrees north 149 rod to a pillar of ftones there making and an Angle and runing fouth 28 Degrees East 108 rod to a pillar of ftones where it began the other Runing the fame points and being Eighty Rods upon Lancafter Line and 160 rod upon the other Lines furvaved by nathan Heywood and approved of by the Committee viz Jofiah Willard Edward Hartwell and Ionathan Willard.

Recorded December ve 9th 1732.

P Edward Hartwell Cler.

#### [80] HARVARD COLLEDGE.

Lunenburgh December ye 26: 1729

Laid out by the Committee appointed two Hundred and fifty Acres and fourty four rod of Land in the Northeafterly part of faid township to Harvard Colledge, begining at a pillar of ftones Erected for the most foutherly Corner and runing North thirty two degrees Eaft one hundred and forty two rod on fecond devision belonging to John fifk there Making an Angle and Runing West thirty two Degrees North two Hundred and Eighty two rod on the North town Line there making an Angle and runing fouth thirty two Degrees Weft one Hundred and forty two rod on Common Land there Making an Angle and runing East thirty two degrees fouth two Hundred and Eighty two rod to Where it began, furvaved by Nathan Heywood and approved of by the Committee, viz Jofiah Willard Edward Hartwell Jonathan Willard and Nathan Heywood

Recorded August the seventh day in the year of our Lord one thousand seven Hundred and thirty . . . .

By me Edward Hartwell Proprietors CLerk

[81] Samuell Brown Esq<sup>r</sup> of Salem

Lunenburgh December the 7th 1730 — —

3d Division Laid out by the Committee appointed fix Hundred and twenty acres of third Division Land the Right arifeing from House Lotts Number Eleven twenty nine fifty Eight fourty one and fourty five - -Laid out to the Hlb: Samuell Brown Esgr Claimer at the Northwest Corner of faid Township Begining at apillar of ftones which is the northwest Corner of said town ship and runing East thirty two degree fouth on the Line of faid township three Hundred and fourty rod to a stak and heepe of ftones there Making an Angle and runing fouth twelve degrees Weft on Common Land two Hundred and two rod to a heape of ftones there making an Angle and runing West twenty nine degree north on Capt Johah Willards Land one hundred and fourty Eight rod to a heape of ftones there making an Angle and runing fouth twenty nine Deg West on the Land of said Willard one hundred and Eighty nine rod to a maple tree there Making an Angle and Runing West twelve degres North on the Land of William Clark Esqr one Hundred and twenty rod to apillar of ftones there making an Angle and runing North twelve degr East on the West Line of faid township four Hundred and fifty five rod to where it began furvayed by nathan Heywood and approved of by the Committee Edwd Hartwell Josiah willard Ephraim pearce & Jonathan willard

Recorded December the 14<sup>th</sup> in the year of our Lord one thousand seven Hundred and thirty

P Edward Hartwell Clerk

Lunenburgh December the 7th 1730 . . . .

Laid out by the Committee appointed fix

Hundred and fourty Acres of Land to the

HLb. Samuell Brown Esq<sup>r</sup> Claimer in the Weft part of
faid township the Rights a Riseing from House Lotts

Number Eighteen thirty four seven sifty three thirty six

Eleven twenty nine and sifty Eight and ye above said

Land is Laid out for sourth Division Land Begining at a

ftake and heape of ftones Erected for for the northeaft Corner and Runing Weft twelve deg north on Land of William Clark Esq<sup>r</sup> three hundred and twenty rod to the Weft Line of faid town fhip there making an Angle and Runing fouth twelve deg Weft on faid Line three hundred and twenty rod to a heap of ftones there making an Angle and runing Eaft twelve deg fouth on Common Land three Hundred and twenty rod to a pillar of ftones there making an Angle and Runing north twelve deg Eaft on Common Land three Hundred and twenty rod to where It began

furvayed by nathan Heywood and approved of by the Committee  $Edw^d$  Hartwell Jofiah willard Jonathan willard  $Eph^{\underline{a}}$  pearce

Recorded December the 14<sup>th</sup> anno Domini 1730 P Edward Hartwell Clerk

[81<sup>2</sup>] Lunenburgh February the 24<sup>th</sup> 1729. . . .

Laid out by the Committee appointed five 3d Division Hundred and fifty acres of third Division Land at and on the north End of the pearl hill to Samuell Brown Esqr Claimer the rights arifeing from House Lotts number Eighteen thirty four seven fifty three and feventy acres of the right Number thirty fix —— Begining at a Cartain White pine tree marked for the Wefterly Corner and Runing East thirty two degrees fouth two Hundred and thirteen rod to a pillar of ftones bounding on Common Land there making an Angle and runing north fourty Degree East twenty rod on Gibsons Lott to a pillar of ftones which is Gibsons Corner there making an Angle and runing East fourteen Degr North on Common Land one Hundred and fixty two rod to a pillar of ftones there Making an Angle and Runing north thirty two degrees Eaft on Common Land one Hundred and Sixty rod to a pillar of ftones there Making an Angle and Runing Weft thirty two degree north partly on Land Laid out to Jeremiah Allen Efqr and partly on Common Land three Hundred and thirty rod to a black oak tree there making an Angle and runing fouth thirty two degrees Weft two hundred and ninety four rod to Where it began, furvayed by Nathan Heywood and approved of by the Committee to witt Jofiah Willard Edward Hartwell Jonathan willard and Nathan Heywood Recorded December the twelve day in the year of our Lord one thousand seven hundred and thirty

7 Edward Hartwell Clerk

Lunenburgh December the 8th 1730.

4 division Laid out by the Committee appointed four Hundred and fifty acres of fourth Division Land to Samuell Brown Esq<sup>r</sup> Claimer — — —

Which Land Arifes from House Lotts Number thirty Eight thirty three feventy two: 68:41: and 45 and there is 20 acres of 4th division Land in Collo Browns third Division plan at the town corner that belongs to these rights in the Westerly part of faid town ship begining at a Certain stake and heap of stones set up for Elifha Smiths fouth West Corner and Runing West fifteen deg fouth on Juftis pools Lott one Hundrd and twelve rod to a bunch of Maple trees there making an Angle and Runing South fifteen Degree East on fd pools Lott one hundred and fixty rod to a pillar of ftones there Making and an Angle and and Runing East fifteen Degrees North on faid pools Lott twenty Eight rod there making an Angle and Runing fouth four Degrees West on John Brewers Land one Hundred and fourteen rod to a red oak tree there making an Angle and Runing West twelve Deg North on Emerions Land two Hundred and feventy feven rod to the West Line of said township there Making an Angle and runing North twelve Deg East on faid Line three hundred and twenty rod there making an Angle and Runing East Eighteen deg fouth Justice prefcotts Land 270 rod to where it began furvaved by Nathan Heywood and approved of by the Committee viz Edward Hartwell Josiah willard Jonathan willard and Ephraim pearce

Recorded December the 14th 1730: by me Edward Hartwell Clerk [82] Benjamin Prescott Esq<sup>R</sup> Lunenburgh December the 8<sup>th</sup> 1730.

Laid out by the Committee appointed 4th Division three Hundred and twenty acres of fourth Division Land to Benjamin Prescott Esqr Claimer in the West part of sa Township the rights ariseing from House Lotts Number fourty three, fifty one, fifty two and Eighty two Begining at a Cartain Stak and heape of ftones which is Colle Browns foutheaft Corner and Runing fouth twelve Degrees West on Common Land seventeen rod to a ftak and heap of ftones there making an Angle and runing West fifteen Degrees fouth on Elisha Smiths Land one Hundred and fourty rod to a heape of Stones there making an An Angle and Runing South fifteen East on faid Smiths Land one Hundred Sixty rod to a pillar of Stones there Making an Angle and Runing West Eighteen degrees North on Land of Collo Brown two Hundred and fixty feven rod to the Weft Line of Said Township there Making an Angle and runing north twelve degrees Eaft on Said Line one Hundred and ninety three rod there making an Angle and runing Eaft twelve degrees fouth on Collo Browns Land three Hundred and twenty rod to where it began furvayed by nathan Heywood and approved of by the Committee viz Iosiah Willard Edward Hartwell and Ionathan Willard

Recorded December the 14th 1730.

7 Edward Hartwell Clerk

[83] ROBERT COMIN of Concard . . . . Lunenburgh December v<sup>c</sup> 9<sup>th</sup> 1730.

Laid out by the Committee appointed one 4th Division Hundred and ninety seven acres of third and forth Division Land to Robart Comin Claimer in the West part of said township the right ariseing from House Lott number twenty five. Begining at a Certain pillar of stones Which is the East Corner and Runing south thirty four Deg thirty Minits West on Land belonging to Colly Thomas Fitch one hundred and thirty rod to a Maple tree there Making an Angle and Runing West twelve Degs

North two Hundred and fourty Rod to the West Line of said township there making an Angle and Runing North twelve Degr East on said Line one Hundred and nineteen rod there making an Angle and Runing East twelve Degrees south on Emersons Land two Hundred and ninety Rod to Where it Began

Survayed by Nathan Heywood and approved of by the Committee viz Jofiah willard Edward Hartwell Jonathan Willard and Ephraim Pearce

Recorded December the  $12^{\rm th}$  in the year of our Lord one thousand seven hundred and thirty

P Edwd Hartwell Clerk

feptember the 5<sup>th</sup> 1743.

2d Division furvayed for Robert Commings Claimer a No. 78 fecond Division Lott of Land Lying in Lunenburg Consisting of sifty Eight acres and one half said Lott being No 78. and begins at a pillar of stones which is Joseph Woods southeast Corner and is the most Northerly Corner of said Lott and runs south 236. rod partly on the Honble Josiah Willards Land to apillar of stones then Runs East on mr. Birds Land. 42: rod to a pillar of stones then it runs North on the said Josiah Willards Land being a second Division Lott No: 77: 210: rod to a pillar of stones then it runs West 31: deg & ½ north on Land of Jonas Clark Esq. 49: rod to where it began

? Nathan Heywood furvayer

allowed by the Committee viz Nathan Haywood Edward Hartwell and Jonathan Willard.

Recorded May 25th 1744.

7 Edward Hartwell proprietors Clerk

# Lunenburg october ye 25th 1736

medow
Lott
No. 2
lower
mulpus

furvayed for Robert Comming Claimer
meadow Lott No: 2 in Lower mulpus being
5: acres of meadow and Containing a pine
ridge of upland begining at a Certain stake
by the brook and runs North 4: degrees West
on No: 3: 16 rod to a black burch tree then runs East

37: deg. north on faid No: 3. 36 rod to a Little maple

tree then runs north 43. dege: Weft on fwamp and upland 30 rod to apine tree then runs Weft 6: Degrees fouth on meadow Lott No: 1: 19 rod to the brook then Runs down the brook to where it began

Nathan Heywood furvayer

approved of by y<sup>c</sup> Committee viz Jonathan Willard Nathan Haywood Edward Hartwell

Recorded may ye 25th 1744:

P Edward Hartwell proprietors Clerk

[84] John and Timothy Pools Lunenburg March the 24th 1729/30

furvayed for John and Timothy Pools 2d Division Claimers a 2<sup>d</sup> Division No: 28 the Contents No. 28 of Which is 52 Acres and it Begins at a ftake and Heep of Stones Erected for the South Corner and runing North 30 degr Eaft on 2d Division No 27, 150 rod to a ftak in the North Town Line there making an Angle and runing Weft 31 Deg 30 min North on fd Line 55 rod there making an Angle and Runing fouth 31 deg Weft on Lott No. 29. 150. rod to a ftake there making an angle and runing Eaft 31 Deg 30 min fouth 56 rods to Where it began. Survayed by Nathan Heywood and approved of by the Committee viz Edward Hartwell Josiah Willard Jonathan Willard and Nathan Heywood. Recorded April the 16th Day Annoque Domini. 1731.

P Edward Hartwell Clerk

Lunenburg April ye 28th 1730.

acres of Land for a third Division to John and Timothy Pools Claimers, ariseing from house Lott No 4. in the Westerly part of said township begining at a stake and a heep of stones set up for John brewers noreast Corner and runing North 15 Deg West on Common Land 160 rod to a stake and heep of stones there making an angle and runing West 15 deg south on Common Land 120 rod to a maple tree there making an Angle and runing south 15 deg East on Justice pools Land 160 rod to John Brewers Line there making an Angle and runing

Eaft 15 Deg North on Said Line 120 rod to Where it began furvayed by Nathan Heywood and approved of by the Committee viz Jofiah Willard Edward Hartwell Jonathan Willard and Nathan Heywood. Recorded April the 16th Day Annoque Domini. 1731 . . . —

P Edward Hartwell Clerk

[842] Laid out to Cap! Timothy Pool Claimer to the Rights of James Burbeen one hundred acres of Land in Lunenburg for a fourth Division scituate and Lying in the fouth westerly part of faid 4th Division Township and partly on the Hill Called manoofnock hill Begining at a stake fet up for the most foutherly Corner of faid Land and runs North forty four deg! East on Land Laid out to alexander Forster Claimer feventy two rod to a stake then Runs North seventeen degrees West on said forsters forty rod to a hemlock tree then runs East Seventeen degrees north on said forster Eighty rod to a black oak tree then runs north ten degrees West on Common Land seventy rod to a hemlock tree then runs West forty degrees fouth on the afore said James Burbeens third Divifion one hundred rod then runs north forty degrees West on faid Burbeens third Division Seventy rod to a White oak tree then runs fouth twenty two Degrees West on Land Laid out to the said Timothy and John Pools Claimers one hundred and forty fix rod to a stake then runs East twelve degrees fouth on the Town Line Eighty three rod to Where it began

\*\*Nathan Heywood Survayer and approved of by the Committee viz Edward Hartwell Ephraim Pearce and Jonathan Willard.

Recorded the 27<sup>th</sup> Day of November A. D. 1738 † Edward Hartwell Clerk

Laid out by the Committee appointed to
John and Timothy Pool Claimers ninty five
acres of Land in Lunenburg to wards the fouth west Corner of said Township for a fourth Division arising from
house Lott No. 4. Including ten acres Laid out to Edward Hartwell Esq. Begining at a stake and heape of

ftones fet up for the foutherly Corner of faid Land and runs north twenty two degrees Eaft on Land Laid out to the afore faid Timothy pool one hundred and forty fix rod to a white oak tree then then Runs north forty degrees Weft on Land Laid out to James Burbeen fixty nine rod to a black oak tree then runs fouth twenty fix degrees Weft on Common Land one hundred and ninty Eight rod to a ftake then runs Eaft twelve degrees fouth on the town line one hundred and five rod to where it began

by Nathan Heywood furvayer

and approved of by the Committee viz Edward Hartwell Jonathan Willard and Jofiah Willard.

Recorded December ye 16th 1738

P Edward Hartwell Clerk

[85] DAVID WAITE

Lunenburgh april ye 27 1731

Division 4th Laid out to David Waite Claimer by the Committee appointed Eighty acres of fourth Division Land in the Westerly part of faid town ship the Right a Rifeing from house Lott No 89: Begining at a Certain Black oake tree Which is Marked for Hills Norwesterly Corner and runing East 5 Degrees south on faid hills Land 13 rod to a pillar of ftones there making an Angle and runing North 12 Degrees Eaft 43 rod to apillar of ftones there making an Angle and runing West 12 Degrees North on Land of thomas Heall Esqr 190 rod to a pillar of ftones there Making an Angle and runing fouth 12 Degrees West on Land of Samuell Brown Esqr 70 rod to a pillar of ftones there making an Angle and Runing East 12 degree fouth on Land of Ensign Jonathan Willard 179 rod to a pillar of ftones there making an Angle and runing North 5 Degrees East on Land of the afore faid hill 26 rod to Where it began

Survayed by Nathan Heywood and approved of by the Committee viz Josiah Willard Jonathan Willard and Edward Hartwell

Recorded May the 27<sup>th</sup> Annoque Domini. . . 1731 7 Edward Hartwell Clerk

#### [86] Jonathan Poor of Newbery - - -

Granted unto Jonathan Poore by the Committee appointed By the Greate and General Court to a lott and Grant out the Lands Within the town of Lunenburg to Grantees 52 acres and 80 rod for a House Lott No 54 to gether With all the Devisions of Land and rights ariseing from said House Lot as bove said

Recorded May ye 16: 1731:

Edward Hartwell Clerk

Lunenburg April the 11th 1730. -

House No Survayed for Cap<sup>t</sup> Josiah Willard Claimer Lott 54 house Lott Number 54: the Contents of Which is 52 ares and a half Begining at a Certain pine tree marked for the south westerly Corner and runing East 8 degree fouth on Land of the aforesaid Willard 49 rod. there making making An Angle and runing north 9 Degrees East 160 rod there making an Angle and runing West 10 degree North on the high Way 51 rod there Making an Angle and runing south 8 degree West Chiefly on Land of said Willard 160 rod to Where it began

Survayd by Nathan Haywood

and approved of by the Committee viz Jofiah Willard Edward Hartwell Jonathan Willard and Nathan Heywood Recorded May the 28th annoque Domini. 1731.

7 Edward Hartwell Clerk

# [86<sup>2</sup>] GENERAL COURTS COMMITTEE Lunenburg June the 11<sup>th</sup> 1731

Courts Laid out by the Committee appointed one thousand Acres of Land in the southwest Corner of faid township to the Greate and General Courts Committee viz the Hlb William Tayler Esqr the Hlb Samuell Thaxter Esqr Col? Francis Fullam Esqr and mr Benjamin Whitemore and Capt John sheple Granted to them by the proprietors for there former Good service in said township

Begining at a pillar of ftones Erected for the Corner of faid township and runing East 12 degrees fouth on the fouth Line of faid township 400 rod to a Chesnut tree

there making an Angle and runing north 12 degrees Eaft on Common Land 400 rod to a White pine tree there making an Angle and runing Weft 12 degrees north on Common Land 400 rod to a maple tree there making an Angle and runing fouth 12 degrees Weft on the town Line 400 rod to Where it began furvayed by Nathan Heywood and approved of by the Committee viz Edward Hartwell Jofiah Willard Isaac Farnsworth Ephraim Wetherbe and James Jewell

Recorded June the 14<sup>th</sup> annoque Domini. 1731. .

Lunenburg June the 9th 1741.

Then the above Named Col francis Fullam Efq! the only furviver of the above named Gen! went and Renewed the bounds of the above faid thousand acres and at fame time took with him Cap! William strobridge Jonathan Hubburd Jur furvayer and I the subscriber and ran the lines and Renewed the bounds and Cut down sevral trees and the above said Col? Francis Fullam Esq! then Took possession of the said thousand acres in the presence of the afore said William Strobridge Jonathan Hubburd and Before me

Edward Hartwell Proprietors Clerk

[87] Jonathan Wheeler of

Lunenburgh october ye 4th 1729. . . . .

Jonathan Wheeler of Lancaster Claimer 104 acres a ½ of third Division Land ariseing from the Right No.: 74: Begining at a Walnut tree and Runing West 155 rod to a pillar of stones there making an Angle and runing north 33 degrees East 183 rod to a beach tree there making an Angle and runing south 45 degrees East. 141 rod to a pillar of stones there making an angle and Runing South 40. degrees West 70 rod to Where it Began.

Survayed By Nathan heywood and approved of by the Committee viz Edward Hartwell Josiah Willard and Jonathan Willard. Recorded Sept the 11th anno Domini 1731

7 Edward Hartwell Cler.

#### Lunenburg June the 16th 1749

4th Division Laid out by the Committee appointed one hundred and thirty acres of Land in faid Town to Ionathan moor Claimer in the Westerly part of faid Town one Hundred acres of which is for a fourth Division arising from house Lott Number 74 and thirty acres to make up what is wanting in faid House Lott and in the fecond Division belonging thereto: it Begins at a Certain black oak tree marked for Daniel Thurstins southwest Corner and runs north ten Degrees East on faid thurstins two hundred rod to a heap of ftones on a Ledge of Rocks then it runs Weft twenty feven Degrees north one hundred and fixty Eight rod on Common Land to a maple tree marked then it runs fouth fifteen Degrees East two hundred and fifty one rod partly on uptons Land and partly on John Brewers Land to a heap of ftones then it Runs West 15 degrees south on faid Brewer five rod to a heap of ftones then it runs Eaft thirty four degrees and an half fouth on Land Laid out to Capt Jonathan Willard but now in the possession of the Honourable Andrew oliver fixty three rod to where it began furvayed by Nathan Heywood and approved of by the Committee viz Edward Hartwell Jonathan Willard Ephraim pearce and Nathan Heywood

Recorded June the 24th 1749

P Edward Hartwell proprietors Clerk

# [88] EBENEZER RICHARDSON . . . . Lunenburg March the 18th 17301

12. acres

Equeetent for Hyways

for Hyways

Laid out by the Committee appointed twelve acres of Land in the fow eaft part of faid Lunenburg township to Ebenezer Richardson Claimer for an Equevilent to the town wayes going through his Lott. Beginning at a Certain pitch pine tree marked Which is the north Corner and runing west 25 Degrees south on Land of John heywood 46 rod to a White oake tree there making an Angle and runing south on Common Land 38 rod to a Chesnut bush, there making an Angle and Runing East on Common Land 40

rod to a pillar of ftones there making an Angle and runing north on Capt Goulds Land 57 rod to Where it began. Survayed By Nathan Heywood

and approved of By the Committee viz Josiah Willard Edward Hartwell and Jonathan Willard

Recorded October the 8th Annoque Domini. 1731.

P Edward Hartwell Cler

## [88<sup>2</sup>] Jonathan Prescott Esq<sup>r</sup> of Concord Difeeft Lunenburg January the 7th 1729

Survayed for the Heirs of Major Prescot 2d Di no 60 a fecond No - 60 belonging to House Lott No: 14 being in the East part of faid township and adjoyning to Groton Line begining at apine tree and runing north - 17 Degree East 60 rod on Groton Line to a pillar of ftones there making an angle and runing weft 32 deg north 152 on a fecond Division Line to a pillar of stones there making an Angle and runing fouth — 17 degree West 60 rod to a stake there making an Angle and Runing East 32 deg fouth 152 to Where it began approved of By Edward Hartwell Jofiah Willard Jonathan Willard and Nathan heywood

Recorded January the first Day anno Domini. 17312 ₩ Edward Hartwell Cler

Lunenburg February the 27th 1729/30

Laid out by the Committee appointed 120 3d Division aeres of Land for a 3d Division to the heirs of Jonathan prescot Esqr deceft to the right No 14. Begining at a pillar of ftones Erected for the Westerly Corner and Runing South 15 degree West on Common Land 160 rod there making an Angle and runing Eaft 15 deg fouth on Common Land 120 rod there making an Angle and runing north 15 deg East 160 rod there making an Angle and runing West 15 deg north on Common Land 120 rod to Where it Began furvayed by Nathan Heywood and approved of By the Committee viz Edward Hartwell Joliah Willard Nathan Heywood and Jonathan Willard

Recorded January the first Day anno Domini. 1731/2 pr Edward Hartwell Cler

### Lunenburg November 4th 1730

acres of Land for a fourth Division to the right of Jonathan prescott Esqr Decest In the South westerly part of said township Begining at a stake and a pillar of Stones which is the East Corner and runing West 15 Degrees north on Common Land 161 rod there making an Angle and runing North 15 degree East on Common Land 151 rod to the reverend Mr prescotts Land there making an Angle and runing East 15 Degree south on sid prescotts Land 71 rod there making an Angle and runing fouth 9 degree on said mr prescott Land 140 rod there making an Angle and runing south 40 Degree East on said prescotts Land 40 rod to Where it began.

furvayed by Nathan Heywood and approved of by the Committee viz Edward Hartwell Jonathan Willard Nathan Haywood and Johah Willard . . . . . .

Recorded January the first Day anno Domini 1731/2

\*\*Edward Hartwell Cler

[89] June the 25.th 1729.

acres and and Eighty four rod of third divifion Land to Edward Hartwell belonging to the right No 87. begining at a pillar of ftones and runs north 26 Degrees West 55 rod and an half to a pillar of ftones there making an angle and runing West 35 degrees fouth 78 rod to a pillar of ftones there making an angle and runing fouth 26 degrees East 55 rod and an half to a pillar of ftones there making an angle and runing East 35 degrees north 78 rod to where it began.

furvayed by Nathan Heywood and approved of by the Committee Edward Hartwell Jonathan Willard and Nathan Heywood Recorded April the 26th 1779

Edward Hartwell proprietors Clerk

June the 25: 1729

And 132 rod of third Land arising from No. 87. it Begins at a pillar of ftones and runs West 37.

degrees fouth 66. rod to a pillar of ftones there making an angle and runing fouth 26. degrees Eaft 19 rod and a half to a pillar of ftones there making an angle and and runing Eaft 28 degrees north 65, rod to a pillar of ftones there making an angle and runing north 26. degrees West thirty rod to where it began. furvayed by Nathan Haywood and approved of by the Committee

Jofiah Willard Edward Hartwell Isaac Farusworth

Recorded April 26: 1779.

Edward Hartwell proprietors Clerk

Lunenburg June the 5th 1729

Laid out by the Committee appointed ten acres of third division Land to Edward Hartwell belonging to the Right No 87 begins at a stake and runs south one degree East 51. rod there making an angle and runing North 36. degree 30 min East 42 rod there making an Angle and runing north 20 degrees West 12 rod there making an Angle and runing West 8 degrees north 32. rod there making angle and runing south 17 degrees East 26. rod to where it Began. survayed by Nathan Haywood and approved of by the Committee

Nathan Heywood Jonathan Willard Joshua Huchings Edward Hartwell

Recorded April 26: 1779

Edward Hartwell Proprietors Clerk

all the a bove Lands here Recorded was Recorded in this Book above forty years fince therefore this above Record is of no use or service

[90] To Mr John Hastings on of the Proprietors of the town of Lunenburgh Greeting. These are In his Majesties Name to Require you fourthwith to Warn the Proprietors of faid Lunenburg to Meet at the House of Jonathan Willard in faid town on the fifteenth Day of October next at nine of

the Clock in the forenoon then and there to Confider of and act on the Severel perticulers hereafter Mentioned Which you to Gether With ten others of your faid proprietors haveing Requefted for, to Witt William Wallis Benjamin Cory John Scott Walter Beeth John Heywood Capt Josiah Willard Samuell Page Hilkiah Boynton Jofhua Hutchens and Nathan Heywood, first to Chouse a Moderater for the Government of faid meeting also to Chouse a proprietors Clerk, thirdly to Lay out those Lotts anew that have fallen Within the additional Grant to Lancaster or an a quivelent to fuch as have the Whole or any Part of there Lotts fallen therein, also to Lay out the second Divisions of Such Proprietors as are Not as yet Laid out. and LikeWife the meadow Lotts of all fuch as are Wanting Either in Whole or in part of Either of faid Divisions and also to make up any part of any of the first Divifions that shall be found Wanting and in perticuler to Jonathan Willard apart of his fecond Division to the Draught feventy Nine, to John Fisk What is Wanting in his first Lott No fourty two and also to Capt Josiah Willard anaquivelent for What is found Wanting to a Lott that Now Belongs to Jonathan Whitney, and also to Choose a Committee to Lay out the fame that is the Lotts and Lands above faid or any part thereof as fhall be Granted and agreed upon by the Said Proprietors, and alfo to Cominto fom method for the Calling and fummonsing of faid proprietors Meettings for the futer and further to Grant to fuch persons a quantity of Common Land at a place Called Mulpus falls as fhall be Conveniant for the building a fawnill as fhall Ingage in faid Sarvice and Laftly to Do What is Necessary to git anaquivilent to the town for What is Wanting for the Land Which is taken off by Lancaster addinitinal Grant that fo our township May be Completted. fail not given under My hand and feale this twenty fifth day of September in the fecond year of his Majestis Reign Annoque Domini. 1728 Joseph Wilder Justice of the Peace

Recorded the twentyth Day of January in the year of our Lord one thousand seven Hundred and twenty Eight.

<sup>🔁</sup> Edward Hartwell Proprietors Clerk

- 1 the Proprietors proceeded to Bring in there Vote for the Choice of a moderator for the Government of faid Meetting Which Being Examined it appeared that Cap<sup>t</sup> Josiah Willard Was Choosen by a Major part of the Votes
- 2 The Proprietors Proceeded to the Election of a Clerk by Writen Votes Which being Examined it appeared that Edward Hartwell was Choosen by a major part of the votes and was Sworn to the faithfull discharg of his office.
- 3 Voted to Lay out those Lotts a new that have fallen Within the additinel Grant to Lancafter or anaquivilent to fuch as have the Whole or any part of there Lotts fallen therein. also to Lay out the second Divisions of such Proprietors as are not as yet Laid out. and Likwise the meadow Lotts of all such as are Wanting Either in Whole or in part of Either of said divisions and also to makup any part of any of the first divisions that shall be found Wanting, and perticuler to Jonathan Willard a part of his Scond Division to the Draught seventy nine to John Fisk What is Wanting in his first Lott Number fourty two, and also to Capt Josiah Willard anaquivilent for What is wanting in a Lott that now belongs to Jonathan Whitney and also to Choose a Committee to Lay out the Lands and and Lotts above said
- 4 Voted that Edward Hartwell Jonathan Willard Hilkiah Boynton Benoni Boynton and Cap<sup>t</sup> Jofiah Willard be a Committee to Lay out all the Lotts and Lands above faid.
- 5 Voted that when and fo often as any five or more of the Proprietors of the town of Lunenburgh Shall Judge a Proprietors Meetting Necessary and Shall make application to the Proprietors Clerk in Wrighting under there hands for a Meetting feting fourth the occation thereof Which Proprietors Clerk is hereby Impowered to grant a warrant under his hand and feale for the Calling of fuch

meetting accordingly Causeing the same to be posted up in Writing in som publick place or places Within said town Expresing the time and place foreteen Days before the Day appointed for st meetting

Recorded the twenty first Day of January in the year of our Lord one thousand seven hundred and twenty Eight, nine

7 Edward Hartwell Proprietors Clerk

[91] at the request of a sufficient number of the proprietors of the town of Lunenburg in wrighting from under there hands

feal

These are in his Majesties Name to Warn
the Proprietors of the Town of Lunenburgh to
Convene at the house of Enfign Jonathan Willard in faid Lunenburg on thirds day the thirty

first Day of this Instant october at Nine of the Clock in the forenoon then and there to Elect and Depute a Commitee to Makup a Book of Records for the Proprietors of the Town of Lunenburgh and also to Make Satisfaction to the above Named Jonathan Willard for fom of his Land which is now Laid out for a burying place Dated at Lunenburgh october the fixteenth annoque Domini 1728.

Edw<sup>d</sup> Hartwell Proprietors Clerk

At a Meetting Legally Warned the Proprietors of the Town of Lunenburgh Being Meett at the House of Ensign Jonathan Willard in said Town on the thirty first Day of october Annoque Domini. 1728

- 1 Made Choife of Cap<sup>t</sup> Josiah Willard for a Moderator for the Government of faid Meetting . . . .
- 2 Voted that Cap<sup>t</sup> Josiah Willard be the first Committee man to Make up a Book of Records for town of Lunenburgh
- 3 Voted that Edward Hartwell be the fecond Committee man to Make up a Book of Records for  $y^{\rm c}$  Town of Lunenburgh
- 4 Voted Benoni Boynton be the third Committee man to make up a Book of Records for the Town of Lunenburgh
- 5 Voted Hilkiah Boynton be the fourth Committee man to make up a Book of Records for the Town of Lunenburgh
- 6 Voted that Jonathan Willard be the fifth Committee man to mak up a Book of Records for  $y^e$  Town of Lunenburgh
- 7 Voted that Jofhua Hutchens, be the fixth Committee man to Make up a Book of Records for the Town of Lunenburgh
- 8 Voted that Nathan Heywood be the feventh Committee man to make up a Book of Records for the town of Lunenburgh

Josiah Willard Moderator

Recorded the twenty first Day of January in the year of our Lord one thousand seven hundred and twenty Eight: nine

#### P Edward Hartwell Clerk

- [92] To the Proprietors of the town of Lunenburg Greeting. These are In His Majesties Name to Warn you to Convene at the House of Enf Jonathan Willard in said town on the twentieth Day of this Instant February at nine of the Clock in the fore noon then and there to act on the several perticulers Hereafter mentioned
- 1 to agree upon the Granting Such fum or fums of money as fhall be Judged needfull for the Defraying all necessary Charges ariseing Within said propriety, and allso

when fuch fum or fums of money fhall be paid in by faid proprietors

- 2 to Chouse a Collector or Collectors Who shall be Impowered to gether such sum or sums of money as shall be agreed on and Difburst the same as he or they shall be ordered by said proprietors
- 3 to agree to Lay out a third Division of Land and also how many acres shall be in a third Division and also how and and In What manner we shall proceed in Laying out the said third Division. and When We shall Begin to Lay out said third Division of Land . .
- 4 to Chouse a Committee to Lay out faid third Division of Land and that the proprietors Choose so many as they shall think proper and Needfull to be of the Committee. and also What Number of the Committee shall be thought proper to go With the survayer to Lay out the said third Division of Land Each Day
- 5 to agree and Vote to Enfign Jonathan Willard an a Equivilent in Land or money for the Land that is fet apart for a burying place.

Dated at Lunenburg February the  $4^{\rm th}$  anno Domni 1728/9

Edward Hartwell Proprietors clerke

Recorded april the 25<sup>th</sup> Anno Domini 1729 . . . . Edward Hartwell proprietors Clerk

- [93] At a Meetting Legally Warned the Proprietors of the Town of Lunenburg being meet at the house of Ensign Jonathan Willard in said town on thirds Day the twentieth Day sebruary in the year 1728/9
- 1 made Choice of Cap<sup>t</sup> Jofiah Willard for a Moderator for the Government of faid meeting.
- 2 voted that there be Eighty acres of Land at the Leaft Laid out by the Committee that shall be from time to time appointed and Impowered by the proprietors for that purpose Each proprietor of such part of the undevided Land Within the township of Lunenburg as be Longs to or arise upon Each Intire House Lott and so In proportion to him that hath a greate or a Less Interest in such undevided Land and that Each proprietor shall

have His proportion of Land arifeing on House Lott as a fore faid Laid out In one Intire piece in any part of the undevided Land that he shall Defier and Choose where the Land Will allow of it, and Where there is not Land fufficiant to accomodate and fatisfy fuel Proprietor in one place it may be made up in fom other place Where he fliall defier it provided fuch proprietors all Waves make the firs Choice or pitch of fuch Land as he shall Defier as a fore faid. and give the fame in In Wrighting to the Committee to be Impowered to Lav out the same be fore any other perfon. not Withftanding any proprietor Defierous to take up his Proportion of Land adjoyning to his Land allredy Layed out may be perfered and Grtifyed If the Committee Judge it Reafonable, and Where any Land Defiered to Be Layed out fhall not Be In the Judgment of the Committee fo good as the Best Loot regard being had to the scituation as Well as to the Quality of the Land in fuch Cafe fuch proprietor fhall have fo mouch more Laid out then the proportion a fore faid as fhall make the fame Equel in vallue to the best in the Judgement of the Committee not Exceeding fixfcore for Eighty aeres . .

alfo voted that no preferance be given to the first Choice to be given in as a fore faid before the third day of march next at fix of the Clock in the after noon and that Where two or more of the Proprietors before the faid third Day of march next at fix of the Clock in the afternoon fhall give in there respective pitches or Choice of one and the same pice of Land Preferance shall be given to such proprietor that shall obtain that priviLege by Lott to be made and Drawn by the appointment of the Committee for that purpose

 $[93^2]$  also voted that the Land aboute the Claypit be refearved to the proprietors use and not Laid out to any perticular person

alfo Voted that Cap<sup>t</sup> Jofiah Willard Live<sup>t</sup> Edward Hartwell Benoni Boynton Hilkiah boynton Jonathan Willard Jofhua Hutchens nathan Heywood James Colbern and Ifaac Farnsworth be a Committee fully Impowered With fuch able Survayer as they fhall think fit to Imploy to Lay out every proprietor his proportion of Land in manner as a bove voted and and having Laid out the fame as a fore Said and return aplan of each Lott to the proprietors Clerke figned by any three of the Committee and furvayer and that the Clerke be hereby Impowered and Diricted to Record the fame in the proprietors book.

Jofiah Willard Moderator

Recorded april the 14<sup>th</sup> anno Domini. 1729

\*\*P Edward Hartwell Cler

At the Request of a sufficient number of the proprietors of the township of Lunenburg in Writing from under there hands

feal

These are in his Majesties Name to Warn you to Convene at the publick meeting house in faid town on the first munday of sebruary next at ten of the Clock in the forenoon to the end that being duly meet and formed they may then and there Consider of and act on the several perticulers hereafter mentioned. &c

1 to have the accompts of all futch to whome the proprietors is indebted for any manner of Sarvice by any person or persons for the said propriety don and performed, and accept of and allow the same so far as they fhall think Juft and Reafonable and order the payment thereof accordingly and agree upon the Granting and Raiseing of money and affelling the proprietors for that purpose or to a gree upon and ordering the Granting or felling of fuch parts and proportions of the said Common and undevided Land to fuch perfons as Shall appeare to buy the fame as fhall be fufficiant to defray the proprietors Charges and make payment of the money that shall be found due from the proprietors as a fore fd and order the putting the fame upon record or passing other tittles thereof in such a way and manner as they shall Judge most Convenant and also Choose and Impower proper perfons for any of the purpoffes a fore. fd as they may think proper.

also to agree upon and ordering the Laying out of such apart of the Common and undevided Land in said

town as fhall be sufficient to fatiffy the feveral owners of the Lotts of Land where the town Ways have ben all redey Laid out by the felectmen of Lunenburg and fhall be accepted and approved of By the town for the Damage they may fuftain by fuch wayes being Laid through there Lands as a fore fit and Choose and Impower proper persons to Lay out the same and Entittle such persons to such proportions of Land accordingly Dated at Lunenburg January the 16 anno Domini. 1729/30

7 Edward Hartwell proprietors Cler

Recorded march ye 28th anno. Domini. 1730. † Edward Hartwell Cler

[94] At a meeting Legally Warned the Proprietors of the Common and undevided Lands Within the townfhip of Lunenburg being meet at the publick meeting house in faid town on munday the second Day of sebruary anno Domini 1729/30 they proceeded to bring in there votes for the Choice of a moderator for the Government of said meeting Which being Examined it appeared that Liue<sup>t</sup> Edward Hartwell was Chosen by a major part of the votes

Wated that IIIII-i-1. Deserted to 11 11

1	Voted that Hilkiah Boynton be allowed the			
	fum of	4	13	5
2	Voted that Joshua Hutchens be allowed the			
	fum of	3	4	0
3	Voted that Capt Josiah Willard be allowed the			
	fum of	31	6	1
4	Voted that Ephraim Wetherbe be allowed the			
	fum of	1	12	0
5	Voted that Livt Edward Hartwell be allowed			
	ye fum of	8	10	<b>0</b>
6	Voted that Nathan Heywood be allowed the			
	fum of	2	15	O
7	Voted that Samuell Page be allowed the fum			
	of	0	10	<b>0</b>
8	Voted that Benoni Boynton be allowed the			
_	fum of	1	5	0
9	Voted that Isaac Farnsworth be allowed the			
	fum of	О	14	0

10	Voted that James Jewell be allowed the fum			
	of	0	18	Ó
11	Voted that Jonathan Willard be allowed the			
	fum of	3	00	0
	for the Land that is Laid out for a burying			
	place it being the faid willards Land			
12	Voted that Joseph Wilder Esqr be allowed the			
	fum of	1	00	0
13	Voted that John Heywood be allowed the			
	fum of	O	6	0
14	Voted that Noah Dodge be allowed the fum			
	of	0	4	0
15	Voted that Ephraim Pearce be allowed ye			
	fum of	0	5	0
16	Voted that Jonas Houghton Jonathan Hough-			
	ton and Ebenezer Wilder be allowed the			
	fum of	20	0	0
		80	2	6

alfo Voted and Granted fuch a quantity of the Common and undevided Land Within the township of Lunenburg as shall be sufficient to satisfy for the Desiraying of all the proprietors Charge as a bove voted

also Voted and Granted to Benjamin Goodridge three hundred acres of Land to be Laid out after the tenth Day of april next Insuing the Date hereof in the undevided Land Within the township of Lunenburg in one piece Where the said Goodridge shall Chouse it. be Laid out by a Committee Choosen to Lay out the same who shall signe a plan thereof in order to have the above said Land recorded in the proprietors book and the proprietors Clerke is hereby ordered and Diricted to record the same

alfo Voted and Choofe Cap<sup>t</sup> Jofiah Willard Liu<sup>t</sup> Edward Hartwell and Ifaac Farnfworth a Committee fully Impowered to Lay out the Land above voted and Granted to the above faid Goodridge . . .

[95] also Voted and Granted to Lay out an Equivelent in the Common and undevided Land Within the

town fhip of Lunenburg to fatiffy the feveral owners of the Lotts of Land Where the town ways have been all-redy Laid out by the felectmen of Lunenburg a fore faid and accepted and allowed by the faid town, for the Damage they shall fusitain by such ways being Laid through there Land as afore so and that Capt Josiah Willard Livet Edward Hartwell and En Jonathan Willard be a Committee sully Impowered to Lay out the above said Land and signe the several plans thereof and Return them to the proprietors Clerk who is hereby ordered and Directed to record the same in the proprietors Book &c

Edward Hartwell moderator

Recorded march the 27<sup>th</sup> anno Domini 1730.

P Edward Hartwell Cler

[96] At the Request of a sufficient number of the Proprietors of the township of Lunenburg in Writing from under there hand &c To the proprietors &c.

These are In his Majesties Name to Warn you to meete at the House of Capt Josiah Willard in Lunenburg afore fd on the fecond tufeday of may next at ELeven of the Clock in the fore noon to the end being meet and duly formed they may then and there if the fee Caufe to order the Measuring off and Recording in the proprietors book of Records that Quantity or proportion of Land which by the proprietors afore faid hath ben Given or pretented to be voted or given to the Committee appointed by the General Court to bring forward the fettlement and Grant out Lots in the faid town for there Good fervice in that affair or otherwise to Choose and Impower men for that purpose and Give them fuch Dirictions and Instructions for there proceeding therein as shall then be thought Reafonable

also to here the account of Mr Samuell Jones of What the proprietors are Indebted to him and order payment thereof in such a way and manner as they shall think proper

also to agree upon and order the Devideing and Laying out of the Common and undevided Land in said town

that fhall Remain after the former Divisions are Compleated and Choose and Impower persons for that porpuse and vote them such powers and Dirictions as they shall think proper.

Edward Hartwell proprietors Cler

Dated at Lunenburg April the 23d 1731. Recorded april the 7th anno Domini 1732 pr Edward Hartwell Cler

- [97] At a meeting Legally Warned the proprietors of the Common and undevided Lands Within the town of Lunenburg being meet at the house of Cap<sup>t</sup> Josiah Willard Within the town afore said on the Eleventh of may anno Domini. 1731. &c
- 1 voted and Choofe Capt Jofiah Willard moderator for the Government of faid meeting &e
- 2 Voted and Granted to the Honer. William Tayler Coll. famuell Thaxter Coll Franis Fullam Esqr and Capt John fhiple Eight hundred acres of Land in the fow weft Corner of faid townfhip all in one Intire peace as a Gratuity for there former Good fervice purfuant to a former vote made at Groton march. 16th 1725/6
- 3 voted and ordered that the proprietors a bove faid Measur off the Eight hundred acres of Land in the fouth west Corner of faid township as a bove said and that the said Eight hundred acres be recorded in the proprietors book of Records
- 4 voted and Choose Capt Josiah Willard Liuet Edward Hartwell Ensign Jonathan Willard Ephraim pearce James Jewell Ephraim Wetherbee & Isaac farnsworth a Committee fully Impowered to Lay out the Eight hundred acres as above said and sign the plan and Deliver the same to the proprietors Clerke to be recorded
- 5 voted and Choofe Nathan Heywood furvayer to Lay out the above faid Eight hundred acres of Land
- 6 voted that the faid meeting be adjourned to the 26 Day of this Inftant may at Eight of the Clock in the forenoon and to meet at the house a fore faid then and

there to Confider on the following articles and act on the fame if they see Cause &c.

may the 26. 1731. the proprietors a fore fa being meet upon adjournment at the house of Capt Josiah Willard as afore. fd

then voted Granted and ordered the Eight hundred acres above mentioned be made up one thousand acres and that mr Benja Whitemore be Intitled to two hundred acres of the faid thousand and haveing an equel proportion with the other four Gent m above mentioned and that ye thousand acres be Laid out all in one intire peace as above faid and that the tow hundred acres a fore. fa be granted to the faid mr Whitemore as a gratuity for his former good fervice perfuant to a former vote made at Groton march the, 16, 1725/6

also voted that mr famuell Jones be paid By this propriety the fum of £22=09-0.

alfo voted that one hundred acres of Land adjoyning to the northerly fide of ve 1000 acres Granted to ve General Courts Committee be fold to the highest bider to pay to m<sup>r</sup> famuel Jones £22=9-0 and the over plus if any there be for the use of ve propriety. — — —

Josiah Willard Moderator

Recorded April the 7th anno Domini. 1732

7 Edward Hartwell Cler

[98] At the Request of a suffician number of the Proprietors of the Township of Lunenburg In Wrighting from under there hands &e

These are In his Majesties Name to Warn the Proprietors of of Lunenburg In the County feal

of Worcester to Conven at the House of Josiah Willard Esgr In Lunenburg a fore faid on the fecond thirdsday of November next at Eight of the Clock

In the fore noon to the end that being meet and Duly formed they may Elect and Impower fom fit perfon or perfons to purches of Mr Zahariah fitch of Boston two farms Lying and Being in Lunenburg a fore faid one of which belonged to Nathaniel Walker and the other was Granted to Francis adames or of fuch other perfon or

perfons as have power to Dispose of the fame and to take deeds of Relefe or other proper Convayances of faid farms to the proprietors a fore faid or to fuch perticuler perfon or perfons as are In the possession of faid farms or either of them by virtue of any Grants of said proprietors or Record in the proprietors Book &c and to give in Exchange therefor all or any part of the Land Lately Granted by the General Court to the faid proprietors for the End a fore faid or any other Land belonging to faid proprietors what so ever and give Execute and pass sufficient Convayances thereof and to Give the person or persons so Choosen such Instructions and Diriction and power for his proceeding therein as to them shall be thought proper

also to agree upon and Order the Deviding and Laying out all or any part of the Common Land in Lunenburg a fore said to and amoungst the proprietors a fore said according to their Respective Intereasts therein and to Chouse and Impower proper persons as a Committee to Divide and Lay out the same In such Way and manner as then shall be agreed on

Dated at Lunenburg October the  $27^{th}_{\div}$  1731 Proprietors Clerk

Recorded January the 17th 1731/2

P Edward Hartwell Clerk

[99] At a Meeting Legally Warned the proprietors of Lunenburg in the County of Worcefter being assembled at the house of Josiah Willard Esqr in Lunenburg a fore faid on the Eleventh Day of november anno Domini 1731

first Voted and Choofe Josiah Willard Esqr Moderator for the Government of state meeting & also Voted and Choofe L Edward Hartwell and Josiah Willard Esqr or either of them a Committee fully Impowered to purches of mr Zachariah fitch of Boston two farms Lying and being in Lunenburg a fore faid the one of which belonged to nathaniel Walker and the other was Granted to frances adames or of such other person or persons as have power to dispose of state and take deeds of Relese or other proper Convayances of said farms to the proprietors

a fore  $f^a$  or to such perticular person or persons as are In the possession of Said farms or either of them by virtue of any Grants of said proprietors or Records in the proprietors Book &c ---

also Voted and Given In Exchenge three hundred acres of the Common and undevided Land in Lunenburg a fore faid unto such person or persons as have power to dispose of the said adames farm as a fore said and the Committee a bove said are hereby Impowered and Diricted and Authorized to make, sign and Execute in due form of Law a deed of Convayance of the said three hundred acres of Land as a bove said unto such person or persons as have power to Dispose of adames farm as a sove said unto the proprietors use as before mentioned or to such perticular person or persons as are in the possession of said sam or either of them as a bove said &c. . .

also voted that the said meeting be adjourned to the first Munday of December next to meet at the House of Josiah Willard Esqr in Lunenburgh a fore said at Eight of the Clock in the fore noon.

### Lunenburg December the: 6. 1731

the proprietors a fore faid being meet upon adjournment at the house of Josiah Willard Willard in Lunenburg Esqr. and further adjourned to to the first munday of January next to meet at the house of Josiah Willard a bove said at Eight of the Clock in the forenoon.

#### January the third. 1731/2.

the proprietors of a bove faid being assembled at the house of Josiah Willard a bove faid on the 3d of January 17312 and further adjourned to fixth day of January Current to meet at the house of Josiah Willard Esqr at one of the Clock in the afternoon

#### January the 6th 1731/2

the proprietors being assembled at the house of Josiah Willard Esqr in Lunenburg on the 6th day of January anno Domini. 1731/2 Whereas Lt Edward Hartwell &

Jofiah Willard Esqr the Committee Choofen by the proprietors of Lunenburg a fore faid at the opening this meeting November 11<sup>th</sup> 1731. to purches of m<sup>r</sup> Zachariah Fitch of Boston two farms Lying and being in Lunenburg a fore faid one of Which belonged to Nathaniel Walker and the other was Granted to francis adames or of fuch other perfon or perfons as have power to dispose of the faid farms and to take deeds of Relefe or other proper Convayances of faid farms to the proprietors a fore faid &c. have purchefed the farm Called Walkers farm a fore faid of M<sup>r</sup> Zachariah Fitch for one hundred and two pounds money and have Taken a

Deed

[100] Deed thereof to themselves their Heirs and assigns for ever as will appeare by said Deed by sorce of Which they are become seized of said tract of Land and Declare they are Willing to accept of that sour hundred Acres of Land Lately Granted by the Greate and General Court in on or about the month of October Last to the proprietors of Lunenburg to enable them to perfect an agreement With the heirs of James Kibby or others Concerning said farms In Exchange for Walkers farm as a bove said therefore

Voted that the faid four hundred acres of Land and Every part thereof be and hereby is Granted unto the faid Edward Hartwell and Jofiah Willard their heirs and assigns for ever in Exchange for the faid farm Called Walkers farm and that Deacon Ephraim Pearce and Mr Benja. Goodridge be a Committee Authorifed and fully Impowered in the name and behalf of the proprietors a fore faid to Execute and pass a good deed or proper and sufficient Convayance in Due form of Law of all the the four Hundred Acres of Land Granted to the proprietors of Lunenburg as a fore said, unto the said Josiah Willard Esqr and Edward Hartwell their heirs and assigns forever Josiah Willard Moderator

Recorded January the 18<sup>th</sup> anno Domini, 1731/2 p<sup>r</sup> Edward Hartwell Clerk [101] At the Request of a fufficiant number of the proprietors of the Common and undevided Land Within the township of Lunenburg in Wrighting under there hands

These are In his Majesties Name to Warn you to Convene and meet at the House of Capt Josiah Willard in Lunenburg a fore said on the second Wednesday of april next at ten of the Clock in the forenoon then and there If they see Cause to vote and a gree upon the Deviding and Laying out of all or any part of the Common and undevided Land in said town to and amongst the proprietors thereof accordingly to there several Interest therein in such a way and manner as they shall think Convenant, and to Chouse and Impower proper persons as a Committee to Lay out the Land accordingly or transact any affair Relaiting thereunto and Give them and the proprietors Clerk such Directions and Instructions Reaiting to the premises as may be thought proper

Dated at Lunenburg march the 19<sup>th</sup> anno Domini. 1729/30

P Edward Hartwell Cler

Recorded april the 18th anno Domini 1730.

7 Edward Hartwell Cler

[102] At a Meeting Legally Warned the Proprietors of the Common and undevided Land Within the township of Lunenburg being meet at the House of Capt Josiah Willard in Lunenburg a fore said on Wednesday the 8 day of april anno Domini. 1730. & they proceeded to bring in there votes for the Choice of a moderator and Josiah Willard was Choosen &c

Voted that there be Eighty acres of Land Laid out at the Leaft by the Committee that fhall from time to time be appointed and Impowered by the proprietors for that purpose Each proprietor of fuch part of the undevided Land Within the townfhip of Lunenburg as belongs to or arifes upon each Intire house Lott and so Improportion to him that hath a greater or a Less Interest in such unde-

vided Land and that each proprietor shall have his proportion of Land ariseing from house Lott as afore. It Laid out in one Intire piece in any of the undevided Land that he fhall Chouse where the Land Will allow of It and Where there is not Land sufficient to accomodate and satiffy such proprietor in one place it may be made up in fom other place Where he fhall defier and Chouse it. provided all waves fuch proprietor make the first Choice or pitch of fuch Land that he shall Defier as a fore of and Give the fame in in writing to the Committee to be Impowered to Lav out the fame or to the proprietors Clerke who shall enter the pitches as they are Given in not withftanding if any proprietor be defierous to take up his proportion of Land adjovning to his Land all redy Laid out may be perfered and Grattifyed If the Committee Judge it Reafonable and Where the Land Defiered to be Laid out be in the Judgement of the Committee not fo good as the best Lotts regard being had to the scituation as Weell as to the Quality of the Land in fuch Cafe the Committee fhall have power and are Directed to Lay out to fuch proprietor fo mouch more Land then the proportion a fore faid as shall make the same equel in vallue to the Best in the Judgment of the Committee not Exceeding twenty acres. nevertheLefs no preferance shall be given to the first Choice to be give in as a fore faid before the first day of may next Infuing at ten a Clock in the forenoon and that Where two or more of the proprietors Before the first Day of May as a fore faid fhall Give in there Respective pitches or Choice of one and the same piece of Land preserance shall be given perticuler proprietor that fhall obtain that priviledge by Lott [103] to be made and drawn by the appointment of the Committee for that purpors.

alfo Voted the Several proprietors in the Common Land to be devided as a fore faid who shall enterfear in there pitches attend the Committee at the house of Capt Josiah Willard in Lunenburg on the fifth Day of may next at one of the Clock in the after noon and forthwith Determine to Whome preferance shall be given by the Drawing of Lotts for that purpose as before voted and If any

perfons neglect to appeare or draw his Lott as above faid the Committee are to give preference to fuch as fhall then appear any thing before voted to the Contrary not Withftanding

also Voted that Capt Josiah Willard Liuet Edward Hartwell En Jonathan Willard Ephraim pearce and James Jewell or any three of them be a Committee With such able survayer as they shall think sitt to Imploy to Lay out every proprietor his proportion of Land in manner as above Voted and haveing Laid out the same as a fore said return a plan of Each Lott to the proprietors Clerk signed by any three of the Committee and the survayer and that the Clerke be hereby Impowered and Directed to Record the same in the proprietors Book

Josiah Willard moderator

Recorded april the 18th 1730.

P Edward Hartwell Cler

#### [104] Woreefter ss

To the Proprietors of the Common and undevided Land Within the Township of Lunenburg in the County of Worcester Greeting.

at the Request of a sufficient Number of the proprietors of the proprietors of the Common and undevided in the township of Lunenburg afore said.

These are therefore to Notify and Warn you to Convene and meet at the House of Capt Jonathan Hubburd in Lunenburg afore said on the third mon=day of August next at three of the Clock in the after noon to the end that being duly meet and formed they may then and there act on the several perticulers hereafter mentioned viz

first To Repeal a former vote of the faid proprietors viz Voted that one hundred acres of Land adjoyning to the northerly fide of the thousand acres of Land granted to the General Court Committee to be fold to the highest bider to pay  $m^r$  sam!! Jones the sum of £22=09=&c.

alfo to order the Granting or felling of fuch part and proportion of the Common and undevided Land afore faid unto fuch perfon or perfons as fhall appear to By the fame as fhall be fufficiant to pay m. Sam. Jones the fum of £22 09 00 and to Defray the proprietors Charges and make payment of the money that fhall be found due from the proprietors afore Said and order the puting the fame upon Record or passing other titles in such way and manner as they may think proper and Conveniant and also Choose and Impower proper persons for any of the said purporses afore said as they think proper

also to agree upon and order the Measuring of all the Common and undevided Land in faid township and Lay out the same to Each proprietor their full proportion as is all redy Granted and take an accompt of the Remaining part of the said Common and undevided Land afore said and Devide the same to Each proprietor as they shall Judge most proper and Conveniant. Dated at Lunenburg July the 30th 1734

Edward Hartwell proprietors Clerk

Recorded January the the 11<sup>th</sup> 1734 7 Edward Hartwell proprietors Clerk

[105] at a Meeting Legally Warned The proprietors of the Common and undevided Land Within the Townfhip of Lunenburg being assembled at the house of Capt Jonathan Hubburd in Lunenburg afore said on the 19th Day august anno Domini. 1734

first Voted and Chouse Collo Josiah Willard Esq. Moderator for the Government of Said Meeting

 $2^{\rm ly}$  Reconfidered a former Vote of the proprietors made may the  $26^{\rm th}$  1731 viz that one hundred acres of Land adjoyning to the Northerly fide of  $y^e$  thousand acres Granted to the General Courts Committee be fold to the highest Bider to pay  $m^r$  sam Jones the sum of . . £22 09 00 and the over plus if any there be for the use of the proprity afore said

also voted that the before Recited vote and all and every the Clauses therein Contained shall from henceforth be Repealed and Revoked and are hereby Repealed and utterly made void for ever

alfo Voted and Granted to Collo Jofiah Willard his Heirs and assigns for ever fifty acres of Land to be Laved out in the Common and undevided Land Within the Township of Lunenburg afore, sd Where he shall Choose it for and in Consideration of his paying to mr famil Jones afore.sd the fum of which is due and owing from the propriety to faid Jones

alfo Voted and Granted to Edward Hartwell Esqr his Heirs and assigns for ever twenty five acres of Land to be Laved out in Common and undevided Land within the Township of Lunenburg afore faid where he shall Choose it for and in Confideration of his paving to mr famil Iones afore faid the fum of . . . . £5 = 12 3. which is due and owing from the faid proprietyors to the faid fam<sup>11</sup> Iones

alfo Voted and Granted to Liv! Jonathan Willard His Heirs and assigns forever twenty five acres of Land to be Laid out in the Common and undevided Land Within the township of Lunenburg afore faid Where he shall Choose it for and in Confideration of his paving to mr famil Jone a fore faid the fum of  $\dots \dots \dots$  £5-12-3 which is due and owing from the proprietors afore fd to the faid fam<sup>11</sup> Iones . . . . . .

alfo Voted that Jofiah Willard Edward Hartwell Esgr.s Livt Ionathan Willard Enfign Ephraim Wetherbe and Dea Ephraim pearce be a Committee fully Impowered with an able furvaver as they shall Choose to Lay out all the Lands above Granted and Return plans of ve fame by them figued and Delivered to the proprietors Clerk Who is hereby Directed to Record the fame

alfo voted that all ve Common and undevided Land within the Township of Lunenburg be measured and Laved out to Each proprietor his full proportion as is all redy Granted and take an accompt of the Remaining part of the faid Common and undevided Land aforeSaid and Devide the Same to Each proprietor as they fhall Judge most proper and conveniant the Charges of the furvey to be paid by the propriety either in money or Land. also voted that Johah Willard Edward Hartwell Esgr.s. and Liv<sup>t</sup> Jonathan Willard be a Committee fully Impowered with fuch able furvayer as they shall Choose to Lay out and measure the Land a bove said and Return the several plans thereof to the proprietors Clerk who is hereby Diricted to Record the same

Josiah Willard moderator

Recorded the 11<sup>th</sup> Day of January annoque Domini. 1734

Edward Hartwell Proprietors Clerk

[106] Lunenburg october the 17th 1734

Received of Col! Josiah Willard the sum of twenty three pounds being in sull of what was Due to me from the Committee and the proprietors of the Town afore said for service Done for them In surveying of Land and other wise

Received P Samuell Jones

figned In prefence of Jonathan Hubburg David ftearns

Recorded march the 13th 1740.

P Edward Hartwell proprietors Clerk

of which twenty three pounds paid to the above faid famuell Jones five pounds fifteen fhillings of which money was paid by Edward Hartwell which entitled him to the the twenty five acres as on the other fide of this Lefe and also five pounds fifteen fhillings paid by Jonathan Willard to Entitle him to the twenty five acres as on the other side the five pounds fifteen fhillings paid by the faid Hartwell and the faid Jonathan Willard to the above named Col? Jofiah Willard which he paid to the above faid famuell Jones together with a Eleven pounds ten fhillings of his own money which makes up the twenty three pounds paid as by the Recept above faid which m. Jones would have or he would not Difcharg the proprietors

Entered and Recorded

7 Edward Hartwell proprietors Clark

Worcester is may the 29, 1772, at the Request of a sufficient number of the proprietors of the Common and undevided Land that belongs to the Proprietors of the Town of Lunenburg to me directed Greeting

these are therefore In His majesties Name to notify and warn you the said Proprietors to Conven and meet at the House of Lit Phinehas Hutchings in Lunenburg afore said on the sisteenth day of June next at three of the Clock in the after noon then and there being duly meet and formed.

first to Choose a Committee to Lay out all the Common and undevided Land that belongs to the proprietors afore said agreeable to a Vote of the said Proprietors at a Legal meeting January the eleventh day 1734. as may more fully appear upon Record.

21y to Choose a proprietors Clerk if they see Cause Edward Hartwell Proprietors Clerk

Recorded June the 16th 1772.

by Edward Hartwell proprietors Clerk

[107] at a meeting Legally Warned the proprietors of the Common and undevided Land that belongs to the Proprietors of the town of Lunenburg being affembled at the House of Liv<sup>t</sup> Phinehas Hutchings in Lunenburg afore faid on the fifteenth day June A: D. 1772

first voted and Choose Phillip Goodridge moderator for the government of said meeting.

2<sup>ly</sup> voted that all the Common and undevided Land that belongs to the proprietors afore faid be measured and Laid out to each proprietor his full proportion as is all redy granted and also take an account of the remainder part of the Common and undevided Land afore faid and devide the same to each proprietor in such way and manner as the Committee that shall be appointed to measur and devide the said Common shall Judge most proper and Convenant, and also that the Charge of the surveying and Laying out the said Common shall be paid by the said proprietors either in money or Land and also that any three of the Committee that shall hereafter be

Choosen to do the service afore faid with such able survayer as they shall Choose be fully Impowered to measur and Lay out the Land afore said and return the several plans thereof to the proprietors Clerk who is directed to record the same

3<sup>ly</sup> voted Edward Hartwell Benjamin Goodridge Esq<sup>rs</sup> Phillip Goodridge Eleazer Houghton Paul wetherbee Charls white John White John Hill Nathan Heywood Ephraim Pearce David Goodridge and Ephraim Wetherbee be a Committee fully Impowered with fuch able furvayer as they shall Choose to do the a bove said service

4<sup>ly</sup> voted and Choose Joseph Hartwell Proprietors Clerk

Phillip Goodridge moderator

Recorded June the 16: 1772.

pr. Edward Hartwell proprietors Clerk

at a Legal meeting of the proprietors of the Town of Lunenburg assembled at the House of Col! Abijah stearnes in Lunenburg march the ninth day anno domini. 1779, to act on the following articles

first voted and Chofe Liut Phillip Goodridge moderator to Govern faid meeting

2<sup>ly</sup> voted to difmifs the old Committee formerly Chofen to Lay out the Common and undevided Land within the Bounds of the Township origanally Granted to the proprietors of Lunenburg.

3<sup>ly</sup> voted to Chuse seven men to be a Committee to a Certain and Lay out all the Common and undevided Lands within the Bounds of the Township origanally Granted to the origanal proprietors of said Lunenburg.

4<sup>ly</sup> Voted and Mef<sup>r</sup> Phillip Goodridge Aaron Willard Charls White Benjamin Redington Benjamin Goodridge Ephraim Wetherbee and Eleazer Houghton Ju<sup>r</sup> to be a Committee for to perform the fervice afore faid

5<sup>ly</sup> voted that the Committee afore faid be paid for their faid fervice either in money or Land as the proprietors fhall Chufe

6ly voted that any three of the Committee afore faid with fuch able furvayer as they fhall Chufe fhall be fully

Impowered to Lay out the Lands and do the Bufiness afore faid

Phillip Goodridge moderator Recorded march the 15<sup>th</sup> day anno Domini. 1779 Edward Hartwell proprietors Clerk

[108] Worcefter fs.

at the Request of a sufficient Number of the proprietors of the Common and undevided Land that belongs to the proprietors of the Town of Lunenburg to me directed in writing under their hands Requesting that I would warn a proprietors meeting as foon as may be that all the Common Land belonging to the faid proprietors may be measured and Laid out and proceeded with agreeable to votes of the faid proprietors at a Legal meeting January the Eleventh 1734, and also at a meeting of the said proprietors June the 15th 1772, and whereas fome of the perfons Choofen to do the above faid fervice at the faid meeting are now Dead and others unable to do the afore faid fervice and that the fervice may be done and performed in all perticulars as fet forth and voted at both the above faid meetings the Request is that an addition be made to the former Committees or that the former or that the former Committees be dismist and a new Committee Choosen to do the service afore said as soon as may be.

feal

These are therefore in the Name of the Government and People of the Massachusets Bay to notify and warn you the above said proprietors to meet at the House of Col? Abijah stearnes in said Lunenburg on the second tuesday of march next at two of the Clock in the after noon then and there being duly meet and formed to act on the perticuler articals hereafter mentioned

first to Chouse a moderator for the Government of said meeting

2<sup>ly</sup> to make an addition to the former Committee or difmifs the former Committee and Chufe a new Committee to do the above faid fervice as has been all Ready voted at the above faid meetings 3<sup>ly</sup> and the Committee to be paid for their fervice as voted at the afore faid meeting either in money or Land.

4<sup>ly</sup> that any three of the faid Committee with fuch able furvayer as they shall Chouse be fully impowered to do the faid service

Given under my hand and feal at Lunenburg this 11<sup>th</sup> day of february 1779

Edward Hartwell proprietors Clerk

Recorded March the 15<sup>th</sup> anno Domini. 1779 Edward Hartwell proprietors Clerk

at the Request of a sufficient number of the proprietors of the Common Land that belongs to the proprietors of the Town of Lunenburg to me directed in writing under their hands Requesting that I would warn a proprietors meetting as soon as may be to see if the proprietors will act on the articulers hereafter mentioned.

feal

feal

feal

These are therefore in the name of the state of the massachusets Bay to notify and warn you the said proprietors to meet at the House of Col? Abijah stearnes in said Lunenburg on monday the tenth day may next at sour of the Clock in the afternoon then and there being duly meet and formed to act on the articales hereafter mentioned

1 to Chufe a Treasurer

ly2 Chuse a Committee to make inquirey into the trespasses don on the said proprietors Common Land and to give the said Committee such Instructions as shall be thought proper

Given under my hand and feal at Luneuburg this 24 day of April 1779

Edward Hartwell proprietors Clark

Recorded July the 6th 1780

Edward Hartwell proprietors Clark

[109] at a meeting Legally Warned the proprietors of the Common Land that belongs to the proprietors of the town of Lunenburg being assembled at the House of

Col? Abijah ftearnes in faid Lunenburg on the 10th day of may. 1779 being duly meet and formed

1 voted and Chouse Livet Phillip Goodridge moderator for the Government of said meeting it was moved to Chouse a treasurer and pased in the negative

2<sup>ly</sup> voted to Chuse a Committee of three to prosecute all trespasses done on the proprietors Common Land a fore faid Namely Benjamin Redington Col. Aaron Willard and Benjamin Goodridge also voted that the faid Committee have full power to settle with such trespassers as are willing to pay so much as in the Judgment of the faid Committee is a full Consideration for their trespass and all that Resuse so to settle with the said Committee the faid Committee is hereby fully Impowered to prosecute all such trespassers according to the Rules of Law

Recorded July the 6th 1780

Edward Hartwell proprietors Clerk

Worcefter fs

feal

At the Request of a Sufficient Number of the Proprietors of the Town of Lunenburg to me Directed under their hands in writing Desireing I would give my Warrent for Calling a pro-

prietors meeting to act on the articles hereafter mentioned These are therefore in the Name of the government and People of the State of the Massachusetts Bay to Notifie & warn you the said proprietors to meet at the Dwelling House of Mr Philip goodridge in said Lunenburg inholder on the Twelveth Day of April next at Two of the Clock in the afternoon then and there being met and duly formed to act on the Several articles hereafter mentioned

1st to chuse a moderator to govern said meeting

2<sup>Ly</sup> To see if the proprietors will sell so much of their Land as will pay the Debts Due from faid Proprietors

3<sup>ly</sup> To Chufe a Treafurer and Receive accompts that are Due to Perfons that have Done Service for Said Proprietors

41y To See if the Proprietors will chuse a Committe to Settle accomps with those that have done Service or Shall Do Service for Said Proprietors and give orders on the Treasurer for the payment of the Same. 5<sup>ly</sup> To chuse a committe to Lay out So much of the Common Land as to make up what is wanting in the Ministerial Lott and School Lott

6<sup>ly</sup> To See if the Proprietors will chuse a Committe to Sell the Remainder of the said Common and undevided Lands or make Devisions of the Same as Soon as the Quantity of Said Lands are known or Relative thereto as they Shall think fit

Given under my hand and Seal this Twenty Seventh Day of march Annoque Domini. 1780

At a Meeting Legally warned the Proprietors of the Common and undevided Land that belongs to the Proprietors of the Town of Lunenburg being met at the house of Leut Philip goodridge in Lunenburg on the Twelveth Day of April 1780

1st Voted & Chofe Leut Phillip goodridge Moderator to gover said meeting

Voted that the 2d 3d & 4th articles in the above warrent pass in the Negative

5<sup>ly</sup> Voted to Lay out Seventy one acres of Land to make up what is wanting in the School Land in the Southerly part of Fitchburg at a place Called Toffet Swamp and to make up the Ministerial Land if there is any wanting out of the Common Land adjoining to fd Lot

6th article pased in Negative

Philip goodridge moderator

# THE SECOND PART.

[Folio. 1.] WILLIAM CLARK Esqr of Boston —

Granted to William CLark Esqr fecond 2d division Division number nine Which is Coupled to No 9 House Lott number sourty Eight by the Committee appointed by the greate and General Court Survayed for Mr William Clark Esqr fecond Division number nine the Contents of Which is fourty Seven acres and one Hundred and twelve rod. Begining at a ftake and runing West thirty two degrees north fifty three rod to a ftak there making an Angle and runing North thirty Seven degree East one Hundred and fourty two rod to a stak and Heap of ftones there Making an Angle and runing Eaft thirty two Degrees fouth fifty Eighty rod to a pillar of Stones there making an Angle and runing fouth thirty nine degr West one Hundred and fourty two rod to Where it began Survayed by nathan Heywood november the 10th 1729 and approved of by the Committee viz Josiah Willard Edward Hartwell Jonathan Willard and Nathan Heywood Recorded December the 1st Day in the year of our Lord one thousand Seven Hundred and thirty P Edward Hartwell Clerk

Lunenburgh November the 8th 1729

Claimer by the Committee appointed four Hundred acres of third Division Land ariseing from House Lotts number nineteen number three and number seventy five and part ariseing from his own right. House Lott number fourty Eight. Begining at a black burch tree marked for the north Corner and runing South two Hun-

dred and fourty rod to a pillar of ftones there making an Angle and runing fouth five degr Eaft one Hundred and feventy five rod to a black oak tree there making an Angle and runing Weft five Degrees North three Hundred and twenty rod to a pillar of ftones there making an Angle and runing North thirty Eight degrees and thirty min- Eaft four Hundred and ninety rod to where it began Survayed by Nathan Heywood and approved of by the Committee viz Edward Hartwell Jofiah willard and Nathan Heywood. Recorded November the 19th Day in the year of our Lord one thousand seven and thirty.

7 Edward Hartwell Clerk

Lunenburg January the 15th 1731.

Meadow furvayed for William Clarke Esqr Claimer Lott No 2 meadow Lott No 2: in Cattaconnamoug meadows the Contents is fore acres and 49 rod. begining at a Certain pine tree marked for the most north Eafterly Corner and runing fouth 38 deg West on Land of Eleazer houghton 18 rod to a popler tree there making an Angle and runing fouth 19 deg East on meadow Lott No. 1: 28 rod to a stake there making an angle and runing East 9 degrees North on Land of faid Houghton 25 rod to a ftake there making an Angle and runing North 39 degrees West on meadow Lotts 44 rod to Where it began furvayed by Nathan Heywood and approved of by the Committe viz Jofiah Willard Edward Hartwell Jona Willard and Nathan heywood this meadow Lott belongs to house Lott No 17 Recorded May the 17th anno Domin 1731

Edw Hartwell Clark

Lunenburgh April ye 18th 1729 — — — 3d Division Laid out by the Committee appointed fifty one ares and a half of third division Land to Mr William Clark Esqr arifeing from House Lott fourty Eight — begining at a stake and heap of stones and runing West eleven degrees North one Hundred and thirty rod on a second Division beLonging to the afore said Clark to a pillar of stones there making an Angle

and runing fouth ninety feven rod to apillar of ftones there making an Angle and runing Eaft fix degrees north feventy Eight rod to a fmall maple tree there making an Angle and runing north thirty feven degr Eaft Eighty rod to where It began Survayed by nathan Heywood and approved of by the Committee viz Jofiah Willard Edward Hartwell and Nathan Heywood — Recorded December the first Day. in the year of our Lord one thousand Seven hundred and thirty

P Edward Hartwell Clerk

Lunenburgh December the 7th 1730 -- -

Laid out by the Committee appointed fix
Division

Hundred and fourty acres of third and fourth
division Land to the Hlb. William Clark Esq.

the Rights a rifeing from House Lotts Number five fixteen and Seventeen Begining at a Cartain White ash tree marked for the Northeast Corner and runing West twelve deg north on Land Laid out to Capt Josiah Williard and Collo Brown three Hundred and twenty rod to the West Line of faid town flip there making an Angle and runing fouth twelve deg West on faid line three hundred and twenty rod to a pillar of ftones there making an Angle and runing East twelve deg fouth on Land of Collo Brown three Hundred and twenty rod to a ftak and heap of ftones there making an Angle and runing North twelve deg East on Land of Capt Josiah Willard three Hundred and twenty rod to Where it began furvaved by Nathan Heywood and approved of by the Committee viz Iofiah Willard Edward Hartwell Ionathan Willard and Ephraim Pearce. Recorded December the twenty ninth Day in the year of our Lord one thousand seven hundred and thirty

P Edward Hartwell Clerk

Lunenburg July the 22d 1729.

Laid out by the Committee to the right of William Clark Esq<sup>r</sup> one acre and one hundred and two rod of third Division Land adjoyning to his house Lott bounded as it is Discribed by plan survayed by Nathan heywood

and approved of by the Committee Josiah Willard Nathan Heywood and Edward Hartwell

Recorded May the 7th annoque Domini. 1731 P Edward Hartwell Clerk

## [3] WILLIAM CLARK Esq<sup>r</sup>

fecond No Survayed for William Clark Esq<sup>r</sup> Claimer Division 79 three fecond Divisions No. 79:: No 80: No: 81

Lunenburgh November the 20th 1729 ---

furvay<sup>d</sup> a fecond division No: 79: ariseing from the house Lott No: 54. the Contents of Which is 55 acres and a half, begining at a pillar of stones Erected for the soweast Corner and runing East 11 degrees south 130 rod to a pillar of stones there making an angle and runing North 17 degrees east 65 rod to a pillar of stones there making an Angle and runing West 11 degrees North 141 rod to apillar of stones there making an Angle and runing South 7 Degrees West 65 rod to Where It Began survay<sup>d</sup> By Nathan Heywood and approved of by the Committee viz Josiah Willard Edward Hartwell Jonathan Willard and Nathan heywood. Recorded May the 7th annoque Domini. 1731

P Edward Hartwell Clerk

Lunenburg November the  $20^{th}$  1729--- fecond Division furvayed the second Division No 80 the No --80 Contents of Which is 60 acres belonging to the Ministers Lott No 1 Begining at a pillar of stones Erected for the south East Corner and runing North 17 degrees East 125 rod to a stake there making an Angle and runing West 11 degrees North 82 rod to a pillar of stones there making an Angle and runing south 12 degrees West 123 rod to apillar of stones there making an Angle and runing East 11 degrees south 72 rod to Where it began. survayed by Nathan Heywood and approved of by the Committee viz Josiah Willard Nathan Heywood Edward Hartwell and Jonathan Willard

Recorded May the 7th annoque Domini. 1731.

P Edward Hartwell Clerk

# Lunenburg November the 20th 1731.

feond Division furvayed the second Division No 81 Arise-No --81 ing from house Lott No. 55 the Contents of which is 60 Acres Begining at a pillar of stones at the Northeast Corner and runing West 11 degrees North 80 rod to a pillar of stones there making an angle and runing south 7 degrees West 125 rod to a pillar of stones there making an Angle and runing East 11 degrees south 70 rod to a pillar of stones there making an Angle and runing North 12 deg East 123 rod to Where it began survayed by Nathan Heywood and approved of by the Committee Viz Edward Hartwell Josiah Willard Nathan Heywood and Jonathan Willard. Recorded may the 7th annoque Dommini. 1731

7 Edward Hartwell Clerk

## [4] Lunenburg January the 15th 173031

Meadow Survayed for hlb William Clark Esqr Lott. No. 3 Claimer Meadow Lott. No. 3. in Cattaconamoug meadows Next to the Beaver Dam the Contents of which is, 6 acres.

Begining at Certain pine tree marked for the North Eaft Corner and runing fouth 12 degrees Eaft on upland 16 rod to a ftake there making an Angle and runing fouth 2 degrees Eaft on upland 14 rod to a heap of ftones there making an Angle and runing Weft 9 deg fouth on Land of Eleazer Houghton 39 rod to a ftake there making an Angle and runing North 25 Degrees Eaft on a meadow Lott 44 rod to a pillar of ftones on the upland there making an Angle and runing Eaft 14 degres fouth on the upland 18 rod to Where it began Survayed by Nathan Heywood and approved of by the Committee to Edward Hartwell Jofiah Willard Nathan Heywood and Jonathan Willard

Recorded May the 18<sup>th</sup> annoque Domini. 1731 P Edward Hartwell Clerke

# Lunenburg May ye 27th 1731.

No Survayed for William Clerke Esqr meadow Meadow. 6. Lott No: 6. beLow Cattaconamoug pond the Contents of Which is five acres. Beginning at a Certain pine tree marked for the fouth Corner and Runing East 34 Degrees north on George Wheelers meadow Lott 47 rod there making an Angle and runing West 44 degrees north on Common Land 18 rod — and a half, there making an Angle and Runing West thirty four Degrees fouth partly on Common but Chiefly on Land of John Heywood 38, rod there making an Angle and Runing fouth 31 degrees Eaft on Common upland. 18 rod to Where it began furvayed by Nathan Heywood and approved of by the Committee viz Iofiah Willard Edwd Hartwell Jonathan Willard Nathan Heywood

Recorded September the 3<sup>d</sup> Day anno Domini. 1731. —
Edward Hartwell Clerk

# Lunenburg May the 29th 1731

Survayed for William Clark Esqr Claimer. No Mead meadow Lott Nomber 6 in Lower mulpus in mulpus meadow the Contents of Which is four acres meadows and three quarters. Begining at a ftake and heap of ftones Erected for the north West Corner and runing fouth on the upland 6 rod and a halfe to a ftake there making an angle and runing East 6. Degrees fouth on maddam Willards meadow Lot 85 rod to a ftak there making an Angle and runing north 38 Degrees West by the Brook 18 rod to a stake there making an Angle and Runing West one Degree north on meadow Land 74 rod to where it Began. Survayed By Nathan Heywood and approved of by the Committee viz Josiah Willard Edward Hartwell Jonathan Willard and Nathan heywood — — — Recorded Sept the 3d anno Domini 1731.

Edward Hartwell Clerk

the other Lands of M<sup>r</sup> William Clark Esq<sup>r</sup> are Recorded at page: 25: & 26 forwards on

# [5] Mª Benjamin Prescott of Salem Lunenburgh November 5<sup>th</sup> 1730

Laid out by the Committe appointed one hundred and fixty acres for two fourth Divisions to the Reverend Mr Benjamin prescoott Claimer, ariseing from house Lotts Number ten and Number twenty three in the fouthwesterly part of faid township begining at the norwest Corner of faid Prefeotts third division and runing south fifteen degrees west on faid third Division 160 rod there making an angle and runing Eaft 15 degres west on sd 3d Division fixty fix rod there makeing an Angle and runing fouth fifteen degrees West on Land Laid out to Major prescotts right one hundred and fifty one rod there making an Angle and Runing West fifteen degree north on Common Land one hundred and feventeen rod there making an Angle and runing North fifteen degrees Eaft on Common Land three hundred and aleven rod there making an Angle and runing East fifteen degrees fouth on Common Land to where it began

furvayed by Nathan Heywood and approved of by the Committee viz Edward Hartwell Jonathan Willard and James Jewell

Recorded December the third Day in the year of our Lord one thousand seven hundred and thirty

by me Edward Hartwell --- Clerk

## Lunenburg June the 17th 1730

fecond Survayed for the Rnd mr. Benjamin Pref-Divition cott Claimer 2d Division No 36, the Contents No. 36 of Which is 53 acres Begining at a Stake and heape of ftones Which is the Southerly Corner and runing Weft 31 Degrees 30 minits North 56 rod there making an Angle and runing North 30 Degrees Eaft on Lott No. 35: 152 rod there making an Angle and runing Eaft 31. Degrees 30 minits fouth on the North range of Lotts 56 rod there making an Angle and Runing South 30 Degrees Weft on Lott No 37, 152 rod to Where it Began furvayed by Nathan Heywood and approved of By the Committee viz Jofiah Willard Edward Hartwell Jonathan Willard and Nathan Heywood Recorded march ve 7th 1733/4 7) Edward Hartwell Clerk

# [8] COLL<sup>9</sup> JOSIAH WILLARD Lunenburg November the 14: 1734

Laid out by the Committee appointed fourty nine acres of Land to Colo Ioliah Willard it being part of the Hundred acres of Land he together with Edward Hartwell and Jonathan Willard had granted by faid proprietors of Lunenburg to Inable them to pay Mr famuell Jones what he demanded of the faid proprietors afore faid and also twenty four acres and an half to Jonathan Willard being part of the fame Grant and twenty four acres and an half Contained in this plan Laid to Edward Hartwell for the Damage Done to the third Division he bought of Walter beath by the Town ways going throught the fame and it begins at a Certain Black oak tree Marked for the Corner of faid Jonathan Willards two hundred aeres and runs fouth 34: deg 30: minites West 200 rod to to a white oak tree then it runs Eaft two Degre north two hundred and fixty two rod to a with Hazel then it runs fouth thirty feven Degrees East 54 rod then Weft 12 degree North 133. rod to a maple then north Eight degrees Eaft Eighty fix rod to where it began, furvayed

7 Nathan Heywood furvayer

approved of by the Committee Edward Hartwell Nathan Heywood

Recorded November the 20<sup>th</sup> 1734 Edward Hartwell proprietors Clark

# [9] Cap<sup>T</sup> Josiah Willard of Lunenburgh – — Lunenburgh December 10<sup>th</sup> 1730

Jaid & 4th Laid out by the Committee appointed Division feven hundred Acres of third and fourth Division Land to Capt Josiah Willard Claimer and also fourty acres of Land to make up what is found Wanting in Collo Taylers and Collo Thaxters Lotts on flat hill Here is Contained in this Plan one third Division to house Lott Number fifty five and the fourth Divisions arises from fa House Lott fifty five, and House Lotts Eighty five Eighty fix fifty four fourty fix and thirteen and the above fa

fourty acres maks up the afore fd feven Hundred acres Begining at Certain maple tree marked for the Westerly Corner and Runing north twenty nine deg East on Colonal Browns Land one hundred and Eighty nine rod to a pillar of ftones there making an Angle and runing East twenty nine deg fouth on Land of fd Collo Brown and Land of John Hill three Hundred and feventy five rod to a ftak and heap of ftones in Wheelers and balls Line there making a Angle and Runing fouth thirty two Degrees West on faid Line seventy five rod to a Black Burch tree there making an Angle and runing fouth twelve deg West on Common Land three Hundred and twenty nine rod to a fmall beach tree there making an Angle and Runing West twelve Deg North on Common Land one Hundred and ninety rod to Colle Brows Land there making an Angle and Runing north twelve Degrees East nine rod on faid browns Land and three Hundred and twenty rod on Mr Clarks Land to a White afh tree there making an Angle and Runing West twelve Deg North on fa Clarks Land two Hundred Rod to Where It began furvaved by Nathan Heywood and approved of by the Committee Jofiah Willard Edward Hartwell Jonathan Willard and Ephriam Pearce Recorded December the foreteen day in the year of our Lord one thousand seven hundred and thirty

7 Edward Hartwell Clerk

Lunenburg November ye 20th 1729.

furvayed for Cap<sup>t</sup> Jofiah Willard fecond No – 79 Divifion Number 79 the Contents of Which is fifty five acres and a half arifing from house Lott No 54 Begining at a stake and heap of stones Erected for the soweast Corner and runing East 11 deg south 130 rod to a pillar of stones there Making an Angle and runing North 17 degrees East 65 rod to a pillar of stones there making an Angle and runing West 11 deg North 141 rod to a pillar of stones there making an angle and runing south 7 deg West 65 rod to Where it began survay<sup>d</sup> by Nathan heywood and approved of by the Committee viz

Josiah willard Jonathan willard Nathan heywood and Edw<sup>d</sup> Hartwell Recorded may the 7<sup>th</sup> anno Domini. 1731.

P Edward Hartwell Clerk

#### [10] Lunenburg April the 23d 1729. —

4th division Laid out to Capt Josiah Willard Claimer Land by the Committee appointed fixty acres and fifty four rod of fourth division Land in Cludeing ten acres of meadow Land that was Laid out before, the Rights ariseing from House Lotts Number fixty two and fifty fix, that is 20 acres out of fixty two, and thirty from fifty fix fituate in the northerly part of the Town. Begining at a pillar of ftones and Runing West thirty Eight rod to a pillar of ftones there making an Angle and Runing West thirty seven deg North fifty Six Rod to a pillar of Stones there making an Angle and Runing North twenty Six degres Eaft one hundred and twelve rod to a pillar of ftones there making an Angle and Runing East thirty one Deg thirty minits fouth Eighty seven Rod to a pillar of Stones there making an Angle and Runing fouth twenty five deg West ninety fix Rod to Where It Began.

Survayed By Nathan Heywood and alowed by the Committee viz Edward Hartwell Benoni Boynton and Jofhua Hutchens

Recorded December the 29<sup>th</sup> annoque Domini: 1730. P Edw<sup>d</sup> Hartwell Clerk

# Lunenburgh June the 11th 1730.

by the Committee appointed fixty acres of fourth division Land to the Right Number fixty two begining at a stake and heape of stones which is mr William Clarks foutherly Corner of his second Division No: 9 and Runing North thirty seven deg East on Mr Clarks Lott one hundred and fifty rod there making an Angle and Runing East thirty one deg thirty minits south on the north Town Line sixty sour rod there making an Angle

gle and Runing fouth thirty feven deg Weft on Common Land one Hundred and fifty rod there making an Angle and Runing Weft thirty one Degs thirty minits North fixty four rod to Where It began furvayed by Nathan Heywood and approved of by the Committee viz Edward Hartwell Jonathan Willard and Jofiah Willard — — —

Recorded December the twenty ninth Day in the year of our Lord one thousand seven Hundred and thirty

2 Edward Hartwell Clerk

# Lunenburg Novem<sup>r</sup> 20<sup>th</sup> 1729

No furvayd for cap<sup>t</sup> Jofiah Willard fecond Di<sup>2d Divi</sup> <sup>81</sup> vifion No 81 the Contents of which is 60
acres arifeing from house Lott 55 begining at a pillar of
ftones at the Northeast corner and runing West: 11: deg
north 80 rod to a pillar of stones there making an Angle
and runing south 7 deg West 125 rod to a pillar of stones
there making an Angle and runing East: 11: degrees
south 70 rod to a pillar of stones there making an angle
and runing north 12 deg East 123 rod to Where it began
survayed by Nathan Heywood and approved of by the
Committee viz Josiah Willard Edward Hartwell Jonathan
Willard and Nathan Heywood

Recorded May the 7<sup>th</sup> anno Domini. 1731 F: Edwd Hartwell Clerk

## [11] Lunenburgh August the 22d 1729 —

3d & 4th Laid out by the Committee appointed Division Land three Hundred and one Acre and a half of third and fourth Division Land to Capt Josiah Willard Claimer belonging to the Rights No fourty two thirty seven taking out but fourteen acres out of No 42 of the fourth Division. In Cluding fourty seven acres Laid out to Livt Hartwell. Begining at a pillar of stones and Runing East thirty sive deg North two Hundred and twenty seven rod to a pillar of stones there making an Angle and runing north thirty sive deg West sourty rod to a pillar of stones there making an Angle and Runing East twenty

See page 69¶

degs north thirty feven rod to a pillar of ftones there making an Angle and runing north one hundred and ten rod to a pillar of ftones there making an Angle and Runing Weft one hundred and fixty rod to a pillar of ftones there making an Angle and runing fouth fourty three Deg Weft one hundred and twenty four rod to a pillar of ftones there making an Angle and runing fouth fourteen Degrees Eaft two hundred and twelve rod to Where it began. furvayd by Nathan Heywood and approved of by the Committee viz Jofiah Willard Edward Hartwell Nathan Heywood and Jonathan Willard Recorded December the twenty ninth Day in the year of our Lord one thoufand feven Hundred and thirty<—

7 Edward Hartwell Clerk

## Lunenburgh May the 12th 1729 -

3d Divition Laid out by the Committee appointed Land four Hundred and Eighty Acres of third Divifion Land to Capt Jofiah Willard Claimer. Begining at a pillar of ftones and Runing fouth five Degs Weft two Hundred and fourty rod to a pillar of ftones there making an Angle and Runing West five Deg North three Hundred and twenty Rod to a pillar of ftones there making an Angle and Runing North five Degres East two Hundred and fourty rod to a pillar of ftones there making an Angle and Runing Eaft five Degree fouth three Hundred and twenty rod to Where it began the Rights arifeing from House Lotts Number fifty four Eighty five Eighty fix and fourty fix and is scituate West of pearl hill and is Bounded all round on Common Land furvaved by Nathan Heywod and approved of by the Committee viz Jofiah Willard Edward Hartwell Nathan Heywood and Jonathan Willard Recorded December the twenty Ninth Day in the year of our Lord one thousand seven hundred and thirty

7 Edward Hartwell Clerk

[12] Lunenburgh April the 21t 1729 ——

3d Division Laid out to Capt Josiah Willard by the Committee appointed three Hundred and seventy two Acres and fifty nine rod of third Division Land

Including fixty Eight acres of first Division Land, the Rights arifeing from House Lotts Number fifty seven fixty and Seventy feven. Begining at a pillar of ftones and Runing East thirty Eight deg fouth one Hundred and feventy five Rod to a pillar of ftones there making an Angle and Runing East ten Deg north one Hundred rod to a pillar of ftones there making an Angle and Runing North fixty five rod to a pillar of ftones there making an Angle and Runing Weft fourteen rod to a pillar of ftones there making an Angle and Runing West thirty five Deg North fifty fix rod to a pillar of ftones there making an Angle and Runing north thirty four rod to a pillar of ftone there making an Angle and Runing West thirty one rod to a pillar of ftones there making an Angle and Runing north one hundred Ninety three rod to a pillar of ftones there making an Angle and Runing West two Hundred and fifty three rod to a pillar of ftones there making an Angle and Runing fouth one hundred and Eeven Rod to a pillar of ftones there making an Angle and runing East nineteen deg North fourty four rod there making an an Angle and runing fouth twenty Eight Degree Eaft one Hundred and fourty feven rod to Where it Began furvayd by Nathan Heywood and approved of by the Committee viz Benoni Boynton Isaac Farnsworth and Ionathan Willard. Recorded December the twenty ninth Day in the year of our Lord one thousand seven Hundred and thirty

pr Edward Hartwell Clerk

# Lunenburg February ve 26th 1728

By order of the Committee for the Laying out of the Lost Lotts in Lunenburg which was Laid out in the aditinial grant made to Lancafter I have Laid out twenty three acres and three quarters for part of the Lott Nº 60 which Lyeth north of Dorchefter farm on the Weft fide of the Brook that runs in to the uper end of the faid farm it takes in to it part of an old Indain feild it is bounded round by undevided Land it begins at a red oak and runs eaft thirty four degrees fouth fifty one rod to a Limewood then north thirty four degrees Eaft feventy

five rod to a heep of ftones then West thirty four degrees north fifty one rod to a heep of stones then fouth thirty four degrees west to where it Began Survaye 7 Jonas Houghton and approved of By the Committee viz Edward Hartwell Jonathan Willard Josiah Willard and Nathan Heywood

Recorded march the 4th anno Domini, 1731.

## [13] Lunenburgh May the 14th 1729 —

House Lott 77 Laid out to Capt Josiah Willard by the Committee appointed by the proprietors for that porpurs fourty feven acres and feventeen rod of Land within the Township of Lunenburg for an aquivelent for house Lott Number seventy seven which was taken away by Lancaster new addinitial Grant, and the faid fourty feven acres was Laid out in two pieces, the first piece Contains fourty acres and twenty rod of Land and Lyeth fouth from fecond Division No 70 and It bounds Westerly on the Land Laid to Benjamin Cory fouth and East on Common Land North 02d No 70 Begining at a pillar of ftones and Runing fouth five deg East one Hundred and feven Rod to a pillar of ftones there making an Angle and runing Eaft five Deg North fixty rod to a pillar of ftones there making an Angle and runing North five deg Weft one Hundred and feven Rod there making an Angle and Runing West five Deg fouth fixty rod to Where it began, furvaved by nathan Heywood and approved of by the Committee. Jofiah Willard Edward Hartwell Nathan Heywood and Jonathan Willard - - - -

Recorded December y<sup>e</sup> 31<sup>th</sup> annoque Domini. 1730 —— 7) Edward Hartwell Clerk

# Lunenburgh June ye 20th 1729

the other piece Lyeth partly foutheafterly from uncachawalonk pond and Lyeth in between Lancafter New Grant and Woborn farm, and is fix acres and one Hundred fifty feven rod. Begining at a black oak tree at the Corner of the pond Called uncachewalunk Where the

Brook Runs out, and Runing fouth thirty Degrees Eaft ninty fix rod Lancaster Line there making an Angle and Runing East thirty two Deg north twenty rod there making an Angle and runing West fourty four deg north twenty five rod on Woborn Line to a pillar of ftones there making an Angle and runing north thirty five deg deer West fixty seven rod to a black oak tree there making an Angle and runing West nine rod to where it began

furvayed by Nathan Heywood and approved of by the Committee viz Edward Hartwell Nathan Heywood and Ionathan Willard. Recorded December the thirty first day in the year of our Lord one thousand seven hundred and thirty

7 Edward Hartwell Clerk

## Lunenburg December the 26: 1729

furvayed for eapt Jofiah Willard a piece of Land Between Woborn farm and the ends of feverel House Lotts for part of his house Lott No. 60 which was taken in Lancafter aditinal Grant. the Contents of the piece of Land here Laid out is twelve acres and three quarters Begining at a White oake tree marked for the Corner of Woborn farm and runing fouth 16 degrees Eaft 28 rod to a pine tree there making an Angle and runing Weft 16 degrees South 40 rod and a half to a pillar of ftones there making an Angle and runing West 25 Degrees 30 minits South 45 rod there making an Angle and runing Weft 15 degrees fouth 60: rod to Woborn Line there making an Angle and runing Eaft 28 degrees North 152 rod to Where it Began furvaved by Nathan Heywood and approved of By the Committee viz Edward Hartwell Jofiah Willard and Jonathan Willard. Recorded march the 4th anno Domini, 1731

₩ Edward Hartwell Cler

# Lunenburg Nov<sup>m</sup> ve 29<sup>th</sup> 1731

Laid out by the Committee appointed 120 4th Division acres of Land in faid townfhip to Jofiah Willard Esqr of fd town for a fourth Division be longing to the right of Walter Beath Right and to make up What is Wanting in William Wallafes fecond Division Cituate and Lying and being near the role stone hill Begining at a Certain poplar tree By the River and runing West 27 Degree fouth on Land of Benjamin Goodridge 140 rod to a pillar of stones there making an Angle and runing West 13 degrees south on Land of Collonal fitches 130 rod to a pillar of stones there making an Angle and runing north 40 Degrees East on Common Land :233: rod to the River and from thence runing down and Bounding on the river all the Way to Where it Began Excepting a sew rods Where it bounds on mr Fysses Land P Nathan Heywood survayer and approved of by the Committee viz Edward Hartwell Jonathan Willard and Josah Willard. Recorded March ye 7th anno Domini 1731/2

7 Edward Hartwell Clerk ---

# Lunenburg March the 18th 1730/1

Survayed for Cap<sup>t</sup> Josiah Willard 2<sup>d</sup> DiviNo 70 fion No 70, in the foutheast part of said
township the Contents of Which is .60, acres Begining
at a stake and heap of stones which is the southeast Corner of Said Lott and runing north .5, degrees West on
Land of 2<sup>d</sup> Division 160: rod to a stake there making an
Angle and runing West 5 degrees south on Pearces Land
60, rod to a stake then runing South 5 degrees East on
Land of Benja Cory: 160: rod to a stake there making
an Angle and runing East 5 deg North on Land of sd
Willard .60: rod to Where it began survayed by Nathan
Heywood and approved of By the Committee viz Josiah
Willard Edward Hartwell Nathan Heywood and Jonathan Willard

Recorded March the  $7^{th}$   $1731/_2$ 

7 Edwd Hartwell Clerk

# [15] Lunenburg Apriel the 18th 1729

Laid out by the Committee appointed thirty fix acres of Land in the foutheafterly part of the township to Capt Josiah Willard Claimer to make up the meadow

Lott that is found Wanting to Coll? Taylers Right in Lunenburg. Begining a pillar of ftones and Runing fouth two Degrees Eaft 89 rod to a pillar of ftones there making an Angle and Runing Weft 8 Degrees 30 minits fouth 68 rod to a pillar of ftones there making an Angle and runing north 2. Degrees Weft 80 rod to a pillar of ftones there making an Angle and runing Eaft 15 Degrees fouth 70 rod to Where it Began furvayed by Nathan Heywood and approved of By the Committee viz Jofiah Willard Edward Hartwell and Jonathan Willard.

Recorded December the 4th anno. 1733.

P Edward Hartwell Clerk

Lunenburg may the 13th 1729.

Laid out By the Committee 26 acres and Liet Iona Capt Iofiah 72 rod of Land Including 15 aeres more in Willard this plan Laid out Before that was Laid out to Livt Ionathan Willard this twenty fix acres is Laid out to Capt Josiah Willard Claimer on the Easterly side of his hom Lott and is in part to make up what is found wanting In House Lott Number 43. Beginning at a pitch pine tree and runing East 9 Degrees fouth 103 rod to a pitch pine tree there making an Angle and runing fouth 9 Degrees Weft 26 rod to a pillar of ftones there making an Angle and runing fouth 90 rod to a pillar of ftones there making an Angle and runing North 31 Degrees weft 56 rod to a pillar of ftones there making an Angle and runing North 38 deg west 48 rod to a pillar of stones there making an Angle and runing west 35 Degrees south 38 rod to a pillar of ftones there making an Angle and Runing north 37 degrees weft 14 rod to a pillar of ftones there making an Angle and runing north one Degree Weft 57 rod to Where it began

furvayed by Nathan Heywood, and approved of By the Committee Edward Hartwell Jonathan Willard and Isaac Farnsworth

Recorded January ye 4th 1733/4

P Edward Hartwell Cler

[16] Lunenburg February the 3d 1737.

3d & 4th Laid out to Cole Johah Willard Claimer Divisions 240 acres of Land for a third and fourth division arising from House Lott No 47 and to make up what is found wanting in House Lott No 60: 77: and to make up the fourth divisions arising from House Lotts No 57: 56: and thirty two feituat Lying and being in the norwefterly part of faid Township Containing randizyous Lower meaddows Begining at a fmall Beach tree marked for the northeaft Corner of faid Land and runing West 32 degrees north on the town Line :278: rod to a ftake then runs fouth 12: degrees West on Land belonging to the Heirs of Colle Brown .167. rod to a maple tree then Runs Eaft 32: degrees fouth: 222: rod to a hemlock tree on Land belonging to the Hon. able Josiah Willard of Boston then runs north 32: degrees East on on Land Laid out to Ionathan Ball: 157: rod to where it began ? Nathan Heywood Sur and approved of By the Committee viz Edward Hartwell Nathan Heywood Jonathan Willard and Iofiah Willard.

Recorded December ye 12th 1738

7) Edward Hartwell Clark

## Lunenburg June ye 26th 1729

Laid out by the Committee appointed fix acres and ninty fix rod of Land to Jofiah Willard Claimer to make up what is wanting in House Lott No: 43 Laid out at the old meeting House place. begining at a heap of stones set up for Colborns Corner of His five acres by the Highway and runs north twenty Degrees West 51 rod there making an Angle and runing West one Degree north nine rod to a pillar of stones there making an Angle and runing south three Degrees West 65 rod and half to appiller of stones there making an Angle and runing East 30 Degrees North 34 rod to where it began survayed by me Nathan Heywood and allowed by the Committee Josiah Willard Edward Hartwell and Jonathan Willard.

Recorded February the 19th 1749

P Edward Hartwell Proprietors Clerk

# [17] Live<sup>†</sup> Edward Hartwell of Lunenburg Lunenburg may the 9th 1730.

Laid out by the Committee appointed 3d Division ninety acres of third Division Land to Lt Ed-Land ward Hartwell Arifeing from the right No. 73. in the fouth Westerly part of said township. begining at a Cartain ftake and heep of ftones Which is the Rev<sup>d</sup> Mr Prefcotts NorEast Corner of his third Divisions and runing East 15 degrees fouth on Land of Nathan Heywood and Benja Prescott Efgr one hundred and Eighty rod there making an Angle and Runing north 15 d degrees Eaft on Common Land Eighty rod there making an Angle and Runing West 15 degrees north on Common Land one hundred and Eighty rod there making an Angle and runing fouth 15 degree on Land of John Brewer Eighty rod to where it began furvaved by Nathan Heywood and approved of by the Committee viz Jofiah Willard Edward Hartwell and Nathan Haywood. Recorded February the twenty third day in the year of our Lord one thousand feven hundred and thirty, thirty one — —

Edward Hartwell Clerk

3d Division Laid out to Lt Edward Hartwell thirty five acres and a quarter of Land on ve Easterly fide of the apple tree hill twenty eight acres and 156 rod of which Land is third Division ariseing from House Lott No 73, and fix acres and forty four rod is fourth Division Land arifing from house Lott No Eighty seven the Land above faid was Laid out by the Committee appointed by the proprietors of Lunenburgh and is Bounded Northerly on Common Land Eafterly on the Land of Revd mr prefcott foutherly on the Land of famil page. Begining at a pillar of Itones made for a Corner and runing north twenty five Degrees Eaft one hundred and feventy rod there making an Angle and runing Weft 23 degrees North twenty five rod there making an angle and runing fouth twenty feven degres West one hundred and Eighty one rod there making an angle and runing East nine degrees fouth fourty one rod to where it began furvaved by Nathan Heywood and approved of by the Committee viz Josiah Willard Edward Hartwell and Jonathan Willard.

Recorded February the twenty third Day in the year of our Lord one thousand seven hundred and thirty thirty one

Edward Hartwell Clerk — —

Lunenburgh June the 25th 1729.

Laid out to Edward Hartwell by the Committee appointed by the proprietors for that purpors nine acres and 132 rod of Land arifeing from House Lott No. 87. forth division begining at a pillar of stones and runing West 37 deg south 66 rod to a pillar of stones there making an angle and runing south 26 Degrees East 19 rod and a half to a pillar of stones there making an angle and runing East 28 deg North 65 rod to a pillar of stones there making an Angle and runing North 26 Degrees West 30 rod to Where it began survayed by Nathan Heywood and approved of by the Committee Josiah Willard Isaac Farnsworth and Edward Hartwell

Recorded fept ye  $2_{:}^{d}$  1732

P Edward Hartwell Clerk

[18] Laid out to Edward Hartwell Esq. Claimer by the Committee appointed ten acres of Land in Lunenburg neer the fouth Line on monoofnock Brook where it Coms out of Dea Josiah Whites farm, for an equevilent for what the Town way takes and the Damage Done there by in the House Lotts that formerly belonged to m. Samuell Farnworth Late of Lunenburg Decest. begining at a stake on Lunenburg fouth line and runs East 12 degrees fouth 41 rod then north 22 degrees East 40 rod then Runs south 22 degrees East 41, rod then south 26 degree west 40 rod to where it began

Survayed by Nathan Heywood and approved of by the Committee viz Jonathan Willard Edward Hartwell and Jofiah Willard ————

Recorded November the 29th A. D. 1738

P Edward Hartwell Clerk

July ye 14 1783

#### Lunenburg December the 2d 1740.

Harkuefs 2<sup>d</sup> No 51 2<sup>d</sup> No 52 No 50 2<sup>d</sup> Divi Tarble Laid out by the Committee appointed fixty acres of Land in the Common and undevided Land in the Township of Lunenburg neer the fouthwest Corner thereof to Edward Hartwell Estar an equavilent to make up

Hartwell Efg! for an equevilent to make up what is found wanting in Thomas Harkeffes tow Lotts. on flat hill viz fecond Division number fifty one and fecond Division number fifty tow and also what is found wanting in Eleazer Tarbells Lott on flat Hill which is fecond Division fifty: and also to make up what is found wanting to Jacob Goulds meadow Lott Number Eleven in mulpus meadows below the falls; and the faid fixty acres is bounded northerly on the Land of the Reyre'd mr Benjamin prescott Easterly on the Land Laid out to John and Timothy poole foutherly on the Town line and Wefterly on Common Land: and it begins at a black oak tree and runs west forty degrees south to a heap of stones one hundred rod then west fifteen degrees north to a heap of ftones fifty fix rod then fouth to a ftake one hundred and feventeen rod then East twelve degrees fouth forty Eight rod to a stake and heap of stones then north twenty nine degrees Eaft one hundred and ninety Eight rod to where it began, plan'd by Nathan Heywood furvayer allowed and approved of by the Committee viz Jonathan Willard Hilkiah Boynton and Edward Hartwell

Recorded December the 30th 1740

P Edward Hartwell proprietors Clerk

# [19] EDWARD HARTWELL Efq!

Hills 4th Divi Laid out by the Committee appointed forty acres of Land to Edward Hartwell Esq! in the fouth westerly part of the Township of Lunenburg thirty acres of which Land is to make up what is found wanting in John hills forth Division and ten acres is part of the twenty five acres Granted to the said Edward Hartwell to enable him to pay to m! samuel Jones what was his part to pay him for what was owing to him the said Jones from the said proprietors. and it

Begins at a mark and runs Weft fifteen Degrees north feventy two rods on the Lands of M. Benjamin Prefcott to a marke then Runs fouth thirteen Deegrees Eaft one hundred and thirty rod on Common Land to a maple tree then Runs Eaft twelve Degrees fouth forty two rods to a mark then runs north one hundred and fixteen rod to where it began plan'd by Nathan Heywood furvayer and approved of By the Committee viz Jonathan Willard Ephraim Pearce and Edward Hartwell.

Recorded march the 16th 1740/1

7 Edward Hartwell proprietors Clerk

Lunenburg march the 15th 1744.

Laid out by the Committee appointed twenty feven acres within the Township of Lunenburg to Edward Hartwell Efg. Claimer for an Equavelent in part of the 27 acres to the Damage done to Thomas Harkneff by Reason of the Town wav goming through both his Lotts where he now Lives at flatt hill the faid way taking about three acres of his Good Land besides other Damages 20 acres of 4 division is part of the 27 acres this plan begins at a ftake and runs fouth ten Degrees Weft Eighty five rod to a ftake on the Land of David page then runing East ten Degrees north Eighty rod on the Land of the Heirs of John White thence north twenty five Degrees East fixty one rod to a stake on the Land of Joshua Farnworth thence runs west nine Degrees north ninety two rod on the Land of the Reverend Mr Benjamin Prefcott to where it Began, planed by Nathan Heywood furvaver and approved of by the Committee viz Jonathan Willard Edward Hartwell

Recorded the 22d Day of april anno. 1745.

P Edward Hartwell proprietors Clerk

the twenty acres as mentioned as part of the twenty feven acres is forth division arising from House Lott No: 87

## [20] Lunenburg march ye 8: 1748

Laid out by the Committee appointed feventeen acres of Land in the Eaft part of faid town to Edward Hartwell Efqr. Claimer and is in part to make up what is wanting in fecond Division Number thirty five.

it Begins at a heap of ftones in Groton which is the fouth Eaft of it and the north Eaft Corner of m<sup>r</sup> James Gordons Land and from thence it runs north feventeen Degrees Eaft by Groton Line fixty rod to Jacob Warrens Land then it runs Weft thirty two Degrees north on faid Warrens Land 40 rod to a heap of ftones then it runs fouth thirty two Degrees Weft twenty rod on faid Warren and thirty nine on Nathaniel Harwoods Land to a heap of ftones then it runs Eaft thirty two Degrees fouth on faid Gordons Land fifty five rod to where it began furvayed by Nathan Heywood allowed and approved of by the Committee and ordered to be Recorded by

Edward Hartwell Jonathan Willard

Recorded June ye 5th 1750:

P Edward Hartwell proprietors Clerk

# Lunenburg march the 8, 1748.

Laid out by the Committee appointed five acres of Land to Edward Hartwell Esq! being in full with what has been allready Laid out for an Equevelant to make up what was found wanting in fecond Division Number thirty five

it begins at a heap of ftones and runs north thirty degrees East Eighty rod on the Land of Mr James Gordon to a heap of stones then West thirty degrees north ten rod on Land Laid out to Nathaniel Harwood to a heap of stones then south thirty Degrees West Eighty rod to a heap of stones then East thirty Degrees north on Land Laid out to Ephraim Pearce ten rod to where it began surveyed by Nathan Heywood allowed by the Committee viz. Edward Hartwell and Jonathan Willard

Recorded January the  $8^{th}$  1752

7 Edward Hartwell proprietors Clerk

# [21] NATHAN HEYWOOD of Lunenburg — — Lunenburg May the 9th 1730. — —

Laid out by the Committee appointed one hundred Acres of third Division Land to Nathan Heywood ariseing from House Lott number 38 in the fouthwesterly part of the township — Begining at a Certain Chesnut tree marked for the southeasterly Corner of the reverend mr prescootts Land and runing fouth seventeen Degrees East on Common Land Eighty rod to a pillar of stones there making an angle and Runing East forty deg North on burbeens Land sixty Eight rod there making an Angle and runing west sisteen deg north on Land of Livet Edward Hartwell Eighty rod to the Reverend mr prescotts northeasterly Corner there making an Angle and and runing south sisteen deg West on side prescotts Line one hundred and sixty rod to where it began

furvayed by Nathan Heywood and approved of by the Committee viz Jofiah Willard Edw<sup>d</sup> Hartwell and Nathan Heywood

Recorded March the 17<sup>th</sup> anno domini — 1730/31 Edward Hartwell Clerk

# Lunenburg March the 18th 173031

Laid by the Committee appointed a Certain piece of Land in the foutheafterly part of fd township to Nathan Heywood for an Equevilent for What is Wanting in his 2<sup>d</sup> Division and the Remainder of the Equivilent for the town Wayes going in fd 2<sup>d</sup> Division and the Remainder of his 3<sup>d</sup> Division the Contents of the of the Plan being 12 Acres and a half In Cluding som part of a pond begining at a pillar of stones Which is the Westerly Corner of fd Land and runing East on Cap<sup>t</sup> Goulds Land 50 rod to a pillar of stones there making an Angle and Runing south on Common Land 40 rod to a pillar of stones there making an Angle and runing North on Common Land 40 rod to Where it began Survayed by Nathan Heywood and approved of by the Committee viz

Jofiah Willard Edward Hartwell Nathan Heywood and Jonathan Willard. Recorded april ye 20th annoque Domini. 1731

7 Edward Hartwell Clerk

# [23] John Fisk

Lunenburg april the 10th 1730.

2d Division Survayed for John Fifk fecond Division No. 3. Cituate and Lying in the Northeasterly part of faid township, the Contents of Which is 57 ares and a half.

Begining at a Certain heap of ftones Erected for the most Northerly Corner and runing Eaft 31 degrees 30 minits fouth on the town Line 60 rod to a heap of ftones there making an Angle and runing fouth 33 degrees Weft on 2<sup>d</sup> Division No. 2 160 rod to a heap of stones there making an Angle and runing Weft 31 degrees 30 minits North on 2<sup>d</sup> Divisions No. 43 & 44 55 rod to a heap of stones there making an Angle and runing north 31 degrees there making an Angle and runing north 31 degrees there it Began survayed by nathan Heywood and approved of By the Committee viz Josiah Willard Jonathan Willard Edward Hartwell and Nathan Heywood Recorded June ve 18th annoque Domini. 1731.

The Edward Hartwell Clerk

Laid out to John Fifk by the Committee appointed two acres and three quarters of Land and pond hole, to make up What is found Wanting in his 2<sup>d</sup> Division scituate and adjoyning to said fifks Land all ready Laid out, begining at a Certain Chesnut tree marked for Jonathan Whitneys Northerly Corner of his House Lott, and runing south 28 degs East on said Whitneys Line 33 rod to a pillar of stones there making an Angle and Runing East 21 deg north on Common Land 6 rod to a pine tree there making an Angle and runing north one Degree West on Common Land 21 rod to a White pine tree there making an Angle and runing north 7 deg East 16 rod to a White oak tree tree on Common Land there making an Angle and runing West 23 degrees North on Common

Land 2 rod to a poplar tree Which is the Corner of his other Land there making an Angle and runing fouth 39 Degrees 30 minits Weft on Land of faid fifk 22 rod there making an Angle and runing North 23 degrees Weft on Land of faid fifk 7 rod and a half to Where it began furvayed by Nathan Heywood and approved of by the Committee viz Jofiah Willard Jonathan Willard and Edward Hartwell. Recorded June the 18th 1731

F Edward Hartwell Clerk

[25] ME WILLIAM CLARK Esqr of Boston . . . Lunenburg April the 26: 1731 . . . .

Laid out by the Committee appointed 165 fourth Division ares of fourth Division Land to William Clark Esar arifeing from House Lotts number: three and fixty five acres of the right No. one in the Westerly part of faid township and on the Westerly side of sd Clarks other Land. Begining at a Certain pillar of ftones in faid Clarks Line of his formar Divitions which is the Eaft Corner of this Land and the foutheast Corner of Wheelers and Balls Land and runing fouth 38 degrees West on id Clarks other Land 278, rod to a pillar of ftones there making an Angle and runing West 35 Degrees fouth on Common Land 42 rod to a ftake and heape of ftones Which is the Corner of Capt Willards Land there making an Angle and runing north 12 degrees Eaft on fa Willards Land 329 rod to a finall black burch tree which is Wheelers and Balls fouthwest Corner there making an Angle and runing Eaft 32: degrees fouth on faid Wheelers and Balls Land: 154: rod to Where it Began furvaved by Nathan Heywood and approved of by the Committee viz Jofiah Willard Edward Hartwell and Jonathan Willard Recorded December the 25th anno Domini: 1731

7) Edward Hartwell Cler

Lunenburg July the 22d 1729.

Laid out by the Committee appointed to the Right of William Clark one acre and one hundred and two rod of third division Land and it begins at a heap of ftones neer the House and runs West nine

degrees north twenty two rod to a heap of ftones then Eaft thirty Degrees north fix rod to a tree then north one degree Eaft twenty fix rod to a heap of ftones then fouth twenty fix degrees Eaft thirty fix rod to where it began at the heap of ftone on the fouth fide of the House by the highway furvayed by Nathan Heywood and approved of by the Committee Josiah Willard Nathan Heywood and Edward Hartwell

Recorded November the 18th 1771.

at page 25, to make it more plain then the first record was

Edward Hartwell proprietors Clerk

[26] Lunenburg December 23 and 24: 1731.—

Laid out by the Committee appointed 4th Division three hundred and fixty nine acres of fourth Division Land by the Westerly side of the pearl hills In faid town fhip to William Clark Esqr arifeing from house Lotts No: 48 84: 75: and fixty nine acres of the right No: 19: Begining at a pillar of ftones which is the most Northerly Corner and runing fouth by faid Clarks one Land Which he had of Mr Gardner 95 rod there making an Angle and runing Weft 23 Degrees fouth on faid Land 210 rod there Making an Angle and Runing fouth :5: degrees Eaft on fd Clarks own Land: 175: rod to a black oak tree there making an Angle and Runing fouth :5: Degree: Weft on faid Clarks Land that he had of Jofiah Willard Esqr : 160: rod there making an Angle and runing foutheast on Land of Jonathan Dows Esqr 46: rod to a pillar of ftones there making an Angle and Runing Eaft 40: degrees north 100 rod on Land of Ebenezer Wheeler and ten rod on Common Land to a pillar of ftones there making an Angle and runing West 32 degree North on Land Laid out to Colon Brown: 26 rod to a White pine tree there making an Angle and runing north 32 Degrees Eaft on Land of faid Brown 224: rod there making an Angle and runing West 31 deg 30 min north on Land of Jofiah Willard of Lunenburg Esq. 70 rod to a pillar of ftones by a Chemut tree there making an Angle and runing north 31: degree 30 min East on faid Willards Land 70 rod to a beach tree there making an Angle and runing Weft: 31: degree 30 mints north on Land of Hugh fcot: 10: rod there making an Angle and runing north 31 degree 30 mints Eaft on faid fcots Land 145: rod to the north on fd town Line: 71: rod to Where it began

furvayed By Nathan Heywood and approved of By

the Committee viz Edward Hartwell

Recorded December the 27th anno Domini: 1731:

# [29] EBENEZER WHEELER

Lunenburg May the 12th 1729 — — —

Laid out By the Committee appointed one 3d Division hundred acres of Land for a third Division on to the Right of the Westerly side of perl hill for Mr Ebenezer Iohn Wheeler Claimer the Right arifeing from house Haftings Loott No. 63. Begining at a White pine tree and runing Eaft forty Degrees north one hundred rods to a pillar of ftones there making an Angle and runing North forty Degrees West one hundred and fixty rod to a pillar of ftones there making an Angle and runing West forty Degrees fouth one hundred rod to a pillar of ftones there making an Angle and runing fouth forty Degrees Eaft one hundred and fixty rod to Where it began furvaved by Nathan Heywood and approved of by the Committee viz Jofiah Willard Edward Hartwell and Nathan Heywood. Recorded may the 9th 1729

7 Edward Hartwell Cler

# [30] Lunenburg December the 8th 1732

Then Compleated the third Division of Ebenezer Wheeler and Jonathan Ball Ariseing from House Lott No. 81: the Contents of Which is one hundred acres scituate southeasterly from apple tree hill Begining at a pillar of stones Erected for the most southerly Corner and Runing East 10 degrees north on Common Land 30 rod to a white oak tree thence runing north 10. Degrees West on Land of Ephraim peace 96

rod to a pine tree thene runing Eaft ten degrees north on Land of faid pearce one hundred rod to a pillar of ftones thence runing north 10 degrees Weft on Common Land 80 rod to a ftake thence runing Weft ten Degrees fouth on Common Land. 127. rod to a ftake thence runing fouth 9 degrees Weft on Land of famuell Page 79 rod to a ftake thence runing Weft 9 degrees north on Land of faid page 60 rod to a pine tree thence fouth 9 degrees on Common Land 42 rod to a maple tree by the River thence runing down by the River to Where it began —

Nathan Heywood furvayer

approved of by the Committee viz Edward Hartwell Jofiah Willard and Nathan Heywood

Recorded December ve 18th 1732

7 Edward Hartwell Clerk

## [31] Lunenburg April the 30th 1729

Laid out to Ephraim pearce by the Com-3d Divition Land mittee appointed to the Right Number Eightv Eight one hundred and twenty acres of third Division Land. Begining at a white oak and Runing Eaft 11 degrees thirty minits North fifty three rod to a pine tree there making an Angle and Runing East 43 degrees fouth 121 rod to an afh tree there making an Angle and runing fouth 20 degrees West 109, rod to a pillar of stones there making an Angle and Runing West 100, rod to a pillar of ftones there making an Angle and runing north three Degrees thirty minits Weft 37 rod rod to a pillar of ftones there making an Angle and runing Eaft 3 deg 30 minits north 7 rod to a pillar of ftones there making an Angle and Runing north 36 deg 30 min West 137 rod to Where it began approved of by the Committee viz Jofiah Willard Ifaac Farnfworth and Jofhua Hutchens

Recorded January the  $9^{\rm th}$  1732/3, furvayed by Nathan Heywood

7 Edward Hartwell Clerk

# Lunenburg November the 17th 1747.

Laid out twenty one acres by the Committee appointed to Dea: Ephraim pearce Claimer in part to

make up what is wanting in fecond Division Number twenty three it Lyeth in the Eafterly part of faid Town and between a thirty fix acres Lott of faid pearces and Catoconomoug pond and ftream it begins at a pine tree marked for the most Westerly Corner of said thirty fix acres and runs north forty five Degrees East on faid thirty fix acres Eleven rod to a heap of ftones then it runs north forty Degrees West on Land of Mr. James Gordon Eighteen rod to a heap of ftones then it runs fouth fixteen Degrees Weft on Land of faid Gordon twenty Eight rod to a pine tree then it runs fouth fifty Eight rod on meadow Land of faid Gordon to the brook by the ridge Hill then it runs by the pond and by the brook till it Comes to the most foutherly Corner of faid thirty six acres then it Runs north forty four Degrees West on faid thirty fix acres one hundred and twenty rod to where it first began survaved by Nathan Heywood and allowed of by the Committee viz Edward Hartwell Nathan Hevwood and Jonathan Willard

Recorded February the 14th 1749.

P Edward Hartwell proprietors Clerk

# [32] EPHRAIM PEARCE

make up what is wanting 2<sup>d</sup> Division No. 23 Laid out by the Committee appointed Eight acres of Land in the Eafterly part of Lunenburg to Deacon Ephraim Pearce Claimer it being in part to make up what is wanting in fecond Division Number twenty three it

begins at a pine tree marked for the most Easterly Corner of thirty six acres Lott all ready belonging to said Pearce and from thence it runs south seventeen Degrees West forty four rod Bounding on said thirty six acres the Corner being a heap of stones by Catoconamoug Brook then it runs Down by said Brook thirty rod till it Comes to Groton Line then it runs north seventeen Degrees East with Groton Line ninety sour rod to a spruce tree then it runs West thirty Degrees north on Land now belonging to Mr. James Gordon six rod to an other spruce tree then it runs south thirty Degrees West on said Gordons Land

Eighty rod to where it began furvayed by Nathan Heywood and allowed by the Committee viz Edward Hartwell Nathan Heywood and Jonathan Willard

Recorded february the 14th 1749

† Edward Hartwell proprietors Clerk

#### [33] WILLIAM WALLIS

Wallis furvayed for William Wallis his meadow meadow Lott on Cataconamoug the Contents of Which is 13 acres Begining Near where the Brook runs into ye pond and runs by the upland while it comes to a pine tree then runs fouth twenty nine degrees Weft on Land Laid to faid Wallas fixty rod then runs north 43 degrees Weft on faid Wallafes Land 18 rod then runs north 35 Degrees Eaft on faid Wallas 38 rod then Runs as Exhibited by the plan to the Brook and and Down the Brook to Where it began

7 Nathan Heywood fur.

and approved of by the Committee viz

Jofiah Willard Edward Hartwell

Nathan Heywood & Jonathan Willard

Recorded January the 31th 1734/5

Edward Hortwell pre Clerk

Edward Hartwell pr? Clerk

# Lunenburg March the 9th 1733/4

Laid out by the Committee appointed feven acres and a half of Land in the foutheafterly part of faid township four acres and a half of which Land was Laid to Edward Hartwell Esq! in part of the Land which he Bought of the proprietors and three acres to Jonathan Whitney to make up what was found wanting in his meadow Lott Begining at a Burch Bush is which the Corner of Noah Dodges meadow Lott and runing Eeast ten degree north 25 rod then runing south 32 degrees East 24 rod then East 11 degrees south. 22. rod then runing by aspruce swampt till it Comes to Land of William Wallas then runing North 11 degrees West on said Wallases Land 65 rod to Where it Began survayed By

Nathan Heywood

and approved of by the Committee viz:

Jofiah Willard Jonathan Willard and Edward Hartwell.

Recorded January the 31st 1734/5

't' Edward Hartwell Clerk

[35] Lunenburg october the 26th 1736.

the proprietor fifty fix acres of fourth Division
Land to the Right of John Calf scituat and Lying on the
West fide of the River adjoyning to his third Division begining at a Certain hem Lock tree marked for the southwest Corner of said third Division then runs East 19 deg
north on sd 3d Division 143 rod to a stake then runs
south 10 deg. East on Eleazer Houghtons Land 51 rod
then runs West 28 deg: south 110 rod to a stake then
runs north 43 degs West on Land beLonging to the Heirs
of Colonel Fitch 70 rod to Where it began survayed by
Nathan Heywood and approved of by the Committee Edward Hartwell Jonathan Willard and Ephraim pearce

Recorded June the 18th 1737

P Edwd Hartwell Clerk

Lunenburg october the 26th 1736.

acres of fourth Division Land to the Right of John Calf Lying on the West fide of the River neer Role stone hill Begining at a small White oak tree marked for the Norwest Corner and runs south 20 deg East on Land Laid out to Colonel fitch 62 rod then runs East 15 Deg North on Land of said Calf 16 rod Then runs north 15 Degr. West on land of John Heywood 62, rod then runs West 17 degs, south on Land Laid to Benjamin Goodridge 21 rod to Where it Began survayed by Nathan Heywood and approved of by the Committee viz Edw. Hartwell Jonathan Willard and Ephraim pearce.

Recorded June the 17th 1737.

Pr Edw! Hartwell Clerk

# Lunenburg october ye 27th 1736

Laid out by the Committee appointed 50. make up what is acres of Land on the moonofufnock hill to wanting Make up what is wanting In the first and 1ft & 2d Divi fecond Division of John Calf and to Compleat his fourth Division Beginning at a Chefnut tree in the town Line Runing East 17 degs and a half North on faid line 80 rod to a heap of ftones then Runs North 17 degrees and a half Weft on Common Land 101, rod to a fmall black oak then Runs Weft 17 degrees and a half fouth on Common Land Eighty rod to a hemlock tree by the Great Brook then Runs fouth .17, degrees and a half East on Common Land to where it Began survayed by Nathan Heywood and approved of by the Committee viz Edward Hartwell Jonathan Willard and Ephraim pearce

Recorded June the 17th 1737.

#### 7 Edward Hartwell Clerk

[36] Laid out to Alexander Forster Claimer fourteen acres of Land in the southwesterly part of the Township of Lunenburg in stead of that which was a Lotted to him which belonged to another man. Begining at a stake set up for the southwest Corner of said Land and runs East 12 degrees south on the Town Line 51 rods to a pillar of stones which is the Angle of the Town Line then Runs on said Town Line 16 rod then runs North 17 deg. West. on Land before Laid out to said Forster 60 rod to a stake then runs South 44 deg. West. on Land Laid out to Capt Timothy pooll 72. rod to where it began P Nathan Heywood survayer and approved of by the Committee viz Edward Hartwell Ephraim Pearce and Jonathan Willard.

Recorded September the 27th A. D. 1738.

† Edward Hartwell proprietors Clark

# [37] Lunenburg June the 10th 1740

Laid out to M! Timothy Gibson ten acres of Land in said Township for an Equevilent to what is wanting in his House Lott and second Division Lying on the Eastely side of the pearl hill adjoyning to his own third Division

Begining at a pillar of ftones Erected for the northeast Corner of Said Land and runs West forty three Degrees thirty minuts north twenty six rod to a white ash tree then runs fouth thirty degrees West on Common Land to a bass wood tree twenty two rod then runs West twenty nine Degrees fouth on Common Land seventeen rod to a walnut tree then runs south twenty two degrees West on Common Land twenty two rod then runs south Eight Degrees West on Common Land forty one rod to the line of Said third Division then runs north thirty nine Degrees East which is the line of said third Division ninety three rod to where it began survayed by Nathan Heywood and allowed of by the Committee viz Edward Hartwell and Jonathan Willard

Recorded June the 21st 1740.

7) Edward Hartwell Clerk

[39] John Gibson

feptember the 25th 1747

Laid out by the Committee three acres of Land on the Eafterly fide of the pearl Hill to John Gibson for an a quivelent to the Land taken of of his home place for a town Road and begins a a pillar of stones which was Erected for the Northwest Corner of Mr. Timothy Gibsons 112 acres and Runs East 19. Degrees south Chiefly on said Gibsons Land but partly on Common Land 36 rod to a pillar of stones on a Ledge of Rocks then Runs North 17 degrees East on Common Land till it Comes to Col? Browns Land then Runs West 20 Degrees south 44 rod on faid Browns Land to where it began

furvayed by Nathan Heywood

allowed of by Jona

Jonathan Willard Comttee

Recorded November the 2d 1747.

7 Edward Hartwell proprietors Clerk

Lunenburg may the 5th 1750

meadow furvayed for John Gibson a meadow Lott
Lott number sour in faid town scituate and Lying
on the northerly side of mashapoag pond. it Contains six

acres and fixty rods it begins by the Edge of the pond in Jofhua Goodridges Line and runs north twenty Eight Degrees Weft on faid Goodridges Land thirty one rod and an half to a heap of ftones then it runs Weft 28 Degrees fouth on Land of John Divoll twenty fix rod to an afh ftump and a ftak then it runs fouth fourteen Degrees Eaft partly on Land of faid Divoll and partly on that is not Land nor water but partly both thirty Eight rod to the pond then it runs by the pond thirty fix rod to where it began

furvayed by Nathan Heywood ordered to be Recorded by the Committee viz Edward Hartwell Jonathan Willard Recorded June ye 5th 1750.

7' Edward Hartwell proprietors Clerk

# [41] SAMUELL PAGE

Lunenburg october the 26th 1747.

2d Division Survayed second Division Number 61.

No. 61 Arising from House Lott Number 52.

and is the most foutherly Lott part of which Moses Mitchel now possesseth and the other part in the possession of Nathaniel Page Containing fixty five aeres and twenty rod it begins at a Chefnutt tree marked for the most foutherly Corner of faid Lott and runs north fixteen Degrees East on Land Left for a highway fixty seven rod to a pillar of ftones then Runs West twenty nine d north on fecond Division Number 62 one hundred and fixty two rod to a pillar of ftones then it Runs fouth fixteen Degrees Welt on Land of Robert Clark fixty four rod to an old white oak tree bloon up then it runs East thirty Degrees fouth on Land of faid page and Andrew Mitchel one hundred and fixty two rod to where it began, furvayed by Nathan Heywood and approved of in order to be Recorded by the Committee viz Nathan Heywood Edward Hartwell and

Recorded December the 5th 1747.

Edward Hartwell proprietors Clerk

## [42] SAMUELL PAGE

Lunenburg December the 1st 1747

furvayed for the Heirs of famuell page meadow Lott Late of Lunenburg Deceased two meadow Lotts being number one and Number two in the meadow Called Turkey Hill meadow the Contents of which are ten acres begining at a Certain white pine bush by the Road at the end of the bever Damm which is the most foutherly Corner and runs East twenty seven Degrees north by the faid Bever Dam five rod then it runs north fix Degrees Eaft on Land of Robert Clark twenty two rod to a black oak tree then it runs north twenty four Degrees West on Land of William Allexander thirty fix rod then it runs West twenty seven Degrees thirty minites fouth on Land belonging to the Heirs of Jonas Gilfon Late of faid Town Deceased forty three rod to a dead tree then it runs fouth twelve Degrees thirty minites Weft on faid Gilfons Land or by up land nine rod to a fump then it runs fouth twenty three Degrees West on upland twelve rod then it runs fouth twenty Degrees thirty minuts East Eight rod then it runs East twenty fix Degrees north 12 rod to a white pine stump then it runs north thirteen Degrees East fix rod then it runs East thirty one Degrees north ten rod and an half then East twenty seven Degrees fouth twelve rod then it runs fouth Eighteen Degrees thirty minites East Eleven rod then East nine Degrees north twelve rod then fouth nine Degrees Eaft twelve rod to where it began '7' Nathan Heywood furvaver allowed of by the Committee viz Nathan Heywood Edward Hartwell and Jonathan Willard.

Recorded December the 24th 1747

7' Edward Hartwell proprietors Clerk.

# [43] CAPT JONATHAN WILLARD Lunenburg November the 30th 1747.

meadow Survayed for Cap! Jonathan Willard mead-No. 4 ow Lott No: 4 in turkey hill meadow. Containing fix acres and thirty rod Begining at a Certain white oak tree marked for the fouth Corner and runs Eaft twenty feven Degrees thirty minuts north on meadow belonging to the Heirs of Jonas Gilfon Late of Lunenburg Deceafed thirty fix rod to a ftake then runs north twenty four Degrees Weft on Land of Jacob Gould thirty four rod to a maple tree then it Runs Weft twenty feven degrees thirty minuts fouth on Common twenty rod and on fecond Divifion belonging to the to the Heirs of fd Gilfon three rod and a half to a Black oak tree marked then it runs fouth fix degrees Eaft on faid fecond Divifion thirty fix rod to where it began

7) Nathan Heywood furvayer and approved of by the Committee viz Nathan Heywood Edward Hartwell and Jonathan Willard.
Recorded December ve 25th 1747.

7) Edward Hartwell proprietors Clerk

Lunenburg February the 23d 1750.

Laid out by the Committee appointed to Capt Jonathan Willard Eight acres of Land in faid township scituate and Lying foutherly from appletree hill it being in part for the Damage the Town way doth in going through his home Lotts it begins at a maple tree marked and is the fouthwesterly Corner of Mr: Gordons Land and runs north nine Degrees Eaft on faid Gordons Land fourty two rod to a pine tree marked thence it runs West nine Degrees north on famuell Hunts Land twenty five rod to a Little black oak tree and heap of stones then it runs north nine Degrees Eaft on faid Hunts Land. forty feven rod to a ftake and heap of ftones then it runs West Eight Degrees north on Land of Mr Oliver forty rod to a black oak tree by punch Brook thence it runs down faid Brook aboute four rod till it Comes to to the River and thence Down the River to where it began

7 Nathan Heywood furvayer

approved of by the Committee viz Edward Hartwell Nathan Heywood and Jonathan Willard.

in the above faid Land there is one acre allowed for the town ways going through the fame.

Recorded march ye 14th 1750.

P Edward Hartwell proprietors Cler

# [44] Lunenburg feptember ye 7th 1748

Laid out by the Committee appointed to Edward Hartwell Efq! and Cap! Jonathan Willard fixty one acres and ten rod of Land on the pearl Hill fo Called in faid Lunenburg to make up what is found wanting in the feveral Lotts here after mentioned viz House Lott Number one second Division Number fifty Eight second Division Number thirty one and 20 acres which was granted to me by the proprietors to pay M Jones granted to me Edward Hartwell above said.

and also Including a two rod road a Cross the southerly part of faid Land It begins at a heap of ftones by a black oak tree and runs West thirty two Degrees North on Land Laid out to Col. Brown one hundred and ninty one rod to a heap of ftones then runs fouth thirty two Degrees West Eleven rod on Common Land then runs fouth forty Degrees Eaft one hundred and fixty one rod on Land Laid out to Ebenezer Wheeler to a heap of ftones then runs West forty Degrees fouth one hundred and four rod on Land Laid out to faid Wheeler to a white pine tree then runs foutheaft forty Eight rod on Land Laid out to Ionathan Wheeler to a heap of ftones then runs north forty Degrees Eaft on Land Laid out to Timothy Gibson forty rod to a pillar of stones then runs north twelve Degrees Eaft on faid Gibfons Land fixty one rod to a heap of ftones then runs Eaft twenty nine Degrees north on faid Gibfons Land feventeen rod to a heap of ftones then runs North thirty Degrees twenty two rod on faid Gibsons Land to a heap of stones then East thirty feven Degrees fouth on faid Gibsons Land twenty fix rod to a heap of ftones then runs north forty Degrees on faid Gibfons Land thirty Eight rod to where it began furvaved by Nathan Heywood and allowed by the Committee and ordered to be recorded, viz

> Josiah Willard Edward Hartwell Jonathan Willard

Recorded feptember 8th 1748.

T Edward Hartwell Clerk

Lunenburg march the 2d 1753.

wanting in 2d Divition No 44 & 36 Laid out to Cap! Jonathan Willard Claimer by the Committee appointed Eighteen acres of Land in faid Lunenburg in part to mak up what is found wanting in fecond Division No.

forty four and in fecond Division Number thirty fix Begining at a heap of stones on the town Line and runs East twenty Eight Degrees north on said Town Line one Hundred rod to Deacon Whites Land then north twenty Eight Degrees West thirty rod on said Whites Land then west twenty Eight Degrees south one Hundred rod on Land Laid out to the Heirs of phillip Goodridge Deceast then then south twenty Eight Degrees East thirty rod on Land belonging to the Heirs of Capt Benjamin Bleaney Deceast to where it began survayed by Nathan Heywood and approved of by the Committee viz Edward Hartwell Ionathan Willard

Recorded march the 6th 1753.

? Edward Hartwell proprietors Clerk

# [442] Benjamin Bellows Ju!

Lunenburg feptember the 28th 1747

Laid out to Benjamin Bellows Ju! twelve acres and thirty four rod of Land in Lunenburg at a place Called uper Mulpus meadows Bounded foutherly on two House Lotts of Dea samuell Johnson seventy four rods Easterly on Land Laid out to Joseph page northerly on Mulpus meadows Westerly on Land Laid out to samuell Jones the above said Land as it is Butted and bounded is Laid out by the Committee appointed to Benjamin Bellows Ju! Claimer for an Equivalent in part for what Damage the town way dos in being Laid through His House Lotts Nº six and Number forty and ordered to be Recorded to be Recorded by the Committee viz Edward Hartwell and

Recorded January the 31ft 1749

P Edward Hartwell proprietors Clerk

Lunenburg feptember the 28th 1747.

Laid out to Benjamin Bellows Jur Claimer three acres and fifty one rod of Land at a place Called mulpus

Bridge Bound foutherly on Land of Joseph page Easterly on Land or meadows of Capt Joseph Gould Northerly on meadow of John Hill and meadows of faid Bellows Westerly on meadow of faid Bellows allowance for a two rod Road in faid Land to go over the faid Bridge this Land was Laid out by the Committee appointed in part for an Equivalent for the Damages the town ways dos in going through faid Bellows House Lotts No: 6: and No: 40: in faid Lunenburg ordered to be Recorded by the Committee viz Jonathan Willard and Edward Hartwell

Recorded January the 31th 1749

P Edwd Hartwell proprietors Clerk

[45] Joseph Wood

Lunenburg may the 18th 1749

furvaved for Joseph Wood Claimer meadow meadow Lott No. 1 Lott No: one: in pearl hill meadows fo Called in faid town the Contents of which is five acres and one hundred and forty rod it begins at a Certain pitch pine tree marked for the northwest Corner of faid Lott and runs fouth 22 degrees West on the Honourable Josiah Willards Lott 22 rod to a heap of stones then it runs East 31: degree and an half south on Land of Mr Brown thirty rod to a white oak tree then it runs north ninteen Degrees East on Land of Mr. Allin twenty Eight rod to a Drve pine tree then west 22 degres on Land of faid allin thirty fix rod to where it began Nathan Heywood furvayer allowed to be Recorded by the Committee viz Jonathan Willard Edward Hartwell and Nathan Heywood

Recorded may 23d 1749:

P Edward Hartwell proprietors Clerk

[46] M. James Gordon Lunenburg march the 8th 1748

make up what is want thirty acres in faid Town to Mr. James Gordon Division No. 53.

Laid out by the Committee appointed thirty acres in faid Town to Mr. James Gordon Claimer to make up what is wanting in feeond Division No: 43 which he the faid Gordon bought of Jonathan Whitney it begins at the most foutherly Corner of faid Lott in Groton Line

and runs North feventeen Degrees Eaft bounding on faid Line feventy fix rod then it runs Weft thirty two Degrees North on Land Laid out to Efq! Hartwell fifty five rod then runs fouth thirty two Degrees Weft on Harwoods feventy fix rod then it runs Eaft thirty Degrees fouth on faid Gordons own Land feventy five rod to where it began † Nathan Heywood furvayer approved of and ordered to be Recorded. by the Committee viz. Edward Hartwell Nathan Heywood and

Recorded June the 10th 1749

P Edward Hartwell proprietors Clerk

#### [48] Capt Goodridge

Lunenburg November ye 5th 1730

Eighty acres of fourth Division Land to Benjamin Goodridge arising from the Right No: 67. in the foutherly part of faid Township Begining at beach tree standing in Brews Line and runing fouth 15 degrees West on Land of faid Brewer 70 rod there making an angle and runing East 15. degrees south on Land of Lt Hartwell 180 rod there making an angle and runing north 15 degrees East on Land of Capt Josiah Willard 72: rod there making an Angle and runing West 15. degrees. north on Land of said Willard 178 rod there making an Angle and runing West 13 Degrees 30 minutes south two rod to where it began surveyed by Nathan Heywood

and approved of by ye Committee viz Josiah Willard and Edward Hartwell

Recorded December ye 31ft 1750

7 Edward Hartwell proprietors Clerk

# [50] PHILLIP GOODRIDGE Lunenburg april the 1<sup>ft</sup> 1751

make up
2d Division acres of Land in faid Township the Right
arising from Benjamin Goodridge in part to make up
what is wanting in his own second Division it is seituate
and Lying adjoyning to said Phillip Goodridges House
Lott where he now Dwells it begins at a Large white

oak tree marked for the most foutherly Corner of faid Land and runs Eaft forty three Degrees north on thirftin feventeen rod to a ftake which is Ritters Corner of His meadow Lott then it runs north twenty nine Degrees Weft on faid Ritters meadow Lott twenty two rod to a heap of ftones then it runs fouth one Degree West on the end of the meadow Lotts twenty feven rod then it runs Weft three Degrees north on Land Laid out to Walter Beath thirteen rod then it runs northerly Bounding on faid Beath fifty nine rod to a white oak tree then it runs fouth thirty fix Degrees West fix rod and an half on Land of John Fifk to a pitch pine tree then it runs fouth feven Degrees West on faid fisk twenty one rod to a popler tree then it runs East twenty two Degrees fouth on faid Fisk two rod to a white oak tree then it runs fouth thirty nine rod to a heap of ftones then it runs West twenty degrees fouth on Land of faid fifk fix rod to a heap of ftones and Chefnutt ftump then it runs fouth twenty Eight Degrees West partly on Land of faid Phillip and partly on Land of faid thirstin fixty three rod to where it Began

P Nathan Heywood furvayer

allowed by the Committee viz Edward Hartwell and Jonathan Willard

Recorded the 30th day of November, 1751.

7 Edward Hartwell Clerk

# [51] Lunenburg april ye 1st 1751.

Laid out to Phillip Goodridge Claimer one hundred and Eighty three rod of Land in faid Town and is adjoyning to william Alexanders House Lott and is part of the Land which was left for a road the Right arising in part to make up what is wanting in Benjamin Goodridges second Division it begins at the north Corner of said Alexanders House Lott and runs north thirty six Degrees East on Land Laid out the same Day to Jacob Gould sour rod and an half to a stake then runs south twenty six degrees East on Land left for a road forty two rod to a stake then it runs south twenty four degrees East on Land Left for a road twenty rod to a stake then

it runs fouth thirty fix Degrees Weft two rod and an half to a ftake then it runs north twenty four Degrees Weft partly on Land of Haac Fofter and partly on Land of the faid Allexander fixty one rod to where it began

7 Nathan Heywood furvayer

and approved of by the Committee viz Edward Hartwell and Jonathan Willard

Recorded November ye 30th 1751

7 Edward Hartwell proprietors Clerk

Lunenburg January the 24th 1755.

Laid out to phillip Goodridge twenty two acres of Land in the northerly part of faid Townfhip being in part to make fatiffaction for a townway that is Laid out in faid Goodridges Land that formerly belonged to Mr Richard Thirstin and part in Lieu of what Leominster Line takes of from Capt Benja Goodridges Land and purchefted by the faid phillip Goodridge there is to be a road allowed a Crofs faid Land it Begins at a ftake in a meadow Hole Eafterly from the House belonging to the Heirs of Hezekiah Wetherbee and runs north twenty Degrees East Bounding on faid Wetherbee Land thirty one rod to a heap of ftones then it runs Eaft thirty degrees fouth partly on faid Wetherbees Land and partly on the Colledge Land one Hundred and eighty fix rod to a heap of ftones then it runs fouth twenty two Degrees Eaft Eleven rod to Mr. Daniel Auftins Corner then it runs Weft twenty three Degrees north on faid Auftins Land one hundred and ninety three rod to where it first began

furvayed by Nathan Heywood

and allowed of and ordered to be Recorded by Edward Hartwell Jonathan Willard and Nathan Heywood Recorded February the 17th 1755.

P Edward Hartwell proprietors Clerk

# [52] EDWARD HARTWELL Efqt

Luneuburg November the 21th 1747

Laid out by the Committee appointed Eighty five acres and an half of Land to Edward Hartwell Efq<sup>r</sup> thirty two acres of which Land is for a Equivalent for

Eight acres which faid Edward Hartwell bought of Capt Benjamin Goodridge the faid Eight acres being part of what was taken off from faid Benjamin Goodridges fecond Division by Lancaster new Grant and also 32 acres in part to satisfy the Damage for the town roads going through House Lotts number Eight number forty and number six and also 7 acres in part of which Land if in part to make up the Damage done to meadow Lott number two in Lower mulpus the town way going through the same and also 15 acres of sourth division arising from House Lott No Eighty seven.

and the faid Eighty five acres and an half begins at maple tree which is the Corner of Mr. Olivers Land and runs West seventeen Degrees north one hundred and ninteen rod on faid olivers Land to a maple tree then south fisteen Degrees East on Elisha smiths Land one hundred and thirty Eight rod to a heap of stones then making an Angle and runing twenty rod on said smiths Land then turning an Angle and runing on uptons Land sixty rod then making an Angle and Runing on Common Land forty six rod to a hemlock tree then runing north ninteen Degrees East on Common Land sifty three rod to a beach tree then East sive Degrees south sourteen rod to a heap of stones then north sive Degrees East on Common Land one hundred rod to where it began.

furvayed by Nathan Heywood

and allowed by the Committee viz Edward Hartwell Jonathan Willard. Ephraim Pearce

Recorded feptember the 27th 1751

P Edward Hartwell Proprietors Clerk

# [**53**] Lunenburg may the 16th 1731.

Laid out to Edward Hartwell by the Committee appointed by the proprietors of the town of Lunenburg for that purpose twenty two acres and an half of Land in part for the Damage the town way doth to him by Reafon of the said way going through his House Lotts where he now Lives in Lunenburg, beginning at a stake and heap of stones and runs north thirty Eight rod on Land

Laid out to Ebenezer Richardson then north thirteen Degrees West Eighteen rod on John Heywoods Land then north three Degrees and an half W on faid Heywood Land sourteen rod then north forty Degrees East twenty five rod on faid John Heywoods Land then west five Degrees south fifty seven rod on Gibsons second Division then south five Degrees East on Land Laid out to said Richardson ninty rod then East thirty nine rod on Common Land to where it began survayed by Nathan Heywood allowed and approved of and ordered to be Recorded by the Committee viz Jonathan Willard Edward Hartwell and

Recorded march the 6th 1753.

7 Edward Hartwell proprietors Cerk

Lunenburg December the 14th 1756.

Laid out by the Committee appointed five acres and 64, rod to Edward Hartwell Esq<sup>r</sup> exclusive of the Highway and is in part to make up the Damage done in his Land by Reason of the Town road going through the same as it Leades to Leominster by faid Lunenburg and it bounds Easterly on the Land of the faid Edward Hartwell northerly on Land of David Carlile and southerly on Lancaster Line it begins at a heap of stones in Lancaster Line and runs East 24, degrees south fixty 8 rod to a stake and heap of stones then north five Degrees West thirty two rod to a stake and heap of stones then West five Degrees north sixty rod to where it began this plan made by nathan Heywood survayer, alled and ordered to be Recorded, by Committee Edward Hartwell and Jonathan Willard.

Recorded august the 18th 1757

7 Edward Hartwell proprietors Clerk

# [**54**] Lunenburg may the 2<sup>d</sup> 1766.

furvayed for Heirs of Colo Downes and the Heirs of Capt Joseph Fitch Claimers three hundred acres of Land in Fitchburg it begins at a white pine tree and runs north twelve degrees East forty fix rod to a heap of stones thence West fifteen degrees north one hundred and one rod to the river then two hundred and twenty five

rod as the river runs to a heap of ftones then west fifteen degrees south one hundred and thirty rod on Mr. Olivers Land to his Corner then seventy rod on Common to a heap of stones then south twelve degrees West two hundred and twenty rod on Common Land to a heap of stones then East twelve degrees south two hundred and sifty rod Bounding on Fullums Land to the first mentioned white pine where it began: this survay or plan Contains the three hundred acres of Land Lying in Fitchburg and is the Land Granted to Mr. James Kibbey or his Heirs by the proprietors of Lunenburg for his the said Kibbeys Farm included in said Township of Lunenburg survayed may the second Day 1766. by Nathan Heywood survayer

Recorded the 5<sup>th</sup> day of may. 1766.

\*\*Bedward Hartwell proprietors Clerk

[**56**] July the 14<sup>th</sup> 1770

then Laid out by the Committee, appointed 4th Division thirty two acres and an half of Land in Fitchburg in the County of Worcester to Isaac Gibson Claimer being part of a fourth Division arising from house Lott Number Eight it beging at a ftak and heap of ftones on the westerly side of the town road Leading from said Gibsons to the meeting House in faid town and is in the line of faid Gibfons own Land and runs from thence Weft one Degree fouth bounding on faid Gibfons Land forty three rod to a stak and stones at the Corner of said Gibfons fence then it runs fouth thirty one Degrees West bounding on Land Called the fecretarys Land fixty Eight rod to a heap of ftones then it runs fouth twenty eight degrees East bounding on Land of Zachariah Whitney eighty one rod to a heap of ftones by the a fore faid road thence North feventeen Degrees and an half Eaft bounding on faid Road one hundred and thirty five rod to where it began furvaved by Nathan Heywood and approved of by the Committee viz Edward Hartwell Nathan Heywood and Ephraim Pearce

Recorded August the 29th 1770.

by me Edward Hartwell proprietors Clerk

#### August the 11th 1770.

then Laid out by the Committee ap-4th Division pointed feventeen acres and an half of Land in Fitchburg in the County of Worcefter to Ionas Kendall Claimer it being part of a fourth Division in full to make up that division arising from House Lott number eight it Begins at a heap of ftones in the Line between Lunenburg and Leominster and runs north thirty Degrees Weft bounding partly on Land of faid Kendall and partly on Land of Mr. Wairs one hundred and eighteen rod to a heap of ftones then it runs West twelve Degrees north bounding on Common Land fixteen rod to a white afh tree then it runs Weft thirty two degrees north on Common Land twenty rod to a maple tree then it runs Weft twenty eight degrees fouth on Common Land ten rod to a hemlock tree ftanding on a Rock then fouth forty rod to a heap of ftones by a Large rock bounding on Common Land then it runs East fourteen degrees south on Common Land fixty one rod to a Large hemlock tree then it runs fouth twenty four degrees Eaft on Common Land fixty nine rod to a heap of ftones in the town line then East thirty Degrees north on faid town Line fifteen rod to where it began

furvayed by Nathan Heywood and approved of by the Committee viz Edward Hartwell Nathan Haywood and Ephraim Pearce

Recorded august the 29th 1770.

by me Edward Hartwell proprietors Clerk

# [**57**] Lunenburg June the 23d 1758

House Lott furvayed for John Buss Claimer House No. 23 Lott Number twenty three the Contents of which is forty nine acres and ninty eight Rod. and it Bounds East one hundred and fixty eight Rod on House Lott Number twenty two which was docter Hales Lott to a heap of stones then it Bounds fouth forty seven rod and an half on Land of John Wyman to a heap of stones.

then it Bounds West one hundred and fixty eight rod on Land of William snow and Jonathan Page to a heap of ftones then it Bounds north forty feven rod on Land Left for a way to a heap of of ftone to where it first began furvayed by stephen Hosmer survayer I have Examined this plan and find it to be Correct and true Pr Nathan Heywood survayer

ordered to by Recorded by the Committee.

Edward Hartwell Nathan Heywood

Recorded August the 18th 1772.

By me Edward Hartwell proprietors Clerk

# [**58**] February the 3d 1772

make up what Laid out 70 acres of Land in Fitchburg is wanting fome part to make up what is wanting in 2d Divition feeond Division No. 76 and some part of it to No. 76 to fatiffy a Right that Capt Timothy Poole bought of Thomas Tayler and to fatisfy a Right faid Pool bought of Burbeen it begins at a popler tree marked in the fouth Line of the town and runs Weft ten degrees north bounding on faid town Line 156, rod to a Chefnutt tree marked then it runs north ten Degrees East 160, rod Bounding on the Committees farm fo Called then it runs Eaft 17 degrees fouth 20. rod on Common Land to a heap of ftones then it runs fouth 15. Degrees West Bounding 22 rod on Cobits Land and Eleven rod on Common Land to a heap of ftones then it runs 189 rod to where it began Bounding on Common Land approved of by the Committee Edward Hartwell and Nathan Heywood

Recorded may 28, 1773

pr me Edward Hartwell proprietors Clerk

# [**59**] December the 30<sup>th</sup> 1773.

4th Division Laid out by the Committee appointed one hundred acres of Land in Fitchburg for a fourth Division to Phinehas Fullam Claimer arising from House Lott Number forty which Belonged to Jeremiah Allen Esq. of Boston Deceased. it Begins at a white pine

tree marked for the fouth west Corner of it in Westminster Line and runs East nine degrees south Bounding on Common Land one hundred rod to a maple tree marked then it runs North nine Degrees East Bounding on Common Land on hundred and fixty rod to a Hemlock tree marked then it runs West nine degrees north bounding on Common Land one hundred rod to a Chesnut tree marked in Westminster Line thence it runs south nine Degrees West Bounding on said Westminster Line one hundred and fixty rod to to where it began survayed by Nathan Heywood and approved of by the Committee Edward Hartwell Nathan Heywood and Ephrain Pearce.

Recorded January the 5<sup>th</sup> 1774. By me Edward Hartwell Proprietors Clerk

[60] Lunenburg may the 19th 1750.

Laid out to Phillip Goodridge Claimer to make up 2d Divi Eight acres of Land in faid township the rights arifing from Benjamin Goodridge in part to make up what is wanting in his own fecond Division it is Cituate and Lyeth adjoyning to faid phillips House Lott where he now Dwells it begins at a Large white oak tree marked for the most foutherly Corner of said Land and runs eaft 43 degrees north on Land of Mr. Thurstain 17. rod to a ftake in the Edge of the meadow then it runs north 22. degrees West on or near the head of the meadow Lotts 49, rod to a ftake then it runs West 3 degrees north on Land Laid out to walter Beath 13, rod to a ftake then it runs north Bounding on faid Beath 59 rod to a white oake tree then it runs fouth 36. Degrees West on Land of John Fisk 6 rod and an half to a pitch pine tree then it runs fouth 7 degrees West on faid Fisk 21 rod to a popler tree then it runs Eaft 22 degrees fouth 2 rod to a white oake tree then it runs fouth 29 rod to a heap of ftones then it runs West 20 degrees fouth on Land of faid Fifk 6 rod to a heap of ftones round a Chefnutt ftump then it runs fouth 28 degrees East partly on Land of faid Phillip Goodridge and partly on Land of faid Thirstin 63 rod to where it began pr Nathan Haywood furvayer

allowed and ordered to be Recorded by the Committee viz Edward Hartweil Jonathan Willard Nathan Heywood

Recorded march the 16<sup>th</sup> 1779.

Edward Hartwell Proprietors Clerk

#### [**61**] May the 15 1780

Surveyed for the Proprietors of the Town of Lunenburg By the Committe Chofen for that Purpose Two hundred Forty seven acres of Land in the Town now called Fitchburg and is Bounded as follows viztt it Begins at a Rock maple Tree at the Northwest corner then Runs East thirteen Degrees North Fifty Rods by Land of Phinehas Hartwell to a Stake and Stones there making an angle and Runs North Twenty Six Degres East Twenty Six Rods to heap of Stones there making an angle and Runs East Twenty three Rods by Land of one Frost to a heap of Stones then Runs South three Degrees Eaft Six Rods & a half to a heap of Stones then Runs Eaft three Degrees North one hundred and Two Rods by Sd Frosts Land to a heap of Stones then Runs North three Degrees weft Twenty three Rods to a heap of Stones then Runs East three Degrees North Seventy Rods by Land of George Kimbal to a heap of Stones then Runs North three Degrees west Fifty Six Rods to a heap of Stones by Sd Kimballs Land then Runs west three Degrees South one hundred and Seventy Two Rods to a heap of Stones then Runs North three Degrees west thirty three Rods by Land of Phinehas Hartwell to a heap of Stones then Runs East three Degrees North one hundred and Seventy three Rods by Land of Thurstain to a heap of Stones then Runs East Ten Degrees North Seventy Seven Rods by Land of one Brown to a heap of Stones then Runs Eaft three Degrees North one hundred Rods by Land of Nicholas Danforth to a heap of Stones then Runs South three Degrees west Forty three Rods by Land of Macintire to a heap of Stones then Runs west three Degrees South Fifty Two Rods to aheap of Stones then Runs South Forty three Degrees west thirty Six Rods to a heap of Stones then

Runs weft Forty three Degrees North Forty Eight Rods by Land of Edward Scott to a Beach Tree then Runs South Forty three Degrees weft one hundred and Twenty Two Rods to a heap of Stones then Runs Eaft Forty three Degrees South Sixty Eight Rods to a heap of Stones then Runs North Forty three Degrees Eaft Twenty three Rods by Land of Edward Scot to a heap of Stones then Runs South Fifteen Degrees Eaft Seventy Six Rods by Land of Eben<sup>r</sup> Bridge to a chefinut Tree then Runs weft thirty Seven Degrees North Sixteen Rods to a heap of Stones then Runs weft four Degrees North one hundred and thirty Eight Rods by Land of Perley to a heap of Stones then Runs by Land of one moor one hundred and Sixty three Rods to where it began

Survayed by Thomas Cowdin Jun<sup>r</sup> and approved of by the Committe Benjamin Goodridge Benjamin Redington and Eleazar Houghton Jun<sup>r</sup>

Recorded Decembr ye 6 1780

Pr Aaron Willard Cleark

#### November ye 24 1780

Laid out by the Committe appointed Five acres of Land near Fitchburg meeting house for the Proprietors of the Town of Lunenburg and Bounded as follows Viztt it Begins at a Stake & Stones the Northeast Corner Runs west 10° North thirty Eight Rods to a Hazel Bush by the River then down the River to a Stake and Stones where a creek Runs out of the River Toward the North east then Runs North 13° East to where it began thirty four Rods also Two Islands in Sd River Containing Two acres and a Quarter the upper Island Laying partly opposite to the above Peace of Land. & parly below it the other Island Laying Still further Down the River between the upper Island and the mill Dam Surveyed by Aaron Willard and approved of by Lut Phillip Goodridge Benjamin Goodridge and Aaron Willard Committe

Recorded December 19, 1780

Aaron Willard Proprietors Clerk

[**62**] September y<sup>e</sup> 30 1780

Surveyed for the Proprietors of Town of Lunenburg by the Committe appointed four acres and one hundred Rods of Land Laying by unachualem Pond and is Bounded Southerly on the Town Line by Land Thomas wilder and Northerly by uncachulem Pond, Surveyed by Aaron Willard approved of by the Committe Aaron Willard Benjamin Goodridge and Eleazar Houghton Jun<sup>r</sup>

Recorded Decem<sup>r</sup> y<sup>c</sup> 21 1780

Pr Aaron Willard Propriers Clerk

#### September ve 30 1780

Surveyed for the Proprietors of the Town of Lunenburg by the Committe appointed one aere and one Hundred and Fifty Seven Rods of Land Laying near unachualem Pond it Begins at a hemlock Stump by Said pond in the Town Line then Runs South thirty nine Degrees Eaft Seventy three Rods by Land of Thomas Wilder then South forty Two Degrees Eaft by Land of Benjamin Goodridge Twenty Six Rods to a Stake then Runs Eaft forty Two Degrees North four Rods & a half to a Stake then Runs weft forty three Degrees north ninty Eight Rods to the first mentioned Corner Surveyed by Aaron Willard and approved of by Benjamin Goodridge Eleazar Houghton Jun<sup>r</sup> and Aaron Willard Committe

Recorded Jany ve 10 1781

p<sup>r</sup> Aaron Willard Prop<sup>rs</sup> Clerk

Surveyed for the Proprietors of the Town of Lunenburg Twenty Seven acres and a half of Land and Bounded as follows Viz<sup>tt</sup> it begins at the Northwest Corner then Runs South Twenty Eight Degrees East one hundred and Sixty Rods by Land formerly belonging to Dea<sup>n</sup> Josiah White decesed then Runs East Twenty Eight Degrees North Twenty Rods on the Town Line then Runs north Twenty Six Degrees west Seventy Six Rods by Lands of Edward Hartwell Esq<sup>r</sup> then Runs west to Dorchester Farm Line then Runs North Ten Degrees west Eighty Eight Rods on Said Dorchester Line then Runs West thirty Degrees South by Land of Jacob Stiles Decsed forty

Seven Rods to where it began Survayed by Nathan Hewood and approved of by the Committe appointed Aaron Willard Benjamin Goodridge and Eleazar Houghton Jun<sup>r</sup>

Recorded July ye 9 1781

pr Aaron Willard Proprietors Clerk

#### November ye 24 1780

then Surveyed by the Committe appointed Six acres of Land near Fitchburg meeting house for Coll Josiah Willard Claimer to make up what is found wanting in Second Division Number Eleven being five acres and one Ouarter of an aere that is found wanting in meadow Lot No 8 in uper mulpas it begins at a Stake & Stones Twelve Rods wefterly of a heap of Stones by punch Brook So called called Capt Cowdins Corner then Runs weft Ten Degrees north thirty Rods to a Stake & Stones then South thirteen Degrees west thirty four Rods to the River then Runs down the River thirty Rods to a Stake then Runs North thirteen Degrees East thirty Rods by Land Brown to the first mentioned Bound Laid out to Surveyed by Aaron Willard and approved by Phillip Goodridge Benjamin Goodridge & Aaron Willard Committe

Recorded Jany ye 10 1781

Pr Aaron Willard Proprs Clerk

#### [**62**<sup>2</sup>] October v<sup>e</sup> 21 1779

Surveyed by the Committe appointed Two hundred and Twlve acres of Land in the Southwest part of Fitchburg for the Proprietors of the Town of Lunenburg begining at a Stake & Stones the South westerly Corner in westminster Town Line then Runs East 10° South 130 Rods by Land Laid out to gen<sup>11</sup> Courts Committe to a Stake & Stones then north 10° East 224 Rods by Downs Land to a Stake & Stones then East 15° north 70 Rod to a Stake & Stones then North 32° East 80 Rod to a Maple Tree then west thirteen Degrees North Two hundred Twenty Six Rods to a Stake & Stones then South Ten Degrees west Eighty Six Rods to a chesnut Tree in westminster Line then East Ten Degrees South one Hundred Rods

to a hemlock Tree then South Ten Degrees weft one hundred and Sixty Rods to a maple Tree then Runs weft Ten Degrees North North one hundred Rods to a white pine Tree then Runs South Ten Degrees weft on the Town Line ninty Two Rods to the first mentioned Corner Surveyed by James Boutell and approved by Benjamin Goodridge Benjamin Redington and Eleazar Houghton Junior Committe

Recorded January ye 12 1781

Pr Aaron Willard Proprietors Clerk

#### June ye 30 1780

then Surveyed by the Committe appointed for the Proprietors of the Town of Lunenburg one hundred and ninty five acres of Land at a place called Rolestone hill and is Bounded as follows viz<sup>tt</sup> it Begins at a pich pine Tree on the River Bank

#### [**63**] May the 7 1779

then Surveyed by the Committe appointed for the proprietors of the Town of Lunenburg Fifty one acres of Land Lying in the Southwesterly part of Fitchburg and Bounded as follows viz<sup>tt</sup> South by the county Road East by Lands of Capt Cowdin wilder & Fullam west by Lands of Goodale Stratton Fullam and Downs North on Land that was Harrises it begins at a chesnut Stand then Runs East Twenty sive Degrees South Twenty Rods to white oak Stand then Runs North thirteen Degrees East three hundred and Two Rods heap of Stones then Runs Twelve Degrees North thirty Seven Rods to white oak Stand then Runs South nine Degrees west Two hundred ninty Eight Rods to where it began Surveyd by James Boutell and approved of by the Committe Benjamin Goodridge Eleazar Houghton Jun<sup>r</sup> and

# May the 3d 1779

then Surveyed by the Committe appointed one hundred and Two acres of Land for the proprietors of Lunenburg Including in S<sup>d</sup> Land Seventeen acres and ahalf of Land belonging to Jonas Kendall and the County Road

goes through it it Lies on the South Line of Fitchburg it Begins at a white pine Tree in the Town Line. the South west Corner then Runs North Twenty one Degrees west one hundred Rods to a Red oak then Runs North Eight Degrees west forty Eight Rods to Stake & Stones then Runs North forty five Degrees East by Land of Sam<sup>11</sup> Downs one hundred and Two Rods to a Stake & Stones then South south fourteen Degrees East fifty Two Rods to a Stake & Stones then Runs South Twenty nine Degrees East one hundred & Twenty Two Rods to a Stake & Stones on Town Line then Runs by S<sup>4</sup> Town Line west Twenty nine Degrees South one hundred and Seventeen Rods to Where it began Surveyed by James Boutell and approved by the Committe Benjamin Goodridge Benjamin Redington and Epheraim Weatherbee Committe

Recorded January 25 1781

pr Aaron Willard Proprirs Cleark

# Fitchburg may ye 29 1779

then Laid out by the Committe appointed Twenty acres of Land in Fitchburg for the Proprietors of Lunenburg and is Bounded as follows Viz<sup>tt</sup> it Begins at a Stake & Stones the Southeaft corner then Runs weft fifteen Degrees North ninty Six Rods by Land of william Thurlo to a Stake & Stones then Runs North three Degrees Eaft Seventy Rods To a Black oak Tree then Runs South Eaft one hundred and thirty Rods by Land of Capt william Thurlo to where it began there being an allowance for a highway through Said Land Surveyed by Thomas Cowden Jun<sup>r</sup> Surveyor and approved by the Committe Benja Goodridge Benjamin Redington Eleazar Houghton Jun<sup>r</sup> Committe

Recorded February ye 6 1781

pr Aaron Willard Proprits Clerk

#### [**64**] may ye 15 1779

then Laid out by the Committe appointed Forty Six acres of Land in Fitchburg for the Proprietors of Lunenburg and is Bounded as follows Viztt it begins at the

most Southely corner then Runs North thirty Eight Degrees East Fifty Two Rods to a Stake and Stones then Runs North thirty one Degrees East Sixty Eight Rods to a Small Chesnut Tree by Land of Isaac Gibson then Runs North Ten Degrees East by S<sup>d</sup> Gibsons Land Forty sour Rods to a Stake & Stones then Runs west three Degrees South by Land belonging to the Heirs of John Park ninty Six Rods to a Stake and Stones then Runs South Eight Degrees East by Land of Ebenezar Bridge one hundred and forty Rods to the first mentioned corner Surveyed by Thomas Cowdin Jun<sup>r</sup> and approved by Benjamin Redington Benjamin Goodridg and Eleazar Houghton Jun<sup>r</sup> Committe

Recorded march 2d 1781

pr Aaron Willard Proprs Cleark

#### May ve 29 1779

then Laid out by the Committee appointed for that Purpose Six acres and three Quarters of Land in Fitchburg it Begins at the South East Corner a Stake & Stones a corner of Joseph Lows Land then Runs west fifteen degrees North by Land of Sd Low one hundred and thirty Rods to a Stake & Stones then Runs west Forty four Degrees North by Sd Lows Land Twenty five Rods to a Stake and Stones then Runs East fifteen Degrees South by Land of Nicholas Danforth and Daniel Putnam one hundred and Twenty Eight Rods to a Stake & Stones then Runs East Twenty Two Degrees South by Sd Putnams Land Twenty Eight Rods to the first mentioned corner Surveyed by Thomas Cowdin Junr and approved by Eleazar Houghton Junr Benjamin Goodridge and Benjamin Redington Committe

Record<sup>d</sup> march y<sup>e</sup> 2<sup>d</sup> 1781

p<sup>r</sup> Aaron Willard Prop<sup>rs</sup> Cleark

# [65] June the 17<sup>th</sup> 1782.

Then Laid out by the Committee appointed one Hundred & Eighty Acres of Land in Fitchburg on Rolefton hill and all the Common Land Joyning there to and is

Bounded as follows Viz. Beginning at a maple tree the foutheast Corner of pratts Land Running South 17 Degrees East two Hundred & Sixteen rod on Pratts Land to aheap of Stones Pratts Corner then on orsbourns to a heap of Stones orsborns Corner then East 101 South 9. rods to a heap of Stones Foxes Souwest Corner then North 39 Degrees East Ninty rods to a heap of Stones on Foxes Land to aheap of Stones Foxes Corner, then North 36 Degrees Eaft one Hundred & twenty Eight rods to the River to ahemlock tree, on Kimbals Land then North 35 Degrees Weft fourteen rod on the River then North 7 Degrees West twenty-Eight rods then North 47. Degrees West forty-Eight rod to a Elmn. then West 5 Degrees South Eighty Eight rods on Kimbals Land to a heap of Stones Kamps Corner then West 6 Degrees South Eighty-Six rods on Kamps Land to the River thence bounding on the River fourteen rod, then East ten Degrees North twenty rod to where it began. Surveyed by Abraham Willard and approved by Samuel Johnson, Benjamin Redington & Benjamin Goodridge Committee

Recorded June ye 4th 1792

Pr Joseph Hartwell proprietors Clark

# [66] MAJR JAMES RICHARDSON of Leominster

This Being a Plan of a Certain Track of Land Iving Fitchburg on flat Rock Hill now belonging to Mair James Richardson of Leominster Lies as is Described on the plan. beginning at a mapple tree the Sowest Corner of Said Land East 24 Degrees South 170 rod to aheap of Stones on a Ledge. Moorles Corner, then North 11 Degrees Eaft 111 rod to a heap of Stones Called Benja Frofts corner. then weft 3 Degrees South 102 Rod to the Soweft Corner of Mr. Frofts Land there making an angle runing north Six rod there making an angle runing Weft 21 rod on the Highway there making an angle runing South 16 Degrees weft 26 rod 1/2 there making an angle runing weft 16 Degrees ½ South 50 rod to where it began this above Said plan Contains 67 acres and one Hundred & two rod Excluding the High way Leading to the Meeting House

Survaid by Abraham Willard of Fitchburg Survaier of Land

october ye 31<sup>ft</sup> 1781 Abraham Willard the above Plan Excepted and approved of by the Commettee appointed by the Proprietors of Lunenburg Recorded ye 6<sup>th</sup> Day of may 1782

P Joseph Hartwell Proprietors Clerk

April ye 16th 1782.

then Survayed ten acres & Six rod of Common or undivided Land in the Noreafterly Part of Lunenburg. Bounded Eaft on Jonathan Adams Land Northerly on Colledge Land so Called and Wefterly on Jeremiah Belchers Land and Southerly, part on Auftens Land and part on Minifterial Land and part on Thuftens Land. it Begins at a heep of Stones the South Corner and Runs North 29 Degrees Eaft. 13. rod to a heep of Stones and then Weft 29. Degrees North 146 rod to a heep of Stones and then South 22 Degrees Eaft 15 rod to a heep of Stones and then Straight to the Corner first mentioned 134 rod, and it is Laid out to Majr James Richardson by the Commettee appointted by the Proprietors

7 James Boutell Survayer

Recorded ye 6th Day of may 1782.

7 Joseph Hartwell Proprietors Clerk

#### April ye 17th 1782.

Then Survayed twenty four acres and Sixty four rod of Land in the Eaft part of Lunenburg it is Common or undivided Land Bounded Northeaft on Nathaniel Harreds Land and Southeaft on John Dunfmores Land and weft on Land unknown & part on Gordens meadow so Called it begins at a heep of Stones and a white oak Stand at the North Corner and Runs Eaft 43 Degrees South 76 rod to a heep of Stones and then Weft 42 Degrees South. 100, rod to a pitch pine tree Blowed Down or fell Down and then it Runs Straight to the Corner first mentioned and it is Laid out to Majr James Richardson By the Commettee appointed by the Proprietors

7 James Boutell Survayer

Recorded ye 6th Day of may 1782

7 Joseph Hartwell Proprietors Clerk

# [66<sup>2</sup>] April ye 17<sup>th</sup> 1782.

Then Survayed two acres and 120. Rod of Common or undivided Land in the Eaft part of Lunenburg Bounded weft on a road and Noreaft on John Richards Land and Southeaft on Land unknown who owns it Begins at a heap of Stones, at the South Corner and Runs north one Degree Weft 78 rod to Cheftnut tree and then South 22 Degrees Eaft 32 rod and a half to a heap of Stones and then Straight to the Corner first mentioned and it is Laid out for Maj<sup>r</sup> James Richardson by the Committee appointed by the Proprietors philip Goodridge Samuel Johnson

7' James Boutell Survayer Recorded the 3<sup>d</sup> Day of october 1782 T' Joseph Hartwell Proprietors Clerk

#### Lunenburg June ve 4th 1782

then Surveyed for Majr James Richardson 22 acres of Common or undivided Land Lying in the Northeast Part of Lunenburg by the Committee appointed for that purpose and it begins at a heap of Stones and Runs East 36 Degrees South 68 rod on Mr Thustins Land to a heep of Stones and then West 18 Degrees North 62 rod on Thomas Harkness Land to a Chestnut tree and then West 33 Degrees North 43 rod on Gordons Land to a white pine Stand and Stones and then North 22 Degrees East 65 rod on Lent Philip Goodridges Land to a heep of tones and then East 23 Degrees South 43 rod on Land Called Ministerial Land and then it runs Southwesterly on Said Thustins Land Straight to the Corner first mentioned

T' James Boutell Surveyer Recorded the 3<sup>d</sup> Day of october 1782. T' Joseph Hartwell Proprietors Clerk

# Ashby November ye 9th 1787

Laid out by the Committee appointed Eight acres and an half of Common Land for Majr. James Richardson Clamer and it lyeth in the South part of Afhby. Beginning at a Corner of a Stonewall on the Southwest Side of the road Leading from Fitchburg to ashby and runs northerly by the road two rod to a heep of Stones in the Line of the Land laid out to Clark & Ball and then South 36 Degrees West fifty-four rod, to a heep of Stones a Corner of Said Clarks and Balls Land, and then South five Degrees West 49, rod on Weatherbees Land to a heep of Stones the Corner between Wetherbee and Fuller and then South two Degrees Eaft 28 rod to a red-oak tree and then it runs northeafterly on Land Straight to the Corner first mentioned

7 James Boutell Surveyer

Philip Goodridge Committee

Recorded ve 10th of December 1793

7 Joseph Hartwell Proprietors Clark

[68] Know all men by these Prefents that we George Kimball Gent and Jedidiah Bailey Yeoman & Josiah Stearns Gent all of Lunenburg in the County of Worcefter and Common Wealth of Massachusetts a Committee for and in behalf of Said Town have for and in confideration of the Sum of Seventy three pounds two Shillings to us in hand paid before the enfealing hereof (for the ufe of the Town) by the proprietors of the TownShip of Lunenburg aforesaid have Bargined Sold and by these prefents do bergin Sell Convay Releafe and forever Ouitelaim unto them the Said Proprietors their Heirs and assigns all the Right title and priviledge that aforefaid Town of Lunenburg has to Eighty nine acres of Land being the Remaining part of five hundred acres of Land that the Said Proprietors were Directed by the General Court to Lay out for the Support of a School and Minister within Said Town

And we the abovesaid George Jedidiah and Josiah for and in behalf of the Town of Lunenburg aforesaid do Exonerate, acquit and for ever Discharge Them the Said Proprietors there Heirs and assigns from all and every part and parfel thereof .

In witness whereof we have hereunto Set our hands and Seals this First Day of January one thousand Seven Hundred and Eighty three and in Seventh year of the Independence of America.

in prefence of George Kimball (S L)
Thomas Harknefs Jedidiah Bailey (S L)
Jofhua Martin Jun! Josiah Stearns (S L)

Recorded the 2<sup>d</sup> Day of January 1783 per. Joseph Hartwell Proprietors Clerk

Know all men by these presents that I James Richardson of Leomister in the County of Worcester and Common wealth of Mafsachufetts Gent for and in Confideration of two pounds to me in hand paid by the proprietors of the Township of Lunenburg in the County aforefaid, the Recept where of I do hereby acknowledge have Released Remised and by these presents Do for ever Quitclame unto them the Said proprietors all the Right title and Interest which I have or may hereafter pretend to have to any of the Common Lands in Said Township by Virtue of a purchase made of them the said proprietors at a Vandue may ve Seventh Seventeen Hundred & Eighty one which has not as yet been Surveyed to me by the Committee of Said proprietors and I do hereby fully and absolutely acquit the Same unto them the Said proprietors forever in witness whereof I the Said James Richardfon have hereunto fet my hand and Seal this fourteenth Day of January one thousand Seven Hundred & ninty four. Signed Sealed & Dilivered

in prefents of us James Richardson (S L)
Eleazer Houghton
Benja Goodridge
Recorded the 30<sup>th</sup> day of may 1794

†\* Joseph Hartwell Clark

[69] Lunenburg Sept the 16th 1784.

then Laid out by the Proprietors Committee appointed, two acres and a quarter of Common Land lying in the Northeafterly part of Lunenburg Bounded South on Mr. Goulds Land West on Daniel Chapmans Land. North on Co. Bellowsses Land. and East on Lieut Goodridges Land. and it begins at a pine Stump which is a

Corner of Said Goulds and Said Chapmans Land, and Runs North 35 Degrees Eaft 42. rod to a Corner to be made and then North 11 Degrees Weft 28 rod to a heep of Stones and then Weft 42 Degrees South 11 rod to a heep of Stones and then South 30 Degrees Eaft 15 rod to a heep of Stones and then Straight to the Corner first mentioned

7 James Boutell Survayer

Recorded ye 25th of January 1785 P Joseph Hartwell Proprietors Clarke

#### December ye 27th 1794

Serveyed for the proprietors 17 acres and 115 rod of Land. by order of the proprietors Committee— Begining at the Southeast corner and runs North 25 Degrees East one hundred & 26 rod on Land Laid out to Harward then west 38 Degrees South one Hundred and Eight rod on Bridges Land and then East 56 Degrees South 53 rod to where it began

Surveyed by David Kilburn and approved of by the Committee viz. Benja Redington Benja Goodridge and Benja Johnson

Recorded may ye 28th 1795

P Joseph Hartwell proprietors Clark

# [70] Leominster may the forth 1789

To the Committee apointed by the Proprietors of Lunenburg to Lay out the Common Lands in Lunenburg Gent this is to Defire you to give Mr Netht Haiftings a deed of a peace of Land Joyning to Eleazer Houghton and Gordon and Kilborn after he has Satisfied you for your troble your Humb! Sert

James Richardson

agreeable to the a bove the follow plan is by order of the above Said Committee.

Begining at the Southwest corner and runs 27 Degrees north three rod & half then East 9 Degrees north Eight rod on Andrew mitchel then Notherly twenty rod on Gordon then west 29 Degree South fifteen rod on Kilborn the Same point three rod to Eleazer Houghtons Land then South 19 Degrees East fourteen rod and half on Houghtons to where it began this Common Land Survayed for the Proprietors Committee

April ye 30th 1789 and there is one acre and half & Eight rod

David Kilburn Surveyer

Philip Goodridge Benja Redington Benja Goodridge

7 Joseph Hartwell Clark

[71] this Track of Land Commonly Called Tophet Swamp

This is a plan of ninety-four acres of undevided Land lying in the South part of Fitchburg bounding South on the Town Line & Southwest on Land Laid out to mr pool & north on Capt Cowdens Land & East on Kendal Boutells Land begining at a maple tree the Southeast Corner runing West 6 Degrees North 61 rod to a popler Stand there making an angle runing North 36 Degrees west 190 rod to Stake and Stones there making an angle & runing 11 rod to a hemlock tree there making an angle runing East 13 Degrees South 144 rod to Stake & Stones there making an angle runing South 11 Degrees East 140 rod to where it began. James Boutell Surveyer. by order of the Committee appointed, and approved of by Said Committee viz Benjamin Redington Benjamin Goodridge Ephraim Wetherbe

7) Joseph Hartwell proprietors Clark

# [72] September the 20<sup>th</sup> 1793.

then Surveyed for Majr James Richardson ten acres & forty rod of Land lying in Fitchburg, it begins at a hemlock tree in David Pratts Line on the bank of the river and runs Weft 12 Degrees 30 minits South 203 rod on Land of Said Pratt and on Land that was Laid out to Eleazer Houghton to a Stump on the bank of Said

river and then it runs Down the river to the first mentioned hemlock approved of by the proprietors Committee viz. Phillip Goodridge Benja Goodridge Benja Redington Recorded December ye 10th 1793.

David Kilburn Surveyer 🔁 Joseph Hartwell proprietors Clark

Laid out by the Committee appoyented three acres and one Hundred and twelve rod of Land Lying in Afhby for Maj. James Richardson Clamer. it begins at the Northwest Corner and runs South 28 Degrees 30 minits west 32 rod then East 29 Degrees South 18 rod then North 29 Degrees East 32 rod on Land Laid out to Wheler & boal then West 29 Degrees North 19 rod on Said Wheler & Boal to where it began Serveyed by David Kilburn and approved of by the Committee viz Phillip Goodridge Benja Goodridge and Benja Redington.

Recorded the 10th December 1793

Joseph Hartwell proprietors Clark

Laid out by the Committee appointed one acre & half of Land Lying in Fitchburg for Majr James Richardson Clamer it begins at a white oak tree at the North Side of the river and runs Eaft 2 Degrees 30 minits North 35 rod to Said river then up Said river 48 rod to where it began Serveyed by David Kilbourn and approved of by the Committee viz Philip Goodridge Benja Goodridge and Benja Redington

Recorded the 10<sup>th</sup> of December 1793

Joseph Hartwell proprietors

Clark

# [73] Fitchburg November ye 15th 1794

Laid out by the Committee appointed twenty Seven acres and Seventy three rod Common Land for the proprietors of Lunenburg and it lyeth in Fitchburg Beginning at the northeaft Corner of Said Land and runs South 17 Degrees Eaft 82 rod then weft 5 Degrees North 159 rod then Eaft 74, rod then North 19 Degrees 30 min-

its Eaft 61 rod on Land of Dea? Thursten then East 31 Degrees South 25 rod on Land of Edward Scot then North 41 Degrees East 27 rod on Land of Said Scot to where it began

David Kilburn Surveyer

Recorded the 26th of may 1803

by me Joseph Hartwell proprietors Clark

Benjamin Redington Benjamin Goodridge Benjamin Johnson Proprietors Committee

[78] At a Legal Meeting of the origanal Proproprietors of the Town of Lunenburg or their Legal Representitives on the Seventh Day of April anno Domini 1780

article 3<sup>d</sup> Voted that the Said Proprietors will Sell the whole of the Common Lands that belong to Said Proprietors at Vendue in Lunenburg Fitchburg or Asby

article 4 Voted that Co<sup>n</sup> Aaron Willard Advertife the aforesaid Common Lands Laying in Lunenburg Fitchburg or af hby for Publick Sale at Vendue to the highest Biders as the Law Derects

Coppy Advertifment To be Sold at Publick Venof Advert due at the House of Mr Jedediah Estebrooks Inholder in Lunenburg on wensday the 18th Day of October next at Publick Vendue to the highest Bider

200 acres of Land in the Southwesterly part of Fitchburg

200 do within a Quater of mile of the meeting house

100 in the South Part of Fitchburg

200 in the North part do

100 in the South Easterly Part of Fitchburg and Sund<sup>y</sup> other Peaces of Land in Fitchburg & Lunenburg Two many to be Enumerated the above Said Advertifment was published in the Boston News Papers Six weeks before S<sup>d</sup> Sale on the 18 Day of october 1780

Pr Aaron Willard

account of the Sales of the Common Lands in Fitchburg & Lunenburg and who Conveyed to that were Sold

on the 18 <sup>th</sup> Day of october 1780 and the S Lands Sold according to the conditions of Sale	Sums	Sa	id
william Thulo 20 acres @ 27/ pr acre ajoing to his own Land	27	7,7	
Philip Goodridge 8 acres over mulpus @ 8/6		0	
pr acre	3	8	
Thomas Wilder 4½ acres by unachualem Pond	10	10	
@ 48/ pr acre	10	16	
Benja Goodridge by his own Lands 1 acre & 157 rods @ 20/	0	0	
,	2	0	
David Prat 188 acres Rolestone hill @ 16/6 —	199	2	
Aaron Willard 88 acres by whitneys Land @	~ .	10	0
2.7	14	16	O
Joseph Paterson & others 48 acres by Hospital @ 18/ — — — — — — — —	40		
	43		
James Richardson Manofnet 85 accres @ 11/-	46		
Jonathan wood $42\frac{1}{2}$ acres @ $20/$	42	10	
Jofiah Willard 7¼ acres East Side of River and 2 Islands near Fitchburg meeting house deeded to Thos Cowden @ £3, 15, 0	27	3	9
Thadeus Cummings 27½ acres near weatherbes			
mills @ 8/ — — — — — —	11	00	
Benja Redington & others 51 acres @ 12/6 —	31	17	6
Eleazer Houghton Jun. 50 acres at 8/0 pr acre	20	00	0
Leu <sup>t</sup> Philip Goodridge 46 acres near Pearl hill			
@ 32/ — — — — — —	73	12	
Joshua martin Jun! 42 acres at 20/0 pr acre —	42	00	0
Edward Scott 20 acres ajoining his own Land			
@ 12/	12	-0	
Benjamin Redington 55 acres fifty rod near E			
Scotts @ 5/4 — — — — — —	14	15	0
James Richardson 67 acres 102 rod 4/ .	13	10	6
Eleazar Houghton Jun & others near the Hof-			
pital 74 acres @ 7/6 — — — —	27	15	
James Richardson all the Common Lands not Surveyed before the 7 Day of may 1781 that belong to the origanal Proprietors of Lunenburg Laying within the origanl Bounds of S <sup>d</sup> Township is Sold to S <sup>d</sup> Rich-(ardson his observing the conditions of Sale according to a Vote of S <sup>d</sup> Propretors yellow of Township is Sold to S <sup>d</sup> Sale according to a Vote of S <sup>d</sup> Propretors yellow of Township is Sold to S <sup>d</sup> Sale according to a Vote of S <sup>d</sup> Propretors yellow of Township is Sold to S <sup>d</sup> Sale according to a Vote of S <sup>d</sup> Propretors yellow of Sale according to a Vote of S <sup>d</sup> Propretors yellow of Sale according to a Vote of S <sup>d</sup> Propretors yellow of Sale according to a Vote of S <sup>d</sup> Propretors yellow of Sale according to a Vote of Sale according to the Vote of	3	3	

Meet on ajornment ye third Day of December, 1781

Bid off by Leu! Philip Goodridge a Certain Track of Land Lying in Fitchburg between Joseph Lows and Daniel Putnams Lands at 27/0 per acre

per. Joseph Hartwell Proprietors Clark

#### [80] Worcefter is

At the Request of a Sufficient Number of Proprietors of the Town of Lunenburg to me Derected in writing under their hands Requesting I would Issue my worrent for calling a proprietors meeting to act on the Several articles hereafter mentioned viz<sup>t</sup>:

feal

These are therefore in the Name of the government and People of the State of the Massachusetts Bay to notifie and worn you the Said Proprietors to meet at the house of Mr Jede-

diah Eftebrook in Lunenburg on the Tenth Day Day of may next at one of the Clock in the afternoon then & there being met & Duly formed

11y To chuse a Moderator to govern Said Meeting

2<sup>ly</sup> To hear the Report of the Committe appointed to Survey the Common Lands that belongs to the proprietors aforesaid

3<sup>ly</sup> To See if the Proprietors will Sell the whole of their Common Lands or any part thereof or make Devifion of the Same

41y To See if the proprietors will chuse a Treasurer

5<sup>ly</sup> To See if the Proprietors will chuse a committe to Settle accompts with those Persons that have Done Service or that Shall hereafter Do Service for Said Proprietors and give orders on the Treasurer for the Payment of the Same

6ly To See if the Proprietors will Raife money to pay those that that have Done Service for them or pay them in Land agreeable to a former Vote of the Said Proprietors and chuse any officers the Proprietors Shall think Necessary

Given under my hand and Seal at Lunenburg this Seventeen Day of April Anoque Domini 1780 At a meeting Legally warned the Proprietors of the Common and undevided Lands in the Towns of Lunenburg & Fitchburg met at the house of M<sup>r</sup> Jedediah Estebrook in Lunenburg on Wensday the Tenth Day of may anno Domini 1780

 $1^{\mathrm{ly}}$  Voted and chose Aaron Willard Moderator to govern  $S^{\mathrm{d}}$  meeting

2d article not acted on

3ly Voted to Sell the whole of the common and undevided Lands that belong to Said Proprietors Laying in Lunenburg Fitchburg or Ashby at Vendue

41y Voted & chofe Mr Benja Redington Treasurer

5<sup>1y</sup> Voted to chuse a committe to Receive any accompts from any and Every person that have done Service or Shall do Service for Said Proprietors before the adjournment of this meeting and Lay them before the Proprietors at their next meeting for their acceptance Voted & chose Maj<sup>r</sup> James Richardson Cap<sup>t</sup> Reuben Gibson and M<sup>r</sup> Benj<sup>a</sup> Goodridge Committe for the above purpose

6<sup>ly</sup> Voted that Coll Aaron Willard Advertife the aforesaid Common Lands Laying in Lunenburg Fitchburg or Asby for Publick Sale at Vendue to the highest Bider as the Law Derects

Voted & chose  $Benj^a$  Goodridge collecttor for Said Proprietors

Voted to Ajorn this meeting to the Laft wensday in August next being the thirtyeth Day to meet at this place at nine of the clock Wensday

Aaron Willard Moderator

Recorded Sept ye 11 1780

Wensday August ye 30 1780 being met according to AdJornment and Duly formed

Voted further to Adjorn this meeting to monday the ninth Day of october next nine o Clock to this Place

Aaron Willard moderator

Recorded Sept 11 1780

monday october ninth 1780 met accorind to Ajornment

Voted that this meeting be disovled

Aaron Willard moderator

Recorded octor 17 1780

Edward Hartwell proprietors
Clerk

#### [81] Worcester s

At the Request of a Sufficient Number of the Proprietors of the Town of Lunenburg to me Derected in writing under their hands Requesting that I would Isuc my Warrent for Calling a Proprietors meeting to act on the Several articles hereafter mentioned

These are therefore in the Name of the government and People of Massachusetts Bay in New England to Notifie and worn you the Said Proprietors to meet at the house of mr Jedediah Estebrooks in Lunenburg on wensday the thirtyeth Day of this Instant August at one of the clock in the afternoon then and there being met & Duly formed

11y To chuse a moderator to govern Said meeting

2<sup>ly</sup> To See if the Proprietors will chuse a Committe to make Sale of all the Common and undevided Lands that belong to the origanal Proprietors of the Town of Lunenburg their Heirs or Assigns Laying and being in what is now Called Lunenburg Fitchburg or Ashby to be Sold at Publick Vendue So Soon as Said Proprietors Shall think fit or at Private Sale

3<sup>ly</sup> To See if Said Proprietors aforesaid will Impower the aforesaid Committe when chosen to give warrentte deeds in behalf of Said Proprietors to and Every Person that Shall Said Lands or any part thereof also Receive the purchase money ariseing by Said Sales and pay the Same to Each of Said Proprietors or their Legal Representitives according to their Equal proportion and Interest in Said Common Lands first deducting out of Said monies ariseing by Said Sales So much as will pay the charges that have arisen on Said Common Lands and their Just Proportion of Debts Due from Said Proprietors

to any Perfon or Perfons that have Done Services for the aforesaid Proprietors and give Said Committe any further Instructions with Regard to the Premises they Shall think proper

4<sup>ly</sup> To chuse any other Committe or Committee officer or officers that the Proprietors Shall think Neces-

sarv

given under my hand and Seal at Lunenburg this Tenth Day of August anno Domini 1780

Edward Hartwell proprietors Clerk

At a Meeting of the original Proprietors of Lunenburg or their Legal Representatives Legally warned and to be holden at the house of M<sup>r</sup> Jedediah Estebrook in Lunenburg afores<sup>d</sup> on wensday the thirtyeth day of August Anno Domini Seventeen hundred and Eighty being met and Duly formed

first Voted and chose Co<sup>II</sup> Aaron Willard moderator to govern S<sup>d</sup> meeting

2d<sup>ly</sup> Voted to chuse five men to be a Committe to make Sale of all the Common and undevided Lands that did originally belong to the Proprietors of Lunenburg and not already Devided Said Lands to be Sold at Publick Vendue to the highest Bider Except Such Pecess as the S<sup>d</sup> Proprietors Shall order otherwise to be disposed of

3<sup>dly</sup> Voted and choic Co<sup>ll</sup> Aaron Willard M<sup>r</sup> Benjamin Redington Leu<sup>t</sup> Philip Goodridge Cap<sup>t</sup> Reuben Gibson & m<sup>r</sup> Benjamin Goodridge to be a Committe to Sell all the Common and undevided Lands aforesaid at Publick Vendue to the Higheft Bider Except those peaces or parcles of Land that the Said Proprietors Shall order to be otherways Disposed of

4<sup>ly</sup> Voted that Coll Aaron Willard Advertife Said Lands to be Sold at Publick Vendue on the Eighteenth Day of october next at the house of Mr Jedediah Estebrook at one oClock

5<sup>ly</sup> Voted that the aforesaid Coll Aaron Willard Leut Philip Goodridge Benjamin Redington Capt Reuben Gibson and Benjamin Goodridge be a committe fully Authorized and impowered to Sell and Convey all and Every

peace and parcel of the common Lands that are undevided that belong to the origin original Proprietors of Lunenburg their Heirs or Assigns Laving and being in Lunenburg Fitchburg or Asby (Except those Peaces of Land that Said Proprietors Shall order to be otherways Sold or Disposed of) and that the said Committe or any three of them be fully Impowered in Bhalf of Said Proprietors their Heirs or Afsigns to Sign Execute and Deliver good and Suffient Deeds of Sale and conveyance and worrentte to every Perfon or Persons that shall Purchase any of the Lands aforefd and also to Receive the money arifing by Sd Sales and to pay the Same to the Proprietors or their Legal Representatives in Equal Proportion according [82] according to their Interest in Said common Lands after first Deducting out of the monies ariseing by Said Sales So much as will pay the charges that have arisen on Said Lands and their Just proportion of Debts Due to any Perfon or Perfons that have Done Service for Said Proprietors

Voted to Ajourn this meeting to monday october 9 1780 at one oClock afternoon to this Place

Aaron Willard Moderator

Recorded Sept 20 1780

Edward Hartwell proprietors Clerk

october ninth 1780 met at the house of mr Jedediah Estebrook in Lunenburg according to ajournment and being formed

first Voted to give the Committe of Sales appointed to Sell the Common Lands belonging to the Proprietors of Lunenburg the following Instructions Viz<sup>tt</sup> that the Large Peaces of Land be Divided into fifty acres Lots as near as may be be Ecept Two Peaces called Rolestone hill & monosnet hill that Every purchaser pay one third part of the purchase money that the Land he Buys is Sold for Down and the other Two third parts in one month after the S<sup>d</sup> Eighteenth Day of october 1780 the time of Sale or forseit & Loose what money he payed Down and Every Person when he has Compleated the payment of his purchase money in manner afores<sup>d</sup> to Receive a good

deed of worrentte the Lands aforesaid to be sold for Spainish milled Dollers at Six Shillings Each or gold Equelent

Voted to ajorn this meeting to the Eighteenth Day of october Inftant to this Place at Eight o Clock in Morning

Aaron Willard moderator

Recorded october 10 1780

october Eighteenth 1780 at Eight oClock in morning then met at the house of M<sup>r</sup> Jedediah Estebrook according to ajornment and being formed

first Voted that Aaron Willard Benjamin Redington Philip Goodridge Reuben Gibson and Benjamin Goodridge the Committe for sale of the Common Lands belonging to the Proprietors of Lunenburg be further impowred to Sell all the Common Lands on Northfeild Road so called at private Sale and give warrentte Deeds of Said Lands in the same manner & form as they are impowered to give Deeds of the other Common Lands

2<sup>dly</sup> Voted further to impower the aforesaid Committe to profecute all Trefpasses on Said Proprietors Lands or to Settle the Same with any and Every person or persons that have committed any Trespasses or Trespass on Said Proprietors Lands and Receive Such Satisfaction as they Shall think fit also in the Name of the Said Proprietors and on their Behalf to Bring any action or actions in the Law that Shall be sound Necessary for the prosecution of any Trespasses or for Removeing any Incroachments or any unlawfull Entrys or Detainers of Said Proprietors Lands aforesaid

3<sup>dly</sup> Voted that the Committe of Sales be ordered to take Such Security of those persons who Shall Bid of any of the Common Lands as they shall think fit in Liue or instead of the Earnest money ordered in a former Vote to be paid Down also that the Lands aforesaid be sold for Spainish milled Dollers at Six Shillings Each or Gold Equevalent or paper Continental Currency the Exchange to be Equal to Seventy Two paper Dollers for one Silver Doller

41y Voted & chofe Aaron Willard Proprietors Clerk

Recorded october ye 20 1780

Aaron Willard moderator

Voted to ajorn this meeting to 10 oClock in the morning october 19 1780

Recorded october ve 20 1780

Aaron Willard moderator

october nineteenth 1780 at Ten o Clock in the morning being met according to ajornment and Duly formed

Voted further to ajorn this meeting to November next the Twentyeth Day three o clock in the afternoon to this place

Recorded october ye 20 1780.

Aaron Willard moderator.

[83] November ye 20 1780 being met at the House of Mr Jedediah Estebrook Inholder in Lunenburg according to adjornment and being Duly Formed

Voted that there be one month allowed to those that have purchased Lands of the Proprietors of the Town of Lunenburg at Publick Sale on the Eighteenth Day of october Last to compleat and make out the whole of the purchase money that Remains Due from Each Person Respectively or make out to the Committe of Sales Such Security as they Shall Judge Sufficient or their Lands will be Exposed again to Sale in Such way and manner as the Said Proprietors Shall think proper

Voted further to adjorn this meeting to the Twentyeth Day of December next to the House of Leu<sup>t</sup> Philip Goodridge Inholder in Lunenburg at Ten oClock fore noon sales also ajorned

Aaron Willard moderator

Recorded Nov<sup>r</sup> 22 1780

Edward Hartwell proprietors Clerk

Decem<sup>r</sup> y<sup>e</sup> 20 1780 being, met at the House of Leut Philip Goodridge Inholder in Lunenburg according to adjornment and being Duly formed

Voted that the sales of all the Common Lands not sold belonging to the Proprietors of the Town of Lunenburg be Advertifed by the Committe of Sales on the first monday of marh next in the Towns of Lunenburg Fitchburg & Leominster notificing that the Lands aforesaid will be sold at Publick Vendue to the highest biders on monday the Seventh Day of may next at the house of Philip Goodridge Inholder in Lunenburg at Ten of the Clock

2<sup>dly</sup> Voted to adjorn this meeting to monday the Seventh Day of may next to the house of Leut Philip Goodridge Inholder in Lunenburg to Ten oClock before noon the sales also ajorned to the Time & place afores<sup>d</sup>

Recorded Deember 25 1780

pr Aaron Willard Proprietors Cleark

may ye 7: 1781 being met and Duly Formed at the House of Leut Phillip Goodridge Inholder in Lunenburg agreeable to the Last ajornment

Voted that the Committee of Sales Sell all the Common & undevided Lands belonging to the Proprietors of Lunenburg this Day at Publick Vendue to the highest Bider Except those Lands the said Proprietors shall otherwise order agreable to a former Vote of said Proprietors

2<sup>dly</sup> Voted that all the Common and undevided Lands that is not already Surveyed be Sold at Publick Vendue this Day to the higheft Bider the Purchafer or purchafers of S<sup>d</sup> Lands to be at the Expence of the Survey of Said Lands and in Surveying Said Lands he or they observe the Rules and orders of the Said Proprietors in their former Surveys of Common and undivided Lands belonging to Said Proprietors and when any of Said Surveys are compleated and properly Certified by the Committee & Surveyor who Surveyed the Same on Receiveing Such Certificate the Committe of Sales are ordered to give Sufficient Deeds of the Said Lands agreeable to a former vote of Said Proprietors for conviying their Common Lands Sold at Vendue

3<sup>dly</sup> Voted that the Committe of Sales are Derected to Sue all who have not Payed up their Securitys that bid of Lands belonging to Said Proprietors and was Sold on the Eighteenth Day of october Laft or Complyed with the Conditions of Sale

4<sup>ty</sup> Voted that all Perfons who have this Day Purchased any of the Proprietors Lands of the Town of Lunenburg be allowed three months for the payment of their Purchase money they giveing proper Security for Said money to the Committe of Sales imediately

51y Voted that the charge of this meeting be to the

Proprietors of the Town of Lunenburg

6ly Voted to ajorn this meeting to Tuesday the 29 of this Inftant may at one oClock A M to this Place Voted that the Sales be also ajorned to Time & place afores<sup>d</sup>

Record may 20 1781

pr Aaron Willard Proprietors Clerk.

[84] May y<sup>c</sup> 29 1781 being met and Formed at the house of Lut Philip Goodridge inholder in Lunenburg according to ajornment

1<sup>ly</sup> Voted that the committe that attended the Surveyers that Surveyed the Common Lands belonging to the Proprietors of the Town of Lunenburg Receive Six Shillings or a Spainifh milled Doller Each for Each Day they were in S<sup>d</sup> Service and that Each Surveyor Receive nine Shillings Like money for Each Day they were in Said Service also that the Liquor neefsary for S<sup>d</sup> Surveys be at the Expence of the Proprietors afores<sup>d</sup>

2<sup>dly</sup> Voted that the Committe of Sales Receive and pass all accomts againft Said Proprietors and Liquadate the Same for Payment and pay S<sup>d</sup> accomts So far as they

Shall appear Just to them

3<sup>ty</sup> Voted that the Committe of Sales advertife the Common Lands belonging to the Proprietors of Lunenburg and unsold and not otherwife ordered to be Disposposed of to be Sold at the house of Capt Thomas Cowdin inholder in Fitchburg on monday June 25<sup>th</sup> next to the highest Bidder at Publick Vendue and that the Committe aforesaid Advertise Said Sale by Posting the Same in the Towns of Lunenburg Fitchburg & Leominister

4<sup>ly</sup> Voted to ajorn this meeting to the 25<sup>th</sup> Day June next Two oClock A M To the House of Cap<sup>t</sup> Thomas Cowdin Inholder in Fitchburg

Record June 27 1781

pr Aaron Willard Proprietors Clark

## June 25 178

being met & Duly formed at the house of Capt Thomas Cowdin Inholder in Fitchburg according to the Last ajornment may 29 1781

1<sup>ty</sup> Voted to Sell the Common Lands belonging to the Proprietors of according to the Vote of Said Proprietors at their Laft meeting may y<sup>e</sup> 29 1781 also proceded to Sell the following Peaces of Land in fichburg Viz<sup>tt</sup> To Eleazar Houghton Jun<sup>r</sup> & Reuben Smith 74 acres ajoining to the Hofpital Farm So Called @ 7/6 p<sup>r</sup> acre 20 ares to Edward Scott ajoining to his own Land @ 12/ pr acre 64 acres to Benjamin Redington ajoining to S<sup>d</sup> Scotts Land @ 5/6 pr acre also 73 acres of Land to James Richardson ajoining to the Laft mentioned Peace to James Richardfon @ 4/ pr acre

2<sup>ly</sup> Voted that the charge of this meeting be paid by the Proprietors of Lunenburg

3<sup>ly</sup> Voted to ajorn this meeting to monday the ninth Day of July next to the house of Leut Philip Goodridge in Lunenburg Inholder at 3 oclock P M the Sales are also ajorned to Time & place afores<sup>d</sup>

Recorded June 27 1781

pr Aaron Willard Proprietors Clark

July ye 9th 1781. meet according to Adjornment

 $1.^{ly}$  Voted to Adjorn the Sale of the Common Land to the next meeting

2.1y Voted that the Commettee of Sale be Directed to Settel with all those Persons that have Encroched upon the Northfield Road So Called and make Report at the adjoyrnment of this Meeting

 $3^{ly}$  Voted that the Expence of this meeting be at the Charge of the Proprietors

4ly Voted to adjoyrn this meeting to the first monday in Sept next at one o Clock in the after noon to the house of Leut Philip Goodridge in Lunenburg

Recorded october  $y^e \stackrel{2d}{=} 1781$ 

Pr Joseph Hartwell Proprietors Clark

September 3<sup>d</sup> 1781 meet at the house of Leu! Philip Goodridge according to ajornment

Voted to ajorn this meeting to the first munday in october next also Voted to ajorn the Sale to the Same Day to meet at this Place at one Clock afternoon

Recorded 3d october 1781

pr Joseph Hartwell Clark

[85] October ye 1st 1781 Being Meet at the House of Leu! Philip Goodridge Inholder in Lunenburg according to ajornment and being Duly formed Choose Leut Philip Goodridge Modirator

 $1^{ly}$  Voted to alow Edward Hartwell Efq. two pounds Eight Shillings on his account for Services Don for the Propriators — — — — —

2ly Voted and Choose Samuel Johnson Commettee man in the Rome of Co!! Aaron Willard Deceased

 $3^{ly}$  Voted to ajorn this meeting to the first Munday of December next at the house of Leu<sup>t</sup> Philip Goodridge in Lunenburg at one Clock in the afternoon - - -

4<sup>ly</sup> Voted to ajorn the Sale of the Common Land to the next meeting

 $5^{1y}$  Voted the Charge of Said meeting be paid by the propriators

Philip Goodridge modrator.

Recorded 2d Day of October 1781

pr. Joseph Hartwell Propriators Clark

December the 3d 1781 Being Met according to ajornment at the House of Leut Philip Goodridge Inholder in Lunenburg being Duly formed, Said meeting being opened

11y Voted to pay Cor!! Joseph Bellows forty Shillings Silver money for the Rent of that place Person Eaton Improved this prefent year, provided faid place appeare to be faid Bellowses property by Lawfull Title. if not to Refund the faid money to the proprietors Commettee

21y Voted an addition of fix fhillings and Eight pence to the above forty fhillings of Rent for faid Place

31y Voted to Except of a plan maid by Abraham

Willard of a feartain Lott of Land Sold to Major James Richardson by the proprietor of Lunenburg

41y Voted the Coft of this Meeting be paid by the

proprietors

5<sup>ly</sup> Voted to jorn this Meeting to the 2<sup>d</sup> Munday of February Next at the House of Leu<sup>t</sup> Philip Goodridge Inholder in Lunenburg at one a Clock afternoon

Philip Goodridge Modirator

Recorded ye 4 Day of December 1781 per Joseph Hartwell Proprietors Clark

February y<sup>c</sup> 11<sup>th</sup> 1782. Being met according to ajornment at the House Leu<sup>t</sup> Philip Goodridge Inholder in Lunenburg, being Duly formed Said meeting being opened.

1.ft Voted. after the Publick Rights are made - up that the Commettee by private Sale or Public Vendue Dispose of the Lands un Sold as they think proper.

2.1y Voted that the Charge of this meeting be Paid

by the proprietors

3<sup>ly</sup> Voted to ajorn this Meeting to first Wednesday of June next at one a clock after-noon, at the House of Leut Philip Goodridge Inholder in Lunenburg

Philip Goodridge Modirator

Recorded  $y^e$  6<sup>th</sup> Day of march 1782

per Joseph Hartwell Proprietors Clerk

- [86] June ye 5th 1782 Being Met according to adjornment at the House of Leut Philip Goodridge Inholder in Lunenburg, being Duly formed said meeting being opened
- 1st Voted and appointed Leut Philip Goodridge one of the Proprietors Commettee of fales of Common Lands to be the Receiver of all the moneys Due to the Said Proprietors ariseing from the Sales of there Common Lands that are already Sold or may hereafter be Sold and other moneys that are or may be hereafter Due to Said Proprietors he giveing his obligation to be Lodged with the Proprietors Clerk that he will pay and Discharge himself of the Same agreeable to the orders of Said Propritors as he Shall Receive them from time to time

2<sup>ly</sup> Voted Choose Joseph Hartwell to asset the Commettee in making up their accounts of the Sale of the Common Lands of the proprietors of Lunenburg

3ly Voted the Expence of this meeting Shall be Charged on the proprietors

4<sup>ly</sup> Voted to adjorn this meeting to the nineteenth Day of August next at one a Clock after noon at the House of Leu! Philip Goodridge in Lunenburg Inholder Philip Goodridge Modirator

Recorded the 6<sup>th</sup> Day of May, 1782 per Joseph Hartwell proprietors Clerk

August the 19<sup>th</sup> 1782. Being Met according to Adjornment at the House of Leu! Philip Goodridge in Lunenburg Inholder being duly formed faid meeting being opened

first Voted, to Except M<sup>r</sup> Benja Redingtons Plan of a Lott of Land Lying by Edward Scotts Land

2<sup>ly</sup> Voted to adjorn this Meeting to the first Wednefday in october next at one a Clock after noon at this Place

Philip Goodridge Modirator Recorded the 20<sup>th</sup> Day of august 1782.

per. Joseph Hartwell Proprietors Clerk

October ye 2d 1782 Being Met according to Adjornment at the House of Leu! Philip Goodridge in Lunenburg Inholder being Duly formed d meeting opened.

Whereas Jofhua Martin Jun! Bought of the Proprietors Committee of Sales a Scertain Track of Land & Gave his note for the Same to Co!! Aaron Willard one of the Said Committee for the use of the Proprietors Said Willard Signing the Said note over to Do! John Taylor he the Said Taylor Sewing Said note Said Martin not Being able to attend Said Court the Action was Called out by Defolt

Therefore Voted the Committee of Sales Join with the abovefaid Jofhua Martin to Petition the Great and General Court that Said Martin have an hearing on Said action that Juftice may take place

2<sup>1y</sup> Voted if Said petition be answered Said Committee of Sales be and are hereby Impowered to Constitute one or more of Said Committee to join with the Sd Joshua martin to procicute the abovefaid action to final Judgment

31y Voted to Except of Two plans made by James

Boutell for Maj James Richardson

 $4^{\rm ly}$  Voted allow Capt Benja Goodridge account of £7 " 14 " 7

[87] 51y Voted the Expence of this Meeting be paid

by the Proprietors

6<sup>ly</sup> Voted to adjorn this Meeting to the Sixth Day of November next at the House of Mr James Patterson in Lunenburg Inholder at one a Clock after noon

Philip Goodridge Modirator

Recorded y<sup>e</sup> 3<sup>d</sup> Day of october 1782 per Joseph Hartwell Proprietors Clerk

November ye  $6^{th}$  1782 Being met according to adjornment at the House of M. James Pattersons in Lunenburg Inholder being Duly formed said meeting being opened.

2<sup>1y</sup> Voted to make up the Diffiency of the School Lott which is Eighty one acres in Securities Receved for the Common and undevided Lands Sold by the Proprietors Committee of Sales (in Lunenburg Fitchburg and Afhby) on an Equal Eaveridge per acre as Said Lands was Sold

3ly Voted the Expence of this meeting be paid by the Proprietors

41y Voted to adjorn this Meeting to the first Wednesday in January next at one a Clock after noon at this place

Philip Goodridge Modirator Recorded ye 7th Day of November 1782

per Joseph Hartwell Proprietors Clerk

[88] January ye 1st 1783 Being met according to Adjornment at the House of Mr James Patterson in Lunenburg Inholder. Being Duly formed Said meeting being opened.

1<sup>ft</sup> Voted to make up the Dificiency of the Ministerial Land which is Eight acres agreeable to a vote of the Proprietors at a meeting on the Sixth Day of November 1782 of making up the School Lott in Securities Receved for the Common and undivided Land Sold by the Proprietors Committee of Sales

2<sup>ly</sup> Voted to Chuse a Committee to Reckon with the Committee of Sales of the Proprietors of Lunenburg there Common and undevided Land and make Report at the adjornment of this meeting of there profeedings theron

31y Voted to Chuse three for the abovesaid Committee

4ly Voted and Chose Joseph Hartwell Thaddeus Commings and Eleazer Houghton Jung for Said Committee

- 5<sup>ly</sup> Voted Mr. Benja Redington & Capt Johna Martin give Securities in Behalf of the Proprietors of Lunenburg the Sum of Seventy three pounds two Shillings to the Towns Committee for the Dificiencies of the School Lott and Minifterial Lott the Said Benja Redington and Johna Martin to Receve the Same Sum of Leut Philip Goodridge the Recever of the Proprietors Securities of the Sales of the Common and undevided Lands of Said proprietors they giving the Said Philip Goodridge a Recept for the Same
- $6^{ly.}$  Voted the Expence of this meeting be paid by the Proprietors

7<sup>1y</sup> Voted to Adjorn this Meeting to the first Wednefday in February next at one a Clock after noon at this place.

Philip Goodridge Modirator Recorded the 2<sup>d</sup> Day of January 1783.

per Joseph Hartwell Proprietors Clerk

[89] February ye 5th 1783 Being meet according to adjornment at the House of Mr James Patterson in Lunenburg Inholder Being Duly formed Said meeting being opened.

first Voted and Chose Capt Benjamin Goodridge Modirator per-temperary.

the Committee Chofen to Reckon with the Committee of Sales not haveing finished Said Reckoning therefore

2ly Voted the Said Committee finish Said Reckoning and make Report at the Next adjornment of this Meeting 3ly Voted the Expence of this Meeting be paid by the Proprietors

4<sup>ly</sup> Voted adjorn this meeting to the first Wednesday of March next at one a Clock after noon at this place Benjamin Goodridge Moderator

Recorded the third Day of March 1783 per temry † Joseph Hartwell Proprietors Clerk

March  $y^c$  5<sup>th</sup> 1783 Being Meet according to adjornment at the House of  $M^r$  James Patterson in Lunenburg Inholder Said meeting Being opened.

first Voted the Committee to Reckon with the Committee of Sales make up their Settlement with Said Committee of Sales and make Report at the adjornment of this Meeting the Last munday of April next

 $2^{ly}$  Voted the Expence of this meeting be paid by the Proprietors

3<sup>ly</sup> Voted to adjorn this meeting to the Laft Munday of April next at the House of Lieu<sup>t</sup> Philip Goodridge in Lunenburg Inholder at one a Clock after noon

Benja Goodridge Modirator per tempeary

Recorded the Sixth Day of March 1783

Per Joseph Hartwell Proprietors Clerk

[90] April the 28th 1783 Being met according to adjornment at the House of Lieut Philip Goodridge in Lunenburg Inholder Said meeting being opened.

first Voted to Chuse a man to Confer with the Widow Willard and her Lawyer Concerning a Convayence of a Scertain Track of Land bid off by Co<sup>n</sup> Aaron Willard Late of Lunenburg Deceas<sup>n</sup> and go to the Judge of Probate with them to Settle the Same

 $2^{ly.}$  Voted and Choose Mr Benja Redington for the above purpose

 $3^{ly}$ . Voted the Expense of this Meeting which is  $\mathfrak{L}0 = 3 = 7 = 1$  be paid by the Proprietors

4<sup>ly</sup> Voted to adjorn this Meeting to the ninteenth Day of may next at this place at one a Clock after noon Benja Goodridge Moderator

per temporary

Recorded the 29<sup>th</sup> Day of April 1783 Joseph Hartwell Proprietors Clerk

May the 19<sup>th</sup> 1783 Being met according to adjornment at the House of Lieu<sup>t</sup> Philip Goodridge in Lunenburg Inholder Said meeting being opened.

first Voted to Chuse a Committee to Present an acount to the Commissioners on the Estate of Co. Aaron Willard Late of Lunenburg Deceaced of all the moneys the faid Willard Received of the Sales of the Common and undevided Lands belonging to the Proprietors

2<sup>ly.</sup> Voted and Chofe M<sup>r</sup> Benj<sup>a</sup> Redington and Cap<sup>t</sup> Benj<sup>a</sup> Goodridge for the aboveSaid Committee.

3ly Voted the Expence of this Meeting being three Shillings & four pence be paid by the Proprietors

4ly Voted to adjorn this meeting to the 18th Day of august next at this place at one a Clock after noon
Philip Goodridge Modirator

Recorded the 20<sup>th</sup> Day of May 1783 Joseph Hartwell Proprietors Clerk

[91] August the 18th 1783 Being Met according to adjornment at the House of Lieut Philip Goodridge in Lunenburg Inholder being Duly formed Said meeting being opned

first Voted to alone to Joseph Hartwell an account of two pounds Eleven Shillings and Eight pence for Services don for the Proprietors

2<sup>1y.</sup> Voted to allow Thaddeus Commings an account of one pound four Shillings for Services don for the Proprietors

3<sup>ly</sup> Voted to allow to Eleazer Houghton Jun. an account of fifteen Shillings for Services don for the Proprietors

4<sup>ly</sup> Voted to allow Cap! Benja Goodridge an account of four pounds nine Shillings and one peney for Services don for the Proprietors

- 5<sup>ly</sup> Voted to petition the Honnourable Judge of Probate for the County of Worcefter for a new Administrator to be appointed to the Estate of Aaron Willard Esq. Late of Lunenburg Deceac.
- 6<sup>ly.</sup> Voted Lieu<sup>t</sup> Philip Goodridge M<sup>r</sup> Benj<sup>a</sup> Redington Shall prepare the above faid petition and one of them perfer the Same to the above Said Judge of probate

7<sup>ly</sup> Voted the Expence of this meeting be paid by the Proprietors which is one Shilling and Eight pence

8<sup>1y</sup> Voted to adjorn this Meeting to the twenty-forth Day of September next one a Clock after noon at this place

Philip Goodridge Modirator Recorded the 23 Day of august 1783 Joseph Hartwell Proprietors Clerk

## Sept the 24th 1783

Being Met according to adjornment at the House of Lieu<sup>t</sup> Philip Goodridge in Lunenburg Inholder being Duly formed said Meeting being opned.

first Voted to alow Cap! Benja Goodridge an account of Eight pounds one Shilling and five pence for Services don for the proprietors

2<sup>dly</sup> Whereas by a former Vote of the Proprietors of the Township of Lunenburg the Committee of Sales to Sell off the Common and undevided Lands by Lotts and peaces as accomidated the Purcherser of Said Lands, being lotted out and Sold, Some Lotts falling Short others over runing measure, therefore Voted the Said Committee of Sails make up the Deficiency in Land or reduction of the Purches money of Said Lott or Lotts So falling Short so much per acre as any person or persons Gave per acre for Said Lott or Lotts and those Lotts that over run the Nomber of acres the Said purcherser bought it for the Sd purcherser paying the Same per acre for the over pluss as he gave for Said Lott then he or they to hold to the first Survey and bounds

 $3^{ly}$  Voted the Expence of this meeting be paid by the Proprietors which is two Shilling

forthly

[92] 4<sup>ly</sup> Voted to adjorn this Meeting to the twenty-ninth Day of october next at one a Clock after noon at this place

Philip Goodridge Modirater

Recorded this first Day of october 1783.

Joseph Hartwell Proprietors Clerk

October ye 29th 1783

Being met according to adjornment at the House of Lieut Philip Goodridge in Lunenburg Inholder being Duly formed S<sup>d</sup> meeting being opened —

first Voted the Expense of this meeting be paid by the Proprietors which is ten Shillings

2<sup>1y</sup> Voted to adjorn this meeting to the Eighth Day of December next at one a Clock after noon at this place

Philip Goodridge Modirator

Recorded the 30 Day of october

Joseph Hartwell Proprietors Clerk

December the 8th 1783 Being met according to adjornment at the House of Lieut Philip Goodridge in Lunenburg Inholder being Duly formed Said Meeting being opened

first Voted that the Committee Choose to Reekon with the Committee of Sales. Complete their Settlement with Said Committee of Sale before the 29<sup>th</sup> Day of this Insteant December that Every proprietor may have his proportion of moneys by the Sales made

 $2^{ly}$  Voted the Expence of this meeting be paid by the proprietors the Sum of 7/4.

3<sup>ly.</sup> Voted to Adjorn this Meeting to the 14<sup>th</sup> Day of January next at one aclock after noon at this place

Benja Goodridge Modirator for this Prefent Meeting

Recorded the 10th of December 1783.

P Joseph Hartwell Proprietors Clerk

[93] January ye 14th 1784 being met according to adjornment at the House of Lieut Philip Goodridge in Lunenburg Inholder being Duely formed Said meeting being opened

first Voted to petition the Grate and General Court that the Judge of Probate for the County of Worcester be allowed the Lebirty of appointing a further time to his Commissioners on the Estate of Co. Aaron Willard Late of Lunenburg Deceas to Receive Examan and allow all Such Just Demands on Said Deceas! Estate as has not ben Examand and allowed

2<sup>1y</sup> Voted Cap! Benja Goodridge apply to Cap! Josiah Stearns to Draw the above Said petition and prefent it to the Great and General Court and appear for Said proprietors to Carry on the Same to a thurrow hearing in Sa Court

3<sup>ly</sup> Voted the Expence of this meeting which is two Shillings be paid by the proprietors

41y. Voted to adjorn this meeting to the twenty-Six Day of this Inftant January at one aClock after noon at this place

Philip Goodridge Modirator Recorded the 17<sup>th</sup> Day of January 1784 Joseph Hartwell proprietors Clerk

January ye 26th 1784 being met according to adjornment at the House of Lieut Philip Goodridge in Lunenburg Inholder being Duly formed Said meeting being opened.

first Voted to allow Lieu<sup>t</sup> Philip Goodridge nine pounds and two Shillings and Six pence for Services Don for the proprietors and Expences of proprietors meetings also for this present meeting nine Shillings and Sixpence

2<sup>ly</sup> Voted to adjorn this meeting to the third Day of February next at one a Clock after noon at this place Philip Goodridge Modirator

Recorded 27th Day of January 1784

Joseph Hartwell propri

Joseph Hartwell proprietors Clerk

## February ye 3d 1784.

being met according to adjornment at the House of Lieu<sup>t</sup> Philip Goodridge in Lunenburg Inholder being Duly formed Said meeting opened.

first Voted and Chose Capt Benja Goodridge Modirator for this present meeting

2ly Voted the Expence of this meeting be paid by the Proprietors which is Seven Shillings

3<sup>ty</sup> Voted to adjorn this meeting to the Twenty third Day of February Inftant at one o clock after noon at this place

Benj<sup>a</sup> Goodridge Modirator for this prefent meeting

Recorded this forth Day of February 1784.

Joseph Hartwell Proprietors Clerk

[94] February ye 23d 1784 being Met according to adjornment at the House of Lieut Philip Goodridge in Lunenburg Inholder being Duly formed Said meeting opened.

first Voted to Chuse a Committee to See that those that make Claim to any right or rights in the Proprietors Common and undivided Lands in the Township of Lunenburg, have a good title thereto by Deed or Deeds or other ways to the Satisfaction of Said Committee, also the Number of the House Lott Said Right arose from that no person or persons Shall make Clame to the Same number already granted to any person or persons for their Shair in the above Said Common and undevided Lands

2<sup>1y</sup> Voted and Choose Mr Samuel Johnson, Capt Benja Goodridge, Mr Thaddeus Commings for the above Said Committee

3<sup>ly</sup> Voted the Expence of this Meeting be paid by the Proprietors which is Seven Shillings and ten penie.

4<sup>ly</sup> Voted to adjorn this Meeting to the Eleventh Day of march next at Eight a Clock in the morning at this place

Philip Goodridge Modirator Recorded ye 24<sup>th</sup> Day of February 1784 P Joseph Hartwell Proprietors Clerk

March ye 11th 1784 being met according to adjornment at the House of Lieut Philip Goodridge in Lunenburg Inholder being Duly formed St meeting opened

first Voted to allow Joseph Hartwell an account of one pound Six Shillings and two pence for Services Don for the Proprietors

21y Voted to allow James Boutle an account of one pound thirteen Shillings for Serveying for the proprietors

3<sup>ly</sup> Voted to allow Thaddeus Commings one pound one Shilling & four pence for Services Don for the Proprietors

4<sup>ly</sup> Voted to allow Sam!! Johnson an account of one pound fourteen Shillings & Six pence for Services Don for the proprietors

5<sup>1y</sup> Voted to allow to Capt Benja Goodridge an account of one pound five shillings & Six pence for Services

Don for the proprietors

6<sup>ly</sup> Voted to allow Lieu<sup>t</sup> Philip Goodridge an account of twenty one pounds Seventeen Shillings and Six pence for Services Don for the proprietors and money paid for the proprietors

7<sup>ly</sup> Voted to allow Benja Redington an account of Seven pounds Eighteen Shillings for Services Don for the

proprietors

8<sup>ly</sup> Voted to allow Benj<sup>a</sup> Redington Six Shillings on his account as Interest

9<sup>1y</sup> Voted to allow Lieut Philip Goodridge three pounds for Serving as Treafurer for the proprietors

 $10^{1y}$  Voted the Expence of this meeting be paid by the proprietors which is 13/6

11<sup>1y</sup> Voted to adjorn this meeting to the Eighteenth of this Inftant march one a Clock after noon at this place

Philip Goodridge Modirator

Recorded ye 12 of march 1784

Joseph Hartwell Clark

[95] March ye 18th 1784. Being met according to adjornment at the House of Lieut Philip Goodridge in Lunenburg Inholder, being Duly formed St meeting opened.

first Voted to Except of the Reckoning of the Committee Choosen to Reckon with the Committee of Sales of the Common and undivided Lands of the Township of Lunenburg viz. as follows. We the Subscribers being Cho-

fen a Committee by the proprietors of the Township of			
Lunenburg to Reckon with thier Committee of Sales Viz.			
Coll Aaron Willard Benja Redington Lieut Philip Good-			
ridge Capt Benja Goodridge, who ware Choosen for the			
purpose of Seling and Conveying all their Common and			
undivided Lands, by Examination we find the above Said			
Committee have Sold So much of the Said proprietors			
Lands as amounts to Six Hundred and Seventy pounds			
Ninteen Shillings and nine pence — £670 19 9 0			
We find Lieut Philip Goodridge Charges him-			
felf of having Recev <sup>d</sup> of the Proprietors			
money and Securities to the amount of			
four Hundred and Ninety pounds ninteen			
Shillings $0/3\frac{3}{4}$ . 499 19 3 3			
it appears to us that Co!! Aaron Willard Did			
Recv <sup>d</sup> of the Proprietors money and Se-			
enrities — — — — — 134 14 10 1			
that the abovefaid Goodridge Discharges him-			
felf by paying the Proprietors Debts, for			
which he produced proper Vouchers to			
the amount of one Hundred and Sixty			
Seven pounds two Shillings two pence			
two farthings — — — — 167 2 2 2			
and that there Remains Due to the Proprie-			
tors from Said Goodridge three Hundred			
and thirty two pounds Seventeen Shil-			
lings one peney one farthing of moneys			
& Securities 332 17 1 1			
it appears that Benja Redington Recevd three			
New Emition Dollers			
and it appears that Josiah Willard purcheft			
Land of the Proprietors for which he			
hath not given Security for, to the			
amount of — — — — £27 3 9			
and that the above-Said Goodridge hath now in his			
hands of the property of the Proprietors in old Emition			
Continantal Currency 2073½ Dollars			
Errors Excepted			

Joseph Hartwell Committee
Thad Commings

Dated January ye 17th 1784

- 2<sup>ly.</sup> Voted there be a Division made of three Hundred pounds for the first Division of the Proprietors monies a rising from the Sales of their Common and undivided Lands
- 3<sup>ly.</sup> Voted to Chuse two men for a Committee Equally to Divide the above three Hundred pounds amongst the Said Proprietors
- [96] 4<sup>ly.</sup> Voted and Choofe Thaddeus Commings and Benja Redington for the above Said Committee
- 5<sup>1y.</sup> Voted to Chuse two men to present the order of Court to the Judge of Probate, that he order his Comissioners on the Estate of Co. Aaron Willard Late of Lunenburg Deceas to Set according to Said order of Court also to wait on Said Comissioners and Exebit the Clames of the Proprietors before them.
- 6<sup>ly.</sup> Voted the Expence of this meeting be paid by the Proprietors which is Eleven Shillings
- $7^{\mathrm{ly}}$  Voted to adjorn this meeting to the first munday of June next at one Clock after noon at this place

Philip Goodridge Modirator

Recorded the 20th Day of march 1784.

T Joseph Hartwell Proprietors Clark

June ye  $7^{\rm th}$  1784 Being Met according to adjornment at the house of Lieut Philip Goodridge in Lunenburg Inholder being Duly formed  $S^{\rm d}$  meeting opened.

first Voted Lieu! Philip Goodridge Cap! Benja Goodridge Mr Benja Redington be a Committee to wait on the Comissoners and Exebit the Clames of the proprietors on the Estate of Co. Aaron Willard Late of Lunenburg Deceas!

- $2^{\mathrm{ly}}$  Voted the Expence of this meeting be payd by the proprietors which is  $2^{\mathrm{s}}/4$
- 3ly Voted to adjorn this meeting to the Second munday of August next at one a Clock after noon at this place

Philip Goodridge Modirator Recorded the Eighth Day of June 1784 Joseph Hartwell proprietors Clark August the 9<sup>th</sup> 1784 being met according to adjornmet at the House of Lieu Philip Goodridge in Lunenburg inholder being Duly formed S<sup>d</sup> meeting being opened.

not haveing a return from the Comiffioners (on the Eftate of Co<sup>II</sup> Aaron Willard Late of Lunenburg Deceaf<sup>II</sup>) of his writes in the Proprietors Common & undeveided Lands the Committee Choofen to make a Division of the moneys the abovefaid Land was Sold for Could not profeede thereon therefore Voted to adjourn this meeting to Second munday of Sep! next at one a Clock afternoon at this place.

Philip Goodridge Modirator Recorded by me Joseph Hartwell Clark

[97] September ye 13th 1784 Being Met according to Adjornment at the House of Lieut Philip Goodridge in Lunenburg Inholder Being Duly formed Said meeting being opened.

first Voted to allow Samuel Billing an account of Eighteen Shillings for Services don for the Proprietors

2<sup>ly</sup> Voted the Expence of this Meeting be paid by the Proprietors Said Expence Eight Shillings

3<sup>ly</sup> Voted to adjorn this Meeting to the ninth Day of November next at one a Clock after noon at this place.

Philip Goodridge Modirator Recorded by me Jofeph Hartwell Clark

November ye 9th 1784 Being Met according to Adjornment at the House of Lieu! Philip Goodridge in Lunenburg Inholder Being Duly formed Said meeting being opened.

by Reafon of the Administerators of the Estate of Co. Aaron Willard late of Lunenburg Deceas not being Ready to Settle with the Proprietors of the Township of Lunenburg at this Meeting therefore. Voted to adjorn this meeting to the first tuesday of January next at one a Clock after noon at this place

Philip Goodridge Modirator Recorded the 10<sup>th</sup> of November 1784.

P Joseph Hartwell Clark

January ye 4th 1785. being Meet according to adjormment at the House of Lieut Philip Goodridge in Lunenburg Inholder being Duly formed Sd meeting being opened.

first Voted the Expence of this meeting be paid by the Proprietor.

 $2^{ly}$ . Voted to adjorn this Meeting to the third Tuefday of March next at one a Clock after noon at this place

Philip Goodridge Modirator

Recorded  $25^{\rm th}$  of January 1785

7 Joseph Hartwell Clark

[98] March y<sup>e</sup> 15<sup>th</sup> 1785. Being met according to adjornment at the House of Lieu<sup>t</sup> Philip Goodridge in Lunenburg Inholder being Duly formed Said meeting opened.

first Voted to allow Joseph Hartwell an account of Six Shillings & Six pence for Recording one plan & proceidings of Six meetings

2<sup>1y.</sup> Voted to Chuse a man to Confer with the Administrators of the Estate of Co. Aaron Willard Late of Lunenburg Deceased and procure the Deeds which S. Willard had of a Number of Rights of Land in S. Lunenburg for which Said Willard did Receive his full pay in his life time of Said Proprietors. and procure a Discharge for Said proprietors for the Same: from S. Administrators.

3ly. Voted and Choose Mr. Thaddeus Commings for the above porpose

 $4^{ly}$ . Voted the Expence of this Meeting be paid by the proprietors  $2^{s}$ ./0

5<sup>1y.</sup> Voted this meeting be adjorned to the first wednesday of may next at one a Clock after noon at this place

Philip Goodridge Modirator

Recorded ye 16th Day of march 1785.

7 Joseph Hartwell Proprietors Clark

May ve 4th 1785

Being meet according to Adjornment at the House of Lieu<sup>t</sup> Philip Goodridge in Lunenburg Inholder being Duly formed Said meeting opened.

Some maters on the Eftate of Co<sup>1</sup> Aaron Willard Deceal<sup>1</sup> not being Settled with the Proprietors therefore

Voted to adjorn this meeting to the twenty Second Day of June next at three a Clock after noon at this place

Philip Goodridge Modarater

Recorded ye 12 Day of may 1785

7 Joseph Hartwell Clark

June ye 22d 1785 being met accordind to adjorment at the House of Liev! Philip Goodridge in Lunenburg Inholder being Duly formed Said meeting being opened

Voted to allowed Mr Thomas Harkness Six Shilling for Sitting on the new Commission on the Estate of Co. Aaron Willard Deceased

Voted to Send a letter to Doc Lec one of the Adminiftrators of the Eftate of Co!! Aaron Willard of Lunenburg Deceal? to Call on him to make a fpeedy Settlement with the proprietors of Lunenburg

Expence be paid by the Proprietors 10/11

Voted to adjorn this Meeting to the first munday of Sept next at one a Clock after noon at this place

Philip Goodridge Modirator

Recorded by me Joseph Hartwell Proprietors Clark

[99] September y<sup>e</sup> 5<sup>th</sup> 1785.

Being met according to Adjornment at the House of Lieu<sup>t</sup> Philip Goodridge in Lunenburg Inholder. Being Duly formed S<sup>d</sup> meeting opened

1. Voted to allow Phinehas Hartwell an acount of Eight Shillings for Services Don for the proprietors.

2<sup>ly.</sup> Voted that the proprietors Committee of Sales be directed to Defire the Judge to Call the Administrators on the Estate of Co<sup>II</sup> Aaron Willard Deccas<sup>A</sup> to a Speedy Settlement of their accounts they have against Said Estate. and S<sup>A</sup> Committee or any three of them be impowered to Settle all matters of Disspute Subsisting between S<sup>A</sup> proprietors and the administrators on the abovesaid Estate and make their Report at the adjornment of this meeting

31y. Voted the Expence of this meeting be paid by the proprietors which is 2/0

41y. Voted to adjorn this meeting to the first munday of December next at one o.Clock after noon at this place Philip Goodridge Modirator

Recorded by me Joseph Hartwell Proprietors Clark

December ve 5th 1785. Being met according to adjornment at the House of Lieut Philip Goodridge in Lunenburg Inholder being Duly formed Said meeting opened.

the Proprietors Committee of Sales made their Report according to a Vote of Said proprietors at a meeting on the 5th Day of September Laft as follows.

there was a Deed Given in behalf of Sd proprietors of a Scartain track of Land to Coll Aaron Willard Deceafd in which there was a misstake in the Boundaries there of and that the administrators of the Sd Estate have agreed with the Said Committee and by Confent of the Judge of probate have given a Deed of aquitance of all the Lands Comprehended by the first mentioned Deed.

Voted to Except of the profeedings of the above Said Committee of Sales

21y Voted the Expence of this meeting be paid by the proprietors which is 7/0

31y Voted to adjorn this meeting to the Second munday of march next at one o.Clock after noon at this place.

Philip Goodridge Modirator Recorded by me Joseph Hartwell proprietors Clark

[100] March ve 13th 1786. Being meet according to adjornment at the House of Lieut Philip Goodridge in Lunenburg Inholder being Duly formed Said meeting opened.

first Voted to Chuse a Committee to Reckon with the proprietors Receiver of monies arifing from the Sales of there Common Lands and make Report at the adjornment of this meeting

21y Voted to Cheuse three men for Said Committee

31y Voted and Choofe Mr. Samuel Johnson Capt Benja Goodridge Mr Thaddens Commings for the above Said Committee

 $4^{\rm ly}$  Voted the Expence of this meeting be paid by the proprietors which is  $8^{\rm s}/0$ 

5<sup>ly</sup> Voted to adjorn this meeting to the Second munday of april next at one o,Clock after noon at this place
Phillip Goodridge Modirator

Thillip Goodridge Modirator

Recorded by me Joseph Hartwell proprietors Clark

April y<sup>c</sup> 10<sup>th</sup> 1786 being met according adjornment at the House of Lieu! Philip Goodridge of Lunenburg Inholder being Duly formed S<sup>d</sup> meeting opened

first Voted to allow  $M^r$  Samuel Johnson an account of one pound & seven pence for Services Don for the proprietors

2<sup>ly</sup> Voted to allow Joseph Hartwell an account of Six Shilling and Eight pence for Recording meeting & Copping of plans

3<sup>ly</sup> where as Lieu Philip Goodridge Received of the proprietors monies arifing from the Sales of their Common & undevided Lands Did Lend to Coll Aaron Willard one of the Committee of Sales of S<sup>d</sup> proprietors Lands 8361 Continintal paper Dollers as the Eftate of S<sup>d</sup> Willard was Rendered Enfolvent therefore

Voted the  $S^d$  Goodridge be accountable to the  $S^d$  proprietors two thirds of the above 8361 paper Dollers at 75 for one in Silver Doller which is £22=6-0 Silver money

 $4^{ly}$  Voted the Expence of this meeting be paid by the proprietors is  $7^{\rm s}/0$ 

5<sup>ly</sup> Voted to adjorn this meeting to the Seventeenth day of this Inftent April one a,Clock after noon at this place

Philip Goodridge Modirator

Recorded by me Joseph Hartwell proprietors Clark

[101] April ye 17th 1786 Being met according to Adjornment at the House of Lieut Philip Goodridge in Lunenburg Inholder being Duly formed Said meeting opened

first Voted to Except the Reckoning of the Committee Chosen to Reckon with the Receveir of the Proprietors monies arifing from the Sales of their Common and undevided Lands Viz. We the Subferibers being appointed a committee to Reckon with the Proprietors Receiver of monies arifing from the Sales of their Common Land Viz. Lieu<sup>t</sup> Philip Goodridge have attended Said bufinefs and find Due from S<sup>d</sup> Receiver three Hundred and twenty four pounds four Shillings three farthings, and also twenty-Seven pounds three Shillings and nine pence which is Due to the Proprietors from Co!! Josiah Willard for Land he Bought of Said Proprietors, for which Sum he hath given no fecurity for

Lunenburg April ye 17th 1786

Errors Excepted Sa

Samuel Johnson
Benja Goodridge
Thadeus Commings

Committee

Philip Goodridge Receiver

2<sup>ly</sup> Voted to Divide 300 pounds and Divide two thousen Sixty Eight one half Doller paper Continantal Currency (now in the Recever hand) among the Proprietors, and hear the Report of the Committee Chosen to make a Division of moneis arising from the Sales of their Common and undivided Lands, at the Adjornment of this meeting.

3<sup>ly</sup> Voted the Expense of this meeting be paid by the proprietors which is Six Shillings and five pence

4<sup>ly</sup> Voted to Adjorn this meeting to the third munday of may next at one o,Clock after noon at this place

Philip Goodridge Modirator

Recorded by me Joseph Hartwell proprietors

Clark

[102] May the 15<sup>th</sup> 1786. Being met according to Adjornment at the House of Lieut Philip Goodridge in Lunenburg Inholder being Duly formed Said meeting opened

first Voted to accept the Report of the Committee Chosen to Divide three Hundred pounds Silver money. and two thousends and Sixty Eight and a half Dollers of Continantal paper Currency among the Porprietors, viz. we, the Subfcribers being appointed by a vote of the proprietors of the town of Lunenburg to Divide three Hundred pounds of Silver money and two thousands and Sixty Eight & 1/2 Continantal paper Dollars Equially amongft Seventy five proprietors (coll Aaron Willard having Recd the full pay for ten Rights in his Lifetime and the Ministeral and minister School and Collage Rights being Excluded from any Share in the money arifeing from the Sale of their Common Land) do find that Each of the above Said Seventy-five proprietors have a right to Receive four pounds Silver money and twenty Seven Continantal paper Dollers. Each person Claiming a Shair in the moneys above mentioned are to make out Sufficient titals therefor unto Mifers Sam! Johnson Benja Goodridge & Thaddens Commings who are a Committee appointed to give orders for the payment of the Same to be Drawn on Philip Goodridge Receiver of the proprietors money

Lunenburg may 15th 1786

Benja Redington Committee

2<sup>ly</sup> Voted the Expence of this meeting be paid by the proprietors which is Seven Shillings and four pence

3<sup>ly</sup> Voted to Adjorn this meeting to the third munday of July next one o,Clock after noon at this place

Philip Goodridge Modirator

Recorded by me 😭 Joseph Hartwell Clark

[103] July y<sup>c</sup> 17<sup>th</sup> 1786 being met according to Adjornment at the House of Lieu! Philip Goodridge in Lunenburg Inholder being formed S<sup>d</sup> meeting opened

first Voted to allow to Cap<sup>t</sup> Benj<sup>a</sup> Goodridge an account of one pound Six<sup>6</sup> Shillings and Eight pence for Services Don for the proprietors

21y. Voted to allow Thaddeus Commings an account of one pound one shilling for Services Don for the proprietors

3<sup>ty.</sup> Voted to allow Benj<sup>a</sup> Redington an account of one pound Eight Shillings and Eight pence for Services Don for the proprietors

 $4^{\mathrm{ly}}$  Voted the Expence of this meeting be paid by the proprietors which is 8/2

5<sup>ly</sup> Voted to Adjorn this meeting the first munday of October next at one o,Clock after noon at this place

Philip Goodridge Modirator Recorded by me † Joseph Hartwell Clark

october ye 2d 1786 being met according to adjornment at the House of Lieut Philip Goodridge in Lunenburg Inholder being Duly formed Said meeting opened.

first Voted to allow Eleazer Houghton Jun<sup>r</sup> an account of Six Shillings and nine pence for Services don for the Proprietors

2<sup>ly</sup> Voted to allow Joseph Hartwell Eighteen pence per meeting for his attending as proprietors Clark, and two Shillings for one quire of paper

That where as a Smole Number of the Proprietors of the Township of Lunenburg have attended the business in the Settlement of the proprietors Common and undivided Lands we think it Highly Reasonable that they be allowed for their attendance on Said meetings

3ly Voted to allow Each proprietor so attending Eighteen pence for every meeting he Shall make appear he attended

 $4^{ly}$  Voted the Expence of this meeting be paid by the proprietors which is Eight Shillings

5<sup>ly</sup> Voted to Adjorn this meeting to the first munday of January next one o'clock after noon at this place

Philip Goodridge Modirator

Recorded by me P Joseph Hartwell Proprietors Clark

January ye 1st 1787 met according to Adjornment at the House of Lieut Philip Goodridge in Lunenburg Inholder and Adjorned this meeting to the Eighth Day of this Instant January at one o,Clock after noon at this place

Philip Goodridge Modirator Recorded by me 't' Joseph Hartwell Clark.

- [104] January ve 8th 1787: Being met according to Adjornment at the House of Lieut Philip Goodridge in Lunenburg Inholder being Duly formed Said meeting opened.
- First Voted to allow Samuel Johnson three £3:14:0 pounds fourteen Shillings for Services Don for the proprietors and for attending Sundry proprietors meetings
- 21y. Voted to allow Lieut Philip Goodridge ten 10: 3: 4 pounds three Shillings and four pence for Expences of meetings to this Day and Services Don for the Proprietors to this time
- 31y Voted to allow Eleazer Houghton Jur two 2:6:6 pounds Six Shillings and Six pence for attending Sundry proprietors meetings
- 41y Voted to allow Capt Benia Goodridge four 4:3:6 pounds three Shillings and Six pence for Services Don for the proprietors and for attending Sundry proprietors meetings
- 5ly Voted to allow Thaddeus Commings two 2:17:0 pounds Seventeen Shillings for Services Don for the proprietors and for attending fundry proprietors meetings
- 6ly Voted to allow Benja Redington three pounds 3: 10: 6 ten Shillings and Six pence for attending fundry proprietors meeting
- 71y Voted to adjorn this meeting to ye first munday of may next at one o'Clock after noon at this place Philip Goodridge Modirator

Recorded this 9th Day of January 1787

Joseph Hartwell proprietors Clark

May ve 7th 1787 Being met according to Adjornment at the house of Lieut Philip Goodridge in Lunenburg Inholder being Duly formed Voted to adjorn this meeting to the twenty-Eighth day of this Inftant may at two o'clock after noon at this place

Philip Goodridge Modirator Recorded this 8th day of may 1787 Joseph Hartwell proprietors Clark

may the 28<sup>th</sup> 1787 Being met according to adjornment at the House of Lieu<sup>t</sup> Philip Goodridge in Lunenburg being Duly formed Said meeting opened.

first Voted Sel a Track of Land lying in Fitchburg adjoyning to Thomas Cowdrin Jun! Land about forty acres also a nother Track or lott of land in S<sup>d</sup> Fitchburg Containing about twenty acres lying South of Edward Scott's House which Said Scott bid off and has not fulfilled the Condisions of the Sale thereof

 $2^{\mathrm{ly}}$  Voted to adjorn this meeting to the first mon-day of october next at one o'clock after noon at this place

Philip Goodridge Modirator

Recorded by me Joseph Hartwell proprietors Clerk

[105] october  $y^e$  1<sup>ft</sup> 1787 Being met according to Adjornment at the House of Leiu<sup>t</sup> Philip Goodridge in Lunenburg.

Being Duly formed Said meeting opened

first Voted to allow Joseph Hartwell twelve Shillings and Eight pence for Recording Eight meetings and attending four meetings

2<sup>1y</sup> Voted to Adjorn this meeting to the first Day of January next at one o,Clock after noon at this place

Philip Goodridge Modirator

Recorded by me Joseph Hartwell Proprietors Clark.

January ye 1st 1788. Being met according to Adjornment at the House of Leiut Philip Goodridge in Lunenburg, being Duly formed Said meeting opened

first Voted Mr Samuel Johnson be Directed to Receive of Dr Joseph Lee of Concord (Administerator on the Estate of Coll Aaron Willard Late of Lunenburg Deceased) Eighteen pounds Sixteen Shillings (agreable to the Decree of the Judge of probate for the County of Worcester) which is Due to the proprietors of Lunenburg from the Said Coll Aaron Willard Estate; and that Said Johnson be Impowered to give a Discharge for the Same Sum. and be accountable to the proprietors for the Same

2<sup>ly</sup> Voted the Committee of Sales be Directed to poft and Sell at Publick Vandue the two peaces of Land in Fitchburg (as before ordered to Sell) on the Second tuefday of April next. if not Sold before at privet Sale.

31y Voted the Expences of this meeting be paid by

the proprietors which is nine Shillings

4ly Voted to adjorn this meeting to the Second tuefday of April next at the House of Thomas Cowdin Esqrinholder in Fitchburg at one o'Clock after noon

Philip Goodridge Modirator

Recorded this Second day of January 1788

Joseph Hartwell proprietors Clark

April ye 8th 1788 being met according to Adjornment at the House of Thomas Cowdons in Fitchburg Esq. Inholder being Duly formed sq meeting opened.

first Voted to Choose a modirator for this present

meeting

2.1y. Voted and Choofe M. Samuel Johnson Modirator for this prifent meeting

Voted the Expence of this meeting be paid by the

Proprietors

Voted to Adjorn this Meeting to the first Munday in June next at Mr. Samuel Johnsons in Lunenburg Inholder at one o'clock after noon and the Sale of the twenty acres of Land lying by Edward Scoots to the Adjornment of this meeting

Samuel Johnson Modirator Recorded by me 🄁 Joseph Hartwell Proprietors Clark

[107] June ye 2d 1788, being met according to Adjornment at the house of Mr Samuel Johnson in Lunenburg Inholder being Duly formed Sd meeting opened

first Voted that Edward Scoot Donot Settle with the Proprietors for the twenty acres of Land he bought of them at Vandue that the Commettee of Sales is hereby Directed to Sell the Same within one week Either at publick Vandue or at private Sale as they Shall think beft

2<sup>ly</sup> Voted the Expense of this meeting be paid by the proprietors being nine Shillings

31y Voted to Adjorn this meeting to the Second mun-

day in September next at the house of Lieut Philip Goodridge in Lunenburg at one o'clock after noon

Philip Goodridge Modirator

Recorded this third Day of June 1788

P Joseph Hartwell proprietor Clark

September ye 8th 1788 being met according to Adjornment at the House of Lieut Philip Goodridge in Lunenburg being Duly formed Said meeting opened

first Voted the proprietors Treasurer Discharge all the

taxes affefed on the proprietors Lands un fold

2<sup>ly</sup> Voted to Adjorn this meeting to the first munday of February next at one o'clock afternoon at this place Philip Goodridge Modirator

Recorded by me P Joseph Hartwell Clark

February ye 2d 1789 being met according to Adjornment at the House of Lieut Philip Gooridge in Lunenburg being Duly formed said meeting opened

first Voted that Lieu<sup>t</sup> Philip Goodridge call on Edward Scott to Settle his note he gave to the proprietors and also his promise if faid Scott Resuses to Settle the Same to put it in Suit Inediately in behalf of the proprietors

2<sup>ly</sup> Voted to allow Jonas Kindall an account of Eight Shillings for Services Don for the proprietors

3ly Voted the Committee appointed to give out orders (upon Lieut Philip Goodridge Receiver of the proprietors monies) to those that Clame Rite in the undivided Lands of Said proprietors of Lunenburg Township Said Committee be Diricted to publish in one of the Boston papers that all those that have rites or Clames to the Said undivided Lands bring in there Clames to Said Committee to Receive orders for payment

4<sup>ly</sup> Voted the Expence of this meeting be paid by the proprietors being Eight Shillings

5<sup>1y</sup> Voted to adjorn this meeting to monday y<sup>e</sup> 23 Day of march next at one o'Clock after noon at this place Philip Goodridge Modirator

Recorded ye 3d day of march 1789

Joseph Hartwell Clark

[108] March y<sup>e</sup> 23<sup>d</sup> 1789 Being met according to Adjornment at the House of Lieu<sup>t</sup> Philip Goodridge in Lunenburg being Duly formed S<sup>d</sup> meeting opened

first Voted that Mr Benja Redington one of the Proprietors Committee be directed to Inquire of and advise with Lawyer Gill Respecting Scootts affairs with the Proprietors and Likewise with Scoott if he thinks it nessiary, and Repoort to the Committee on what tearms Settlement may be had and Receive their farther Direction

2.1v Voted the Expense of this meeting be paid by the

Proprieter being four Shillings

3<sup>ty</sup> Votd to adjorn this meeting to the Second munday in June next at one o'clock after noon at this place

Philip Goodridge Modirator

Recorded by me Joseph Hartwell Clark

June ye 8th 1789 being met according to Adjornment at the house of Lieut Philip Goodridge in Lunenburg being Duly formed St meeting opened.

first Voted to allow Edward Scoot Six-teen Shillings & Sixpence for his attending Eleven meetings as a proprietor alfo Six Shillings for Services Don for the proprietors in Showing the Common & undevided Lands also nine Shillings for three Days in affifting in Serveying common Lands total £1: 11: 6:

 $2^{ly}$  Voted the Expense of this meeting be paid by the proprietors being 5/0

3ly Voted to Adjorn this meeting to the Second munday of Sep! next at one o'clock after noon at this place

Philip Goodridge Modirator

Recorded by me P Joseph Hartwell proprietors Clark

Sep! ye 14th 1789. Being met according to Adjornment at the House of Lieut Philip Goodridge in Lunenburg being Duly formed Said meeting opened a number of the propietors not present at Sd meeting thougt fit to adjorn to Sum futer Day

Voted the Expense of this meeting be paid by the proprietors being 3/0

Voted to Adjorn this meeting to the first munday of November next at this place at one o,Clock after noon Philip Goodridge Modirater

Recorded by me 🔁 Joseph Hartwell proprietors Clark

November ye 2d 1789 being met according to Adjornment at the House of Lieut philip Goodridge in Lunenburg being Duly formed Said meeting opened, first Voted the Expence of this meeting be paid by the proprietors being Seven Shillings and Six pence

Voted to adjorn this meeting to the Second munday of January next at nine a o'clock in the morning at this place

Philip Goodridge Modirator Recorded by me P Joseph Hartwell Proprietors Clark

[109] January ye 11th 1790, being met a Adjornment at the House of Lieut Philip Good	ridge	
Lunenburg being Duly formed Said meeting opened	1.	
first Voted to allow Joseph Hartwell an account of — — — — — — — — — — — — — — — — — —	1 5	10
2 <sup>ly</sup> Voted to allow Eleazer Houghton an account of ———————————————————————————————————	0 9	0
3 <sup>ty</sup> Voted to Adjorn this meeting to morrow	at	one
aClock afternoon at this place *(being met accordance)  Janury 12 <sup>th*</sup> adjornment at the House of Lieu  Goodridge in Lunenburg Said meeting opened.)	rding	; to
first Voted to allow Benja Redington an account of — — — — — — — — for Services don for the proprietors & attending Sundry meetings	2 10	8
of — — — Goodridge an account of Services don for the proprietors and at-	2 6	1
tending Sundry meetings  3 <sup>1y.</sup> Voted to allow Thaddeas Commings an account of — — — — — — — — for Services don for the proprietors and attending Sundry meetings	1 9	6

4<sup>ly.</sup> Voted to allow Samuel Johnson an account of — — — — — — — 3 13 10 for Services don for the proprietors and attending Sundry meetings
5<sup>ly.</sup> Voted the Expence of this meeting be paid by y<sup>e</sup> proprietors it being — — — — 1 3 0

6<sup>ly</sup> Voted to Adjorn this meeting to the Second munday of February next at one a'Clock after noon at this

place

Philip Goodridge Modirator Recorded the 13 Day of January 1790 by me Joseph Hartwell proprietors Clark

February ye 8th 1790 being met according to adjornment at the House of Lieut Philip Goodridge in Lunenburg Being Duly formed Said meeting opened

first Voted to allow Lieu<sup>t</sup> Philip Goodridge an account of 5 11 0

 $2^{ly}$  Voted to Chuse a Committee to Reckon with the proprietors treasurer

3<sup>ly</sup> Voted and Choose Thaddeus Commings & Cap<sup>t</sup> Benj<sup>a</sup> Goodridge for Said Committee

 $4^{ly}$  Voted the Expense of this meeting be paid by the proprietors being -- 0 6 0

Voted to Adjorn this meeting to the first munday of June next one o'Clock after noon at this place

Philip Goodridge Modirator Recorded the ninth Day of June 1790 by me Joseph Hartwell proprietors Clark

[110] June the 7th 1790, being met according to adjornment at the House of Lieut Philip Goodridge in Lunenburg being Duly formed Sd meeting opened

Voted to adjorn this meeting to the Last munday of this Instant June at two o'clock after noon at this place Philip Goodridge Modirator

Recorded by me & Joseph Hartwell proprietors Clark

June the 28th 1790. Being met according to Adjornment at the House of Lieut Philip Goodridge in Lunenburg being Duly formed Said meeting opened

first Voted to alow Philip Goodridge an account of four pounds Seventeen Shillings £4 17-0 for Expences of meetings and Serveing Treasurer for the proprietors (and other Services don for the S<sup>d</sup> proprietors) to this time

the Report of the Committee Chosen (February the 8th 1790.) to Reckon with the proprietors Treasurer is as follows. viz. we the Subscribers being Chosen a Committee to Reckon with Philip Goodridge Treasurer or Recever of the Proprietors moneis of the Town of Lunenburg arising from from the Sale of the Common Lands have attended the business and find that there is Due from Said Goodridge to the above Said Proprietors one hundred and Seventy pounds fifteen Shillings and one peney one farthing \$\frac{\psi}{170} \frac{\psi}{15} \frac{\psi}{1} \frac{\psi}{15} \frac{\psi}{1} \frac{\psi}{15} \frac{\psi}{15

June the 28th 1790

Thads Commings Committee Benja Goodridge

Philip Goodridge Receiver

Voted to Adjorn this meeting to the first munday of September next at one o'Clock after noon at this place Philip Goodridge Modirator

Recorded this 29<sup>th</sup> day of June 1790 by me Joseph Hartwell Clark

September the 6<sup>th</sup> 1790 Being met according to adjornment at the House of Lieu<sup>t</sup> Philip Goodridge in Lunenburg being Duly formed S<sup>d</sup> meeting opened

an order called a general order Supofeing to Contain Several particular orders (being in the Treasurers hand) not to be found Could not profeed to business therefore thought best to adjorn for a short time

first Voted the Expense of this meeting be paid by the proprietors being 3/0

2ly Voted to Adjorn this meeting to munday the twentieth day of this Inftent Sep! at one o'Clock after noon at this place

Philip Goodridge Modirator Recorded this Seventh day of Sept 1790 † me Joseph Hartwell Clark [112] September the 20th 1790 Being met according to Adjornment at the House of Lieut Philip Goodridge in Lunenburg being Duly formed Sd meeting opened

first Voted to Chuse a Treasurer in the Roome of Lieu<sup>t</sup> Philip Goodridge.

21v. Voted and Choose Eleazer Houghton Treasurer

3<sup>ly.</sup> Voted to adjorn this meeting to, to morrow at four a Clock after noon at this at this place

Philip Goodridge Modirator

Sept ye 21th 1790 being met according to adjornment Sd meeting opened

first Voted to Except of a Settlement made this Day with Philip Goodridge Receiver of the proprietors moneis, by the Commette Choosen for that purpose viz. the Said Goodridge Dischargeses himself from the Ballance Due to the Proprietors, according to a Reckoning on the  $28^{\text{th}}$  of June 1790 of — — — —  $2170^{-\text{S. d. f.}}$   $\frac{\text{d. f.}}{15}$   $\frac{\text{d. f.}}{1}$ 

by Dilivering up to Said Proprietors Sundry

Notes of hand and obligations which he had in his hands belonging to S<sup>d</sup> proprie-

tors to the amount of — — —  $\pounds 161 \stackrel{s}{s} 7 3$ d by giving his note of hand for — — 9 7 6 2

a Receiver of their monies

3ly. Voted the Expence of the above meetings be paid by the proprietors being — 0 6 0

4<sup>ly</sup> Vted to Adjorn this meeting to to the first munday of December next at one o'clock after noon at this place

Philip Goodridge Modirator

Recorded this 22d Day of Sept 1790

7 Joseph Hartwell Clark

[113] December the 6<sup>th</sup> 1790 Being met according to Adjornment at the House of Lieu<sup>t</sup> Philip Goodridge in Lunenburg being Duly formed Said meeting opened.

first Voted to allow Benja Goodridge an account of — — — — £1 8 2 for Services don for the Proprietors

21y. Voted to allow Thaddeus Commings an account of — — — — — — 1 2 0 for Services don for the Proprietors

3ly. Voted to Chuse a man to lay the Case of this Propriety before Some Sutable person that may direct him how to petision the great & General Court that they pass an act or Resolve for the finial Settlement of the Proprietorship of the Town of Lunenburg.

4<sup>ly.</sup> Voted and Choose M. Benja Redington for the above Service

 $5^{\text{ly.}}$  Voted the Expence of this meeting be paid by the proprietors being 4/0

6<sup>ly</sup> Voted to Adjorn this meeting to the Second munday of march next at the House of Cap! Benja Goodridge in Lunenburg at one o'Clock after noon

Philip Goodridge Modirator Recorded this 22<sup>d</sup> Day of December. 1790. P Joseph Hartwell proprietors Clark

March the 14<sup>th</sup> 1791. Being met according to Adjornment at the House of Capt Benja Goodridge in Lunenburg being Duly formed S<sup>a</sup> meeting opened.

first Voted to Chuse a Modirator for this present meeting

 $2^{\rm ly}$  Voted and Choofe  $M^{\rm r}$  Samuel Johnson modirator for  $S^{\rm d}$  meeting

 $3^{ly}$  Voted to allow Joseph Hartwell an account of — — — — —  $\pounds 1$  1 10  $4^{ly}$  Voted to allow Edward Scoot an account of — — — — — 0 12 00

5<sup>ly</sup> Voted the Expence of this meeting be paid by the proprietors being ten Shillings

6ly Voted to Adjorn this meeting to munday ye 13th day of June next at one o'clock after noon at this place
Samuel Johnson Modirator

Recorded this 13<sup>th</sup> day of march 1791 †\* Joseph Hartwell proprietors Clark [114] June ye 13th 1791 Being met according to adjornment at the House of Capt Benjamin Goodridge in Lunenburg being Duly formed Said meeting opined.

First Voted and Choose Mr. Samuel Johnson Modira-

tor for this prefent meeting

2ly. Voted to allow Benja Redington an account of — — — — — — £1 11 7 for Services don for the proprietors and attanding Sundry meetings

4<sup>1y.</sup> Voted the Expence of this meeting be payed by the proprietors being four Shillings

5<sup>ly.</sup> Voted to adjorn this meeting to munday the Seventh Day of November next at one o'Clock after noon at this place

Samuel Johnson Modirator

Recorded this 14th of June 1791

7 Joseph Hartwell Clark

November ye 7th 1791 Being met according to Adjornment at the House of Capt Benjamin Goodridge in Lunenburg being Duly formed Said meeting opened.

first Voted and Chose Capt Benja Goodridge Modira-

tor for this prefent meeting

2<sup>1y.</sup> Voted to Adjorn this Meeting to munday the Second day of January next at one o'Clock afternoon at this place

Benjamin Goodridge Modirator Recorded † me Joseph Hartwell proprietors Clark

January  $y^e$   $2^{d}$  1792. Being met according to Adjornment at the House of Capt Benja Goodridge in Lunenburg being Duly formed Said meeting opened.

first Voted and Chose Capt Benjamin Goodridge Mad-

irator for this prefent meeting

 $2^{\mathrm{ly}}\,$  Voted to allow Joseph Hartwell an account of £0 7 0

3ly Voted Eleazer Houghton proprietors Treasurer by a Vote of Said proprietors is Directed to Call on the Administrators on the Estate of Aaron Willard late of Lunenburg Deceased for emmediate payment of the Devidand Due to S<sup>d</sup> proprietors of Lunenburg as will appear by the Decree of the Judge of probate for the County of Worcester.

 $4^{ly}$  Voted the Expence of this be paid by the proprietors being 0-10-4

 $5^{\mathrm{ly}}$  Voted to adjorn this meeting to the first munday of June next at one o'Clock after noon at this place

Benja Goodridge Modirator Recorded 7' me Joseph Hartwell Proprietors Clark

[115] June y<sup>c</sup> 4<sup>th</sup> 1792, being met according to adjornment at the House of Capt Benjamin Goodridge in Lunenburg being Duly formed Said meeting opened

first Voted and Chose Mr Samuel Johnson Modirator for this present meeting

2<sup>ly</sup> Voted to adjorn this meeting to munday the third Day of September next at one o'Clock after noon at this place

Samuel Johnson Modirator Recorded this 4<sup>th</sup> Day of June 1792.

7)r Joseph Hartwell proprietors Clark

September ye 3d 1792 being met according to adjornment at the House of Capt Benjamin Goodridge in Lunenburg Said meeting opened

first Voted and Chose Capt Benjamin Goodridge Modirator — — — — — — — —

2ly Voted to adjorn this meeting to munday the fifth day of November next at one o'clock after noon at this place

Benjamin Goodridge Modirator

Recorded this 3th day of Sept 1792 . 7 Joseph Hartwell Clark

November ye 5th 1792 being met according to adjornment at the House of Capt Benjamin Goodridge in Lunenburg Inholder Said meeting opened.

first Voted the Expence of this meeting and the two

former meetings June ye 4th Sept ye 3d 1792 be paid by the proprietors being ten Shilling & Eight pence

2<sup>ly</sup> Voted to adjorn this meeting to thurf day the fifteenth Day of this Inftant at one o'Clock after noon at this place

the proprietor Committee are Directed by Sd proprietors to Rectify a mifftake in Laying-out Common Land on Land before Laid out, and make Return at the adjornment of this meeting

Recorded this Six Day of November 1792

Benjamin Goodridge Modirator

7 Joseph Hartwell

proprietors Clark

November ye 15th 1792 being met according to Adjornment at the House of Capt Benjamin Goodridge Inholder in Lunenburg Said meeting opened

first Voted Mr Benja Redington Receive the proprietors book of Records into his hand and Return it Safe at the adjornment of this meeting

2<sup>ly</sup> Voted to adjorn this meeting to munday the twenty-Sixth Day this Inftant November at one o'Clock after noon at this place

Benja Goodridge Modirater Recorded this twenty-fixth Day of November 1792 7 Joseph Hartwell Clark

[116] November y<sup>c</sup> 26th 1792 being met according to Adjornment at the House of Capt Benjamin Goodridge in Lunenburg Inholder Said meeting opened.

first the Committee of the proprietors haveing deeded to Phinehas Dunsmore a Track of Land clamed by Mr Jacob Welch as his propity

therefore Voted to Chuese a Committee of three men in behalf of Said proprietors to Submit all the matters of damages which accrue to Said Welch by reason of Said Dunsmores Trespassing upon his Land as alledged in the writ brought by Said Welch aganst said Dunsmore

Voted and Choose Capt Benjamin Goodridge Benjamin Redington and Thaddeus Commings for the above Said Committee the Said Committee or any two of them to act on behalf of the Said proprietors on the above Said Damages or any other Damages that may appear by mifstakes in Laing out Common Lands

Voted to allow Joseph Hartwell an account of 13/8 Voted the Expense of this meeting be paid by the proprietors being

Voted to Adjorn this meeting to the Laft munday of march next one o'Clock after noon at this place

Benja Goodridge Modirator Recorded this 27<sup>th</sup> Day of November 1792 P Joseph Hartwell Clark

March ye 25th 1793. Being met according to Adjornment at the House of Capt Benja Goodridge Inholder in Lunenburg. Said meeting opened.

after Settleing the Division money Due to the heirs of Phinehas Parker of Groton Deceased arising from the Sale of the Common Lands of the proprietors of Lunenburg

Voted to Adjorn this meeting to thurf Day ye 28th day of this Inftant march at one o'Clock after noon at this place

Benjamin Goodridge Modirator

Recorded this 27<sup>th</sup> day of march 1793 7 Joseph Hartwell Clarek

[117] March ye 28th 1793 Being met according to Adjornment at the House of Capt Benjamin Goodridge in Lunenburg Inholder Said meeting opened.

Voted that the proprietors Treasurer Viz. Eleazer Houghton be hereby Directed to pay to the Committee that was Chosen by the Sd proprietors Viz. Benja Redington Benja Goodridge and Thaddeus Commings to Desend or Settle the action brought by Jacob Welch against Phinehas Dunsmore Such Sums of money as they Shall Expend in Desending or Settleing the above Said Cause and there Recept Shall be allowed to the Sd Treasurer by ye Sd proprietors

21y Voted to allow Samuel Johnston an ac-

count of — — — — £1	5-6
for attending meetings	
31y Voted to allow Benja Goodridge an ac-	7.0
count of — — — — 6	7.8
for Services don for the proprietors & Ex-	
pences & attending meetings	
41y Voted to allow Thaddeus Commings an	
aecount of — — — — 1	6-6
for attend meetings & Services don for the	
proprietors	
51y Voted to allow Eleazer Houghton an ac-	
eount of — — — — 1	4
for attending meetings & Services don for	
the proprietors	
61y. Voted to allow Benja Redington an ac-	
	18 6
for attending meetings & Services don for	
the proprietors	
1 1	

7<sup>ly</sup> Voted Chufe a Committee of two to Reckon with the propretors Treafurer

8<sup>1y</sup> Voted and Chofe Thaddeus Commings & Joseph Hartwell for Sd Committee

91y Voted the Expences of this meeting and munday meeting be paid by the proprietors being -

1<sup>1y</sup> Voted to adjorn this meeting to nonday the third day of June next one o'Clock after noon at this place

Benja Goodridge Modirater

Recorded this 29th day of march 1793

P Joseph Hartwell Clark

[118] June y<sup>e</sup> 3<sup>d</sup> 1793 being met according to Adjornment at the House of Cap! Benjamin Goodridge in Lunenburg Inholder S<sup>d</sup> meetting opened

first Voted to Except the Reckoning of the Committee Chosen to Reckon with Eleazer Houghton Treasurer for the proprietors of the Town of Lunenburg as followeth; we the Subscribers Being Chosen a Committee to Reckon with the above Said Treasurer have attended Sd Reckoning and find in Said Houghtons hands of the proprietors Securityes and moneys arising from the Sales of thier Common Lands to the amount of - £260  $\frac{s_1}{4}$   $\frac{s_2}{3}$   $\frac{Q}{3}$ 

91y.

3ly.

41y.

two Hundred and Sixty pounds four- teen Shillings and three pence three far-	
things also one thousand Continantal pa-	Dllers
per Dollers, the above Said Houghton Dif-	1000
charges himself by paying the proprie-	
tors Debts to the amount of	66 13 1
Sixty-Six pounds thirteen Shillings one	
peney, for which he produced proper	
vouchers, and also paid out	Dolers 5631 <sub>2</sub>
five hundred and Sixty three & ½ Conti-	
nantal paper Dollers, and there Re-	
mains Due to the Sd proprietors from	
Said Houghton one Hundred ninty-four	
pounds one Shilling two pence three far- things. — — — — — —	194 1 2 3
and four hundred, thirty-Six, & ½ Con-	134 1 2 3
tinantal paper Dollers	
Lunenburg April ye 2d 1793	
	C
Thads Cummings) Joseph Hartwell J	Committee
Eleazer Houghton	ı} Treasurer
Voted to allow Eleazer Houghton for	
Serving Treasurer from Sept 1790 to	
June the Second 1793. one pound	1 00 00
Voted to allow Benja Redington an	
account of — — — — —	1 10 9
Voted the Expence of this meeting be	
paid by the proprietors being Seven	0 7 0
Shillings — — — — — — — — — — — — — — — — — — —	0 7 0
22 VOTED TO ADJOIN THIS INFETING TO	nunday the

5<sup>1y</sup> Voted to Adjorn this meeting to munday the ninth day of September next one o'clock after noon at this place

Benjamin Goodridge Modirator

Recorded this 4th Day of June 1793

7. Joseph Hartwell Clark

September the 9<sup>th</sup> 1793 being met according to Adjornment at the House of Capt Benja Goodridge in Lunenburg Inholder S<sup>d</sup> meeting opened.

Voted to Adjorn this meeting to munday the forth Day of November next at one o'Clock after noon at this place Benja Goodridge Modirator

Recorded this 10th Day of Sept 1793

7 Joseph Hartwell Clark

[119] November y: 4<sup>th</sup> 1793 being met according to Adjornment at the House of Cap! Benjamin Goodridge in Lunenburg Said meeting opened

first Voted to Except sour plans in seavour of Majr. James Richardson in order to be recorded

 $2^{ly}$ . Voted the Expence of this meeting be paid by the proprietors 14/0

3<sup>ly.</sup> Voted to Adjorn this meeting to monday the ninth day of December next one o'Clock after noon at the House of Leu! Philip Goodridge in Lunenburg.

Benjamin Goodridge Modirator

Recorded this fift day of November 1793

Joseph Hartwell Clark

December ye 9th 1793 being met according to Adjornment at the House of Leut Phillip Goodridge in Lunenburg Said meeting opned

first Voted to Chuse a Committee to meet with Mr. Thurstain to See the Lines run between Said Thurstains Land and the proprietors Lands

 $2^{\rm ly}$  Voted and Chofe Mr Benja Redington Capt Benja Goodridge for Said Committee

 $3^{ly}$  Voted to allow David Kilburn an account of one pound Seven Shillings - - - - - - - £1-7-0

 $4^{ly}$ . Voted to allow Joseph Hartwell an account of ninteen Shillings & Six pence - - - - - 0:19.6

 $5^{\text{ly}}$  Voted the Expence of this meeting be paid by the proprietors being 2/0 — — — — — — — 0:2:0

6<sup>ly</sup> Voted to Adjorn this meeting to monday the thirteenth day of January next at one o'Clock after noon at the House of Mr Samuel Johnson in Lunenburg

Benjamin Goodridge Modirator

Recorded this tenth day of December 1793

Joseph Hartwell Clark

January ye 13th 1794. being met according to adjornment at the House of Mr Samuel Johnson in Lunenburg Sameeting opened.

first Voted to Receive the ministerael 2<sup>d</sup> Division Lott of Doc Abraham Haskel as bid off at the Vandue and Settle with the Town for the Same

whereas Maj<sup>r</sup> James Richardson bought of the proprietors of Lunenburg all the Common land at vandue that had not ben Surveyed and whereas the Committee appointed by the proprietors to Survey the abovefaid Common Lands for Said Richardson and as the Committee afores<sup>a</sup> returned a plan of two peees of Land Containing about 32 acres to the proprietors as common Land which S<sup>a</sup> Richardson Sold to phinehas Densmore and Jonathan Adams Ju<sup>r</sup> but it now appears that the abovesaid Lands was not Common Land and the purchersers Call Damage, therefore.

Voted that if the above Said Richardson will pay to the proprietors the full of what he owes them and likewife the one half of the money that the above Said Danfmore and Adams gave for the abovefaid Land and Likewife give the proprietors a relefe or a Deed of acquittence from any further Demands for any Common Lands bought of the proprietors as aforefaid in Confidration of the Standardfon Receiveing two pounds of Standardfon Receiveing two pounds of Standardfon Receiveing two pounds of Standardfon Settle the Damage that the above Standardfon Could have had againft Said Richardfon

Voted the Expence of this meeting be paid by the proprietors being 9/4

Voted to Adjorn this meeting to wedenfday the 28<sup>th</sup> Day of may next at the House of Capt Benja Goodridge in Lunenburg one o'Clock after noon

Benjamin Goodridge Modirator Recorded by me Joseph Hartwell Clark

[120] May y<sup>c</sup> 28<sup>th</sup> 1794 being met according to Adjornment at the House of Cap! Benj<sup>a</sup> Goodridge in Lunenburg Said meeting opened

first Voted to Chuse a Committee man in the Rome of Mr. Samuel Johnson Deceased

2ly Voted and Chofe Mr. Benja Johnson in the Rome of the Said Samuel Johnson

3<sup>ly</sup> Voted that the proprietors purchase of Benja Goodridge the ministeral Second Division Lott Lying in the Northeast part of Lunenburg Township which Said Goodridge bought of Said Town of Lunenburg at Vandue and when Said Goodridge Shall Give a Deed of acquittence of the abovesaid Lott of Land to the proprietors aforesaid of the Same tennor and form of the Deed he had of the Town of Lunenburg afore said that then the proprietors Committee Namely. Benja Goodridge Benja Redington and Benja Johnson, be directed to take up the Security that the abovesaid, Benja Goodridge gave the Town for Said Land by giveing their Security in behalf of the proprietors aforesaid.

4<sup>ly</sup> Voted that the Committee of Sales be Directed to make Sale of all the Common Lands and all Lands they Shall find belonging to the proprietors of Lunenburg as Sone as they can with convenencey and in that way they Shall Think beft, and that they transact all matters Respecting Said Lands as they Shall think beft for S<sup>d</sup> proprietors

5<sup>1y</sup> Voted the Expence of this meeting be paid by the proprietors being 9/3

6ly Voted to Adjorn this meeting to munday the 5th day of January next one o'Clock after noon at this place
Benjamin Goodridge Modirator

Recorded this 29th day of may 1794.

P Joseph Hartwell Clark

January the  $5^{\text{th}}$  1795. being met according to adjornment at the House of Capt Benja Goodridge in Lunenburg Said meeting opened

first Voted to allow an acount to David Kilborn

of - - - - - - - - £1- 7 0

2.19. Voted to Except a plan of Seventeen acres & 115 rod lying in Fitchburg bounding on Efq! Putnoms & Lows Lands

[121] May y<sup>c</sup> 27<sup>th</sup> 1795 being met according to Adjornment at the House of Capt Benjamin Goodridge in Lunenburg Said meeting opened.

first Voted to allow James Richardson an account of — — — — — — — - — - 1 70 meetings attended

 $2^{\mathrm{ly}}$  Voted to Chule a committee to Reckon with the proprietors Treasuer

 $3^{ly}$  Voted and Chofe Joseph Hartwell & Thadeus Commings for the above Said committee

 $4^{\mathrm{ly}}$  Voted the Expence of this meeting be paid by the proprietors being fifteen Shillings — — — — 0 15 0

5<sup>1y</sup> Voted to Adjorn this meeting to monday the forteenth day of September next one o'Clock afternoon at this place

Benjamin Goodridge Modirator recorded this 28<sup>th</sup> day of may 1795 Joseph Hartwell proprietors Clark

Sept ye 14th 1795 being met according to Adjornment at the House of Capt Benja Goodridge in Lunenburg Said meeting opened.

first Voted to allow Benja Redington an account of two pounds Seventeen Shillings and Eight pence — — — — — — — — — — — — 2 17 8

for Services don for the proprietors & attending nine meeting

2<sup>ly.</sup> Voted the Expence of this meeting be paid by the proprietors being

3ly Voted to Adjorn this meeting munday the Eleventh day of January next at one o'Clock after noon at this place

Benjamin Goodridge Modirator Recorded this 15<sup>th</sup> day of Sep! 1795 Joseph Hartwell proprietors Clark

January ye  $11^{th}$  1796 being met according to adjornment at the House of Capt Benja Goodridge in Lunenburg Said meeting opened

first Voted to Except the Reckoning of the Committee Chosen to Reckon with Eleazer Houghton proprietors Treasurer for the proprietors of Lunenburg as follows we the Subscribers being Chosen a Committee to Reckon with the proprietors Treasurer: viz. Eleazer Houghton have attended Said Reckoning and find in Said Houghtons hands of the proprietors moneys arising from the Sales of their Common Lands to the amount of two Hundred and Sixty-Seven pounds Eighteen Shillings Seven pence two farthings. — — — — — — — — — £267 18 7 2

the above Said Houghton Difcharges himfelf by paying the proprietors Debts for which he produces proper vouchers to the amount of Eighty-four pounds Six Shillings Eight pence three farthings. 84 6 8 3 and there remains Due to the proprietors from Said Houghton one hundred Eighty three pounds Eleven Shillings ten pence three farthings - - - -183 11 10 3 alfo in his hands one thousand Continantal paper Dollers paid out five five Hundred twenty one there remains four hundred & ninty paper Dollers January ye 2d 1796. (Errors Excepted)

Joseph Hartwell Committee Thadeus Commings Committee Eleazer Houghton Treasurer

2 <sup>1y.</sup> Voted to allow an account of one pound two Shillings & Six pence to Edward Scott for attending fifteen meetings — — — — — — — — — — 1 2 6 3 <sup>1y</sup> Voted to allow Joseph Hartwell an ac-
count of twelve Shillings and nine pence for Services don for the proprietors and
attending meetings $ \stackrel{\frown}{-}$ $\stackrel{\frown}{-}$ $ -$ 0 12 9
torn over
[122] 4 <sup>ly</sup> Voted to allow an account of three pounds ten Shillings & two pence to Capt Benja Goodridge for Services don for the pro-
prietors and attending meetings $  -$ 3 10 2
prictors and attending meetings $  -$ 3 10 2 5 1 v Voted to allow an account of one pound five
Shillins to Thadeus Commings for Services don
for the proprietors and attending meetings — 1 5 0
6 <sup>ly</sup> Voted to allow an account of Eight Dollers
for Services don for the proprietors and attend-
ing meetings to Eleazer Houghton all that is
due to him to this time — — — 2 8
71y Voted to adjorn this meeting to wednesday the
25th day of may next at one oClock after noon at this
place
Benjamin Goodridge Modirator
recorded this 12th day of January

recorded this 12<sup>th</sup> day of January

Joseph Hartwell Clark

May. ye 25th 1796 being met according to Adjornment at the House of Capt Benjamin Goodridge in Lunenburg Said meeting opped

ment at the Houle of Cap! Benjamin Goodridge in Lunenburg Said meeting opned first Voted to allow Stephen Whitney an ac-

count of Six Shillings for attending four meetings 0 6 0 2<sup>ly</sup> Voted the Expence of this meeting be paid by the proprietors

3<sup>ly.</sup> Voted to Adjorn this meeting to monday ye 26<sup>th</sup> day of December next at one oClock after noon at this place

Benja Goodridge Modirator

Recorded this 26th day of may 1796

7 Joseph Hartwell Clarck

December ye 26th 1796 being met according to adjornment at the House of Capt Benjamin Goodridge in Lunenburg Said meeting oped

first Voted the proprietors Treasurer is Diricted to Call upon Leut Philip Goodridge for the money Due to the proprietors by puting the note or notes in Sute that are against S<sup>d</sup> Goodridge — — — — —

2<sup>ly.</sup> Voted the Expence of this meeting be payed by the proprietors being

3ly Voted to adjorn this meeting to Wednesday the 31st day of may next at one o,Clock after noon at this place

Benjamin Goodridge modirator

Recorded this 27th day of December 1796.

P Joseph Hartwell Clark

[123] May ye 31st 1797 being met according to Adjornment at the House of Capt Benjamin Goodridge in Lunenburg Said meeting opned.

first Voted that the vote passed on the 26th of Last December by the proprietors (viz. that the proprietours Treasurer Call upon Leat Philip Goodridge by puting the notes in Sute, Due to the proprietors,) Shall not be put in Sute till further orders from the proprietors Committy.

Voted to allowe Joseph Hartwell an account of Six Shillings & nine pence for attending three meetings and recording Said meetings £.0 6 9

Voted the Expence of this meeting be paid by the proprietors — — —

Voted to Adjorn this meeting to Election day in the year 1798 at one o'Clock after-noon at this place

Benjamin Goodridge Modirator

Recorded this first day of June 1797 F Joseph Hartwell Clark

May ye 30th 1798 being met according to Adjornment at the House of Capt Benjamin Goodridge in Lunenburg, Said meeting opned.

first Voted and Chose Stephen Whitney in the Rome of Benjamin Redington and Thadeus Commings in the Rome of Leat Phillip Goodridge to Serve as a Committee with the other Committee men in Laying out the Common land making Sale of any that is to be Sold according to former Votes of the proprietors of Sd Lunenburg

Voted the Expence of this meeting be paid by the proprietors

Voted to Adjorn this meeting to the tenth Day of December next at one o,Clock after-noon at this place

Benja Goodridge Modirator

Recorded the 31<sup>ft</sup> Day of may 1798

P. Joseph Hartwell Clark

December ye 10th 1798 being met according to Adjornment at the House of Capt Benjamin Goodridge in Lunenburg Said meeting opned through the Deepness of the Snow, the proprietors Did not attend in in geniral, So it was though Best to adjorn the meeting

Voted to adjorn this meeting to the 29th day of may next at one o'Clock after noon at this place.

Benjamin Goodridge Modirator Recorded the 13<sup>th</sup> Day of December 1798 P Joseph Hartwell Clark

May ye 29th 1799, being met according to Adjornment at the House of Capt Benjamin Goodridge in Lunenburg Said meeting opned

Voted to allow Benj, Goodridge an account of three pounds feventeen Shillings & Eight pence for Expences of St meetings & attendance on Said meeting

Voted to adjorn this meeting to Election Day in the year 1800.

turn over

[124] the 28th of may at this place one o'Clock after noon

Benjamin Goodridge Modirator

Recorded the 30th Day of may 1799

7 Joseph Hartwell Clark

May ye 28th 1800, being met according to Adjornment at the House of Capt Benjamin Goodridge in Lunenburg Said meeting opned

Voted the Expence of this meeting be paid by the

proprietors

Voted to Adjorn this meeting to the Laft wednesday in May 1801 at one oclock after noon at this place

Benjamin Goodridge Modirator

Recorded the Laft day of may 1800.

🔁 Joseph Hartwell Clerk

May y<sup>c</sup> 27<sup>th</sup> 1801 being met according to Adjornment at the House of Capt Benjamin Goodridge in Lunenburg Said meeting opned

dol ets

Voted to alow an ancount of David Kilburns of -1-25 Voted to alow an account of Joseph Hartwells of 0-75

Voted the Expence of this meeting be paid by the proprietors

Voted to Adjorn this meeting to the laft wednefday in may 1802 at this place at one o.clock afternoon at this place

Benjamin Goodridge modirator

Recorded the  $28^{\rm th}$  Day of May 1801

7 Joseph Hartwell Hartwell Clerk

May ye 26th 1802 being met according to Adjornment at the House of Capt Benjamin Goodridge in Lunenburg Said meeting opned

first Voted to allow Cap! Benjamin Goodridge an account of Six Dollers thirty four Sent for Ex- Dol. Cts pences & attend meetings 6 34

2<sup>ly</sup> Voted to Chufe a commity to confult an a torney Refpecting the Northfield road So Called.

3<sup>ly</sup> Voted and Chofe Capt Benjamin Goodridge for Said committy man

 $4^{ly}$  Voted to ehuse a Committee to Recon with the propriertors treasuer

5<sup>ly</sup> Voted and Chofe Cap! Benjamin Goodridge & Thadeus Commings for Said Committee

61y Voted the Exspence of this meetting be paid by the proprietors

7<sup>ly</sup> Voted to adjorn this meetting to the last wednesday in may next 1803 at one o clock after noon at this place

Benjamin Goodridge Modirator

Recorded the 27th Day of may 1802

🔁 Joseph Hartwell Clerk

[125] May ye 25th 1803 being met according to Adjornment at the House of Capt Benjamin Goodridge in Lunenburg Said meeting opened.

per Dollers — — — — 490 0-0-0 0 0 June vs 2d 1802 Errors Excepted

Benja Goodridge Thadeus Committee

Eleazer Houghton Treasurer

Voted that Josiah Stearns Efq! is admitted to act as the legal Reprefentative of Edward Emerfon Efq! by virtue of a power of attorney from Jonathan Bowman Efq!.

Voted to Chuse a Commettee to attend the Committee Chousen by the town to ascertain the bounds of Northfield road.

Voted and Chofe Cap! Benj! Goodridge Eleazer Houghton Stephen Whitney for the abovefaid Committee which

May 9 20 1503 leing and anowing to Attornet of the Hoyle of cop Beniamir Godinge . . buy low witing opened for ist to record The Committee of he no with the proprietor seconderes & we the elubrations he no cho a committee to rehow all deply in Treatures of the Town to pot of a riving the Elensor Congston law attended talk is to a . I me to a with the hatter to all preprietor two thinkers In worly loop into I of out did my america Two farthings Breater House In Frequeres that festal come Egg is admitte and as the hast hage entative of Edward in a on El' by when a apower of attenty from sound from Besman to Chife a foundter a Attend the Committee Chenfer by the ron too hassertain in towns of health her road on these Cost one covering the Progress Stephen whitney for The above are Committee thich (our office are an off of & components to arbe state any port or soils of an our with may be elinguished by the toron or to make any tenent with any perfect or purious that the last committee may thank most for the morning of the provides 1 1701 to More on account of typica intropy of two offer highly three tents to after an account of there of mondent extended to the offer of the local to all the art of the Thei to allow an account of theme formations to seem give cent to allow an account of them good places of the grant give cent the Separate of the new my topped by the properties to adorn the meet of the heart something of may next atthis place to adorn the meet of the heart something of may next atthis place - 112 dist 18% to name comes de irate 1, 2 al one of look after neen received 26 th day of may at 4 to you which (look May 900 1504 to be and a ording to alformment of the node of Cot I samin individue in La crones along of

May you they into a series of the property of the provider of the series of along of the series of the series of along of the series of the se



Committee are authorized & empowered to make Sale of any part or parts of Said road which may be relinquished by the town or to make any Settlement with any perfon or parfons that the Said Committee may think most for the Interest of the proprietors

Voted to allow an account of Stephen Whitneys of two Dollers Eighty three Cents

Voted to allow an account of Eleazer Heughtons Sixteen Dollers twenty five Cents

Voted to allow an account of Benja Goodridges of three Dollers & Eighty three cents

Voted the Expence of this meeting be paid by the proprietors

Voted to adjorn this meeting to the Laft wednesday of may next at this place at one o.Clock after noon.

Benjamin Goodridge Modirator

Recorded 26th Day of may 1803

7 Joseph Hartwell Clerk

May ye 30th 1804. being met according to Adjornment at the House of Capt Benjamin Goodridge in Lunenburg Said meeting opened

first Voted to allow an account of Joseph Hartwells of one Doller & 25 cents

Voted the Expence of this meeting be paid by the propritors

Voted to Adjorn this meeting to the first day of January 1805 next at one o, Clock after noon at this place

Benjamin Goodridge Modirator

Recorded the 31<sup>ft</sup> Day may 1804

P Joseph Hartwell Clerk

[126] January ye 1st 1805 being met according to Adjornment at the House of Capt Benjamin Goodridge in Lunenburg Said meeting opened

first Voted that all contracts Sales & conveyances are established agreeable to there present bounds

2<sup>ly</sup> Voted that the proprietors will contract with Such perfon or perfons (to Settle with & pay to the Several proprietors or their legal representatives Such Sums of money as they are legally intitled to from Said propriety) as will undertake to Settle with the Several proprietors for the leaft Sum, provided Such person or persons Shall give land Security to the Satisfaction of the Said proprietors for the performance of Such contract.

- 3<sup>1y</sup> Voted that the money Saved by the aforesaid contract Shall be distributed amongft the proprietors eaqually and to be paid out by the perfon, or perfons who may be contracted with agreeable to the aforesaid vote.
- 4,  $^{ly}$  Voted to Chufe a committy to Reckon with the Treafurer

Voted & chose for Said Committy Messrs. Josiah Stearns Thaddeus Commings & Benjamin Goodridge

- 5.1y Votd that the expence of this meeting be paid by the proprietors
- 6,<sup>ly</sup> Voted to adjorn this meeting to monday the 14 day of January Instent at ten o.clock in the forenoon at this place

Benjamin Goodridge Modirator

Recorded ye 2d Day of January 1805

7 Joseph Hartwell Clerk

[127] January ye 14th 1805 being met according to Adjornment at the House of Capt Benjamin Goodridge in Lunenburg Said meeting opened

The Committee appointed to Reekon with Mr Eleazer Houghton proprietors Treafurer find that there is in the hands of the Treafurer the Sum of eight hundred and twenty four dollors after deducting Eight Dollers & ninty five cents which is his due

January  $y^e$  17<sup>th</sup>. 1805 accepted and ordered to be recorded

Josiah Stearns Thadeus Commings Committee Eleazer Houghton treasurer

2<sup>ly</sup> Voted that the Sum of ninteen Dollers be paid to the Legal Representives of the original proprietors of twenty five Rights which have not Received their Dividend of four pounds which will be in full of the legal Shears on those rights

3<sup>ly</sup> Voted that the proprietors accept of the proposals of Meffrs, Eleazer Houghton Benja Goodridge Benja Johnfon & Josiah Stearns for undertaking to pay all those of the aforesaid twenty five Shears that Shall be legally Demanded for the Sum of one hundred and Sixty Six Dollers & Sixty Seven cents, provided that they Shall give Sufficient Security for the preformance of that truft

4<sup>ly</sup> Voted to accept the Securety of Eleazer Houghton Benjamin Goodridge & Josiah Stearns for the fullfelment of the aforesaid truft; and order the Treasurer to pay them the aforefaid Sum of money accordingly

5<sup>ly</sup> Voted that the owners of Lots Number 28: & 74: & 81: with two thirds of Lot number 70: excluded from receiving any part of this dividend untill the principle & interest of two notes given by Phillip Goodridge to the proprietors Shall be fully paid. also that the owner of lot Number two Shall be excluded from receiving any part of this dividend untill the principle & intereft of a note of hand given to the proprietors by James Richardson Shall be fully paid. Likewife that the owner of lot number 20: and of one half of lot 32: Shall be excluded from receiving any part of this dividend untill a note of hand given by Edward Scott to the proprietors Shall be fully paid. whereas Col, Aaron Willard at the time of his decease owed to the proprietors a Sum of money which is now Equal to more than one thousand dollers by which means the propriety have been much Iniured therefore

6<sup>ly</sup> Voted that the Eftate of the Said Aaron Willard be forever excluded from receiving any part of the money which has or Shall be divided amongft the Said proprietors Since his deth

7<sup>1y</sup> Voted that Mr Eleazer Houghton the proprietors Treasurer be & he hereby is authorized & empowered forthwith to collect all the money that the proprietors have due to them, with power of inftituting Suets at law (if neceffary) and to plead prosecute & perfue the Same to final Judgement, and Execution, with power of Substi-

tution, and when the faid money is received to pay to the Several persons to whom the money is due the Several Sums which are their due and the remainder to pay to the proprietors or owners of Such rights as are to receive the Same agreable to the vots of the proprietors at the rate of fifteen Dollers & eighteen cents to each right.

8<sup>ty</sup> Voted to adjorn this meeting to the first Day of January 1806 at one o clock at this place

Benjamin Goodridge Modirator

Recorded ye 18th of January 1805

🔁 Joseph Hartwell Clark

# [128] 1806

January 1st The proprietors being met according to adjournment at the house of capt Benjamin Goodridge in Lunenburg, the said meeting was opened, and voted to adjourn this meeting to the sixth day of this Instant at one o clock in the after noon to this place

January 6 the proprietors being meet according to adjournment

Voted that the proprietors Treasurer deduct such sum from the interest of each shear of fifteen dollers and eighteen cents, as will make the shear owned by  $\mathbf{M^r}$  Simon Goodridge (being number twenty eight) equal to the other shears, and pay out the same accordingly — — —

Voted to excuse M<sup>r</sup> Joseph Hartwell from serving clerk for the proprietors any longer — — —

Voted and choose Josiah Stearns clerk of the aforesaid proprietors — — — — —

Voted that the propriety pay the expence of this meeting - - - -

Voted that this meeting be adjourned to Monday the twenty eighth day of April next at two o clock in the after noon to meet at the house of Mr Benjamin Johnson in Lunenburg

Benjamin Goodridge Moderator attest — Josiah Stearns proprietors clerk

\*Woreester fs. January 7th 1806, personally appeard the Hon<sup>te</sup> Josiah Stearns Esq<sup>r</sup> and made solemn oath

<sup>\*</sup>This is a slip affixed to the page by a seal.

that he would be faithfull to the trust reposed in him as Clerk to the proprietors of the Township of Lunenburg. Before me

William Cunningham Justice Peace.

1806

April 28 The proprietors of the original township of Lunenburg met agreeable to adjournment at two of the clock in the after noon at the House of M<sup>r</sup> Benjamin Johnson in said Lunenburg — Voted & choose M<sup>r</sup> Eleazer Houghton moderator protein in the room of Decon Benja Goodridge who is absent —

Voted to allow Mr Eleazer Houghton fourteen dollers & thirty six cents which sum he was charged with in the last settlement as being due from Jona Adams as compound Interest on his note to the proprietors & which sum he refuses to pay — voted to deduct so much of the interest which has arisen on the shears as will reimburst to Mr Houghton the aforesaid sum of fourteen dollers & thirty six cents

[129] Voted that the treasurer do not pay any of the proprietors their shears untill the administrators of the estate of Leut Phillip Goodridge deceased is settled with - -

Voted that the expence of this meeting by paid by the proprietors

Voted to adjourn this meeting to the last wednesday in May next at three of the clock in the after noon to the house of M<sup>r</sup> Benja Johnson in Lunenburg

Eleazer Houghton Moderator protem attest — — Josiah Stearns proprietors clerk

1806

May 28 The proprietors of the original township of Lunenburg met according to adjournment at the house of M<sup>r</sup> Benj<sup>a</sup> Johnson in said Lunenburg — — — —

Voted that the treasurer pay  $M^r$  Samuel Kimball administrator of the Estate of Lieut Phillip Goodridge two dollers & sixty one cents which is the ballance due to said Goodridges Estate on two rights and two thirds of one right — — — —

Voted to allow the following persons the sevaffixed to their names amounting to thirteen Eighty Eight cents in the whole viz to $M^r$ Jos well for attending two meeting $$ \$0.50	dollers & eph Hart-
to Decon Benja Goodridge for the expence	
of one meeting at his house & for at-	
tending three meetings — 2 4	-1
M <sup>r</sup> Benj <sup>a</sup> Johnson for the expense of this	
meeting & for attending four meetings 3 6	32
Mr Eleazer Houghton for serving treasurer	
to this time & for the attendance of	
four meetings — — 3 2	?5
Mr Stephen Whitney for attending this	
meeting — — 2	25
Mr Thaddeus Cummings for attending two	
	60
Mr Simon Goodridge for attending 4 meet-	
ings — 1	
	5
Josiah Stearns for attending 4 meetings	O
\$1— paying Esqr Cunningham,, 20— re-	
	00 010 00
cording the votes of 3 meeting 1 6	30 \$13,,88 

Voted that the treasurer pay Interest on the shears of fifteen dollers & Eighteen cents each; after this day untill paid; unlefs ordered otherwise by the proprietors

Voted to adjourn this meeting to the first Monday in January next at one of the clock in the after noon to meet at the house of M<sup>r</sup> Benj<sup>a</sup> Johnson

Benj<sup>a</sup> Goodridge Moderator attest Josiah Stearns proprietors elerk

## [130] 1807

January 5 The proprietors met according to adjournment at the house of  $M^r$  Benja Johnson — — — —

Voted & Josiah Stearns one of the committee to look up & make sale of the common land in addition to the Committee — — —

Voted to adjourn this meeting to the last wednesday

in May next at two of the clock in the after noon to the house of  $M^r$  Benja Johnson - -

Benja Goodridge Moderator attest — — Josiah Stearns proprietors Clerk

May 27 1807 the proprietors met according to adjournment — -

Voted that the treasurer do not pay any Interest on the shares of fifteen dollers & eighteen cents each untill further order from the proprietors — — — —

Voted that the committee for laying out the proprietors land employ a surveyor & chain men for the purpose of making such surveys as the committee shall think proper, and that one or more of said committee attend such surveys, and in case they find any land which they can recover & dispose of, that the committee proceed to lay out & sell such land and pass deed or deeds of the same, in behalf of the proprietors —

Voted to allow  $M^r$  Benja Johnson three dollers for the expense of providing for this meeting & two dollers & fifty cents for the meeting in January last — \$5.50

Voted To adjourn this meeting to the  $22^{\rm d}$  of June next at two of the clock in the after noon to meet at the house of  $M^{\rm r}$  Benja Johnson

Benja Goodridge Moderator attest — — Josiah Stearns proprietors Clerk

June 22 The proprietors met according to adjournment at the house of  $M^r$  Benja Johnson — —

Voted to choose two agents to make a settlement with the persons who are here after named that have any of Common land in their possession—Said agents Empowed to submit to Reference all matters of dispute which may arise respecting said proprietors land, that may be in the possession of Jacob Jaquith, Aaron Wheeler, Samuel Phelps or David Whitemore, and in the said proprietors behalf to enter into any agreeament, or contract for that purpose as fully & absolutely as said proprietors could do if they were all personally present

[131] Voted and choose Josiah Stearns &  $M^r$  Samuel Kimball for said agents — — — — — — —

Voted that the proprietors Treasurer furnish the agents with a sum of money, not exceeding twenty dollers for the purpose of transacting the aforesaid buisness

Voted that the proprietors treasurer pay the expence of this meeting — — — — — —

Voted to adjourn this meting untill the tenth of august next at 3 oclock in the after noone, to the house of Mr. Benja Johnson

Benj<sup>a</sup> Goodridge Moderator Josiah Stearns proprietors clerk

1807

attest

Aug 10—The proprietors met according to adjournment at the house of Mr Benja Johnson —

Voted that Josiah Stearns & Samuel Kimball the agents choosen at the last meeting be directed to procure a copy of Josiah Williards deed (of the three hundred & one acre & a half lot, which was laid out to him on the 22 day of august 1729—) to John Bridge; or the person to whome it was given; also the copy of the deed to Benja Danforth of a part of said lot if the said copies can be obtained; and afterwards to make a statement of the whole matter respecting said lot & the adjoining lands to some able attorny for his consideration & advice

Voted that the expence of this meeting be paid by the proprietors Treasurer - - - - -

Voted to adjourn this meeting to monday the second day of November next at two o clock in the afternoon to meet at this place

Benj<sup>a</sup> Goodridge moderator attest Josiah Stearns proprietors Clerk

1807

November 2 the proprietors met at the house of Mr Benjamin Johnson agreeable to adjournment

Voted to allow the following sums to the persons to whose names they are affixed viz - - - -

To Josiah Stearns for going to Fitchburg nine times & to mulpus & Clollege land 6 times equal to		
9 days in the whole	9	0
Aug 4 for half a Journy to Worcester viz 1 day	•	
1— eash expended 1,,9— half a horse 0.50	9	59
Sept 3 to horse to Worcester 1— eash expended in	_	
Worcester 1,84 —	2	84
for examining books & making plans &c —		Ô
for recording the votes of five meetings and attend-		
ing do —	1	82
	_	
To Benja Goodridge for three & a half days Carry-		
ing chain &c	9	50
for attending four meetings	1	50
[132] Brought forward	1	
To Eleazer Houghton for one day 1— & for attend-		
ing 5 meetings	9	25
	ئد	ں کے
To Stephen Whitney for one day 1— for attending	1	75
3 meetings 0,,75	1	70
To Samuel Kimball for two days 2— attending 5	9	25
meetings 1.25		20 0
To Simon Goodridge for attending 4 meetings 1 —	1	
To Thaddeus Cummings for one meeting, 25 —		25 50
To John Hartwell for attending two meetings,, 50 —	0	50
To but the mount for our reying o	3	
To Zabdiel B. Adams Esqr for his advice 2 — —	2	~ ^
To Zacharah Whitney for going to Fitchburg., 50 —		50
To Benja Johnson for providing for 5 meetings &		
to attending 5 meetings, carrying chain three		
days & for other expences in full Including this	10	4.0
time — — — —	16	40

Voted to pay the expence of this meeting

Voted to sell a piece of land lying west of nepesegaset pond adjoining to Israel Gibsons land containing about three acres 100 rods

Voted to adjourn this meeting to the last wednesday in May next at 2 o clock after noon to this place —

Benja Goodridge Moderator

Attest Josiah Stearns proprietors — Clerk

Wednesday May 25<sup>th</sup> 1808 the proprietors met according to adjournment at the house of M<sup>r</sup> Benj<sup>a</sup> Johnson in Lunenburg

Voted & chose  $M^r$  Samuel Kimball Moderator protem to act as Moderator of this meeting — —

Voted that the expence of this meeting be paid by the proprietors

Voted to adjourn this meeting to the twentieth day of June next at two o clock in the after-noon to the house of M<sup>r</sup> Benj<sup>a</sup> Johnson in Lunenburg

Samuel Kimball Moderator pro tem attest Josiah Stearns proprietors elerk — — — — 1808

June 20 The proprietors met according to adjourment at the house of  $M^r$  Benj<sup>a</sup> Johnson in Lunenburg — — —

Voted to adjourn this meeting to the last wednesday in May next at one o clock in the after noon to meet at the house of M<sup>r</sup> Benj<sup>a</sup> Johnson in Lunenburg —

Benja Goodridge moderator

attest Josiah Stearns proprietors clerk

Common
Land laid
out

[133] May 31<sup>ft</sup> 1809—The proprietors of
the township of Lunenburg met at the house
of Mr Benja Johnson agreeable to adjournment

Voted that the clerk make a record of a peice of land as laid out by the Committee containing about two and a half acres bounded as follows viz Begining at a heep of stones east of the road, and north of bridge which is over cateconemoug brook Begining at the most Westerly corner thence runing north two degrees west eleven rods & twenty links by land of David Kilburns to a stake & stones the corner of Clarks land, thence east nine degrees north sixty eight rods by Clarks land to a heep of stones, thence west eighteen degrees south, about sixty nine rods by land of Nathan Tyler to the bound first mentioned

Voted that the expences of this meeting be paid by the proprietors - - - - -

Voted to adjourn this meeting to the last wednesday in May next at one Oclock in the after noon to the house of M<sup>r</sup> Benja Johnson in Lunenburg

Benja Goodridge

attest Josiah Stearns proprietors elark

1 75

1810

May 30-The proprietors of the township of Lunenburg met at the house of Mr Benja Johnson agreeable to adiournment

Voted to adjourn this meeting to the third monday in Sept next at two of the clock in the afternoon to the house of Mr Johnson in Lunenburg

Benja Goodridge Josiah Stearns proprietors clerk attest

1810

Sept 17 The proprietors of the township of Lunenburg met according to adjournment - -

Voted and chose Mr Samuel Kimball moderator pro tem

Voted to allow the following accounts, and order the treasurer to pay the same to the several persons to whom due viz

To Benja Johnson for providing for five meetings and attending the same and for going to Harris Tylers &c 3 times to lay out land - - \$5 50 to Benja Goodridge for attending 3 meeting & for going to Harris; Tylers &e 3 times to lav out

land to Stephen Whitney for attending 5 meetings & going to Harris' once to lav out land — — 1.58

To Eleazer Houghton for attending four meeting and for his service as treasure up to this time - 7 00 turn two leaves for the remainder

[134] Know all men by these presents that we Eleazer Houghton, yeomen Benjamin Goodridge Gentleman & Josiah Stearns Esqr all of Lunenburg in the county of Worcester & Common wealth of Massachusetts - Are holden & stand firmly bound & obliged unto the proprietors of the original township of Lunenburg in the full & Just sum of five hundred dollers to the which payment well & truly to be made we bind ourselves our heirs Executors & administrators firmly by these presents, sealed with our seals dated this seventeenth day of January in the year of our Lord one thousand Eight hundred & five

The conditions of this present obligation is such that whereas the above bounden Eleazer Houghton, Benjamin Goodridge & Josiah Stearns in consideration of one hundred & sixty six dollers & sixty six cents have undertaken to pay the sum of ninteen dollers to the legal owners of each of the following rights in the original township of Lunenburg viz numbers seventy nine, sixty five, seventy one, Eighty nine, Eighty Eight, Eighty five, fourteen, nine, seventy five, Eight, three, ten, forty, thirty, sixty six fifty, thirty five, twenty six, fifty nine, ninteen Eighty, sixty one, seventy six, fifteen, & twenty one

Now therefore if the said Eleazer, Benjamin or Josiah, their heirs Executors or administrators shall well and truly pay or cause to be paid the sum of ninteen dollers to the legal representative of any one or more of the aforsaid twenty five Rights before mentioned, when legally demaned with lawful Interst for the same after it is legally demanded, then this obligation to be void otherwise to remain in full force & virtue in witnefs whereof we have hereunto set our hands & seals this seventeenth day of January 1805—in presence of

Thads Cummings Eleazer Houghton [Seal]
Benja Johnson Eleazer Houghton [Seal]
Benjamin Goodridge [Seal]
Josiah Stearns [Seal]

The words when legally Demanded was interlined before signing sealing

[135] Know all men by these presents that we Eleazer Houghton & Benjamin Johnson yeoman, Benjamin Goodridge Gentleman & Josiah Stearns Esqr all of Lunenburg in the county of Worcester and Commonwealth of Mafsachusetts — Are holden & Stand firmly bound & obliged unto the proprietors of the original township of Lunenburg in the full & Just sum of five hundred dollers to the which payment well & truly to be made we bind ourselves our heirs Executors & administrators firmly by these presents in witness whereof we have here unto set our hands & seals this seventeenth day of January in the year of our Lord one thousand eight hundred & five —

The conditions of this present obligation is such that whereas the above bounden Eleazer Houghton Benjamin Johnson, Benjamin Goodridge & Josiah Stearns have in consideration of one hundred & sixty six dollers & sixty six cents, undertaken to pay the sum of ninteen dollers to the legal owners of each of the following rights in the original township of Lunenburg Viz numbers, Seven, fifty Eight, fifty three, eighteen, thirty four, Eleven, thirty three, Seventy two, thirty eight, forty one, forty five, sixty Eight, twenty nine, thirty six,

Sept

[136] brought forward 2 leaves		
To John Hartwell for attending four meeting	\$1	00
to Simon Goodridge for attending 2 meetings		50
to David Kilburn for surveying	1	0
to Samuel Kimball for attending 5 meeting —	1	25
to Thaddeus Cummings for attending 2 meetings		50
to Josiah Stearns for attending 5 meetings & for		
Recording 5 do — and for going to lay out		
land 3 times	2	87

Voted to adjourn this meeting to the last wednsday in May next at two O clock in the after noon to meet at the dwelling house of  $M^r$  Benja Johnson in Lunenburg

Samuel Kimball Moderator Pro tem attest Josiah Stearns proprietors clerk

#### 1811

May 29 The proprietors met according to adjournment

voted that the committee for making sale of the proprietors lands are directed to examin the evidence Respecting a peice of land lying between the land laid out to William Wallis and the land laid out to Moses Mitchell & Nathaniel Page and if it shall appear that said land belongs to the proprietors, to cause the same to be laid out and sold —— also any other peice or peices of land that the committee may be informed of, which belongs to said propritors and make Report at the next — ing ——

voted that the proprietors adjourn this meeting to the last Wednesday in May next at two oclock in the

after noon to meet at the dwelling house of Mr Benja Johnson in Lunenburg

Benja Goodridge moderator

attest Josiah Stearns proprietors elerk —

### 1812

May 27 The proprietors met according to adjournment at the Dwelling House of Mr Benjamin Johnson in Lunen-

Voted & choose Mr Samuel Kimball & Josiah Stearns a Committee to Reckon with Mr Eleazer Houghton proprietors treasurer & report at the next meeting

voted to allow to the several persons hereafter named the sum affixed to their name

[137] To Benja Goodridge for attending two meetings

To Eleazer Houghton for attending two meetings & for his service as treasurer to this time - -2.50

\$0.50

50

75

to Benja Johnson for providing for two meetings & for his attendance at two meetings in full to this time — —

2 08 to Stephen Whitney for his attending at two meet-

to Samuel Kimball for his attending at two meet-

ings 50 25

to Simon Goodridge for attending one meeting

to Josiah Stearns for attending, & Recording two meetings

voted to adjourn this meeting to the last Wednsday in May next at two Oclock in the after noon, to meet at the dwelling House of Mr Benja Johnson in Lunenburg -Benja Goodridge Moderator

attest — — Iosiah Stearns proprietors clerk

#### 1813

May 26 The proprietors met according to adjornment at the House Mr Benja Johnson in Lunenburg - - - -

voted to accept the Report of the Committee for Reckoning with Mr Eleazer Houghton their treasurer which is as follows viz — The committee appointed by the proprietors to Reckon with Mr Eleazer Houhgton their treas-

urer have attended that buisness, and find that t urer has now in his hands notes to the amoun hundred & thirty dollers and eighty six cents if the Interest to the twenty sixth day of Octo which is due from the persons hereafter named —	t of five including ober last
John Patterson & John Billings — — —	43.87
James Richardson — — —	16.88
Edward Scott — — — —	25.54
Thomas Gould & Samson Gould — — —	49 12
Asa Johnson — — — — —	$82\ 15$
Kendall Bouttell — — —	33.70
John & John Goodridges — — —	35 90
M Chase — —	16.52
Caleb Lealand & Eben <sup>r</sup> Lealand — — —	186 58
Jacob Gibson — — — —	40 60
we also find that there is due to said treas	surer the
sum of three dollers & thirty four cents	
May 26 1813 — Samuel Kimball Com Josiah Stearns	ımittee
turn ov	e
[138] Meeting	
11901 McCung	
on the 26 day of May 1813 Brought fordard -	
on the 26 day of May 1813 Brought fordard — Voted that the Proprietors treasurer call on	all per-
on the 26 day of May 1813 Brought fordard — Voted that the Proprietors treasurer call on sons that owe the proprietors either pay the mon	all per-
on the 26 day of May 1813 Brought fordard — Voted that the Proprietors treasurer call on sons that owe the proprietors either pay the mon Renew their notes with good security — —	all per- ey or to
on the 26 day of May 1813 Brought fordard— Voted that the Proprietors treasurer call on sons that owe the proprietors either pay the mon Renew their notes with good security——— voted to allow Samuel Kimball & Josiah Steam	all per- ey or to
on the 26 day of May 1813 Brought fordard — Voted that the Proprietors treasurer call on sons that owe the proprietors either pay the mon Renew their notes with good security — —	all per- ey or to
on the 26 day of May 1813 Brought fordard — Voted that the Proprietors treasurer call on sons that owe the proprietors either pay the mon Renew their notes with good security — — voted to allow Samuel Kimball & Josiah Stearn one doller & fifty cents each for Reckoning with the treasurer — — — —	all per- ey or to as th 3 00
on the 26 day of May 1813 Brought fordard — Voted that the Proprietors treasurer call on sons that owe the proprietors either pay the mon Renew their notes with good security — — voted to allow Samuel Kimball & Josiah Stearn one doller & fifty cents each for Reckoning with the treasurer — — —— Voted to allow Benja Johnson ninety eight cents for	all per- ey or to as th 3 00 or
on the 26 day of May 1813 Brought fordard— Voted that the Proprietors treasurer call on sons that owe the proprietors either pay the mon Renew their notes with good security——— voted to allow Samuel Kimball & Josiah Stearn one doller & fifty cents each for Reckoning with the treasurer————— Voted to allow Benja Johnson ninety eight cents for providing for this meeting & twenty five cents.	all per- ey or to as th 3 00 or ts
on the 26 day of May 1813 Brought fordard — Voted that the Proprietors treasurer call on sons that owe the proprietors either pay the mon Renew their notes with good security — — voted to allow Samuel Kimball & Josiah Stearn one doller & fifty cents each for Reckoning with the treasurer — — — — Voted to allow Benja Johnson ninety eight cents for providing for this meeting & twenty five cenfor attending said meeting	all per- ey or to  as th 3 00 or ts 1 23
on the 26 day of May 1813 Brought fordard — Voted that the Proprietors treasurer call on sons that owe the proprietors either pay the mon Renew their notes with good security — — voted to allow Samuel Kimball & Josiah Stearn one doller & fifty cents each for Reckoning with the treasurer — — — — Voted to allow Benja Johnson ninety eight cents for providing for this meeting & twenty five cent for attending said meeting voted to Benja Goodridge twenty five cents for a	all perey or to  as th 3 00 or ts 1 23
on the 26 day of May 1813 Brought fordard — Voted that the Proprietors treasurer call on sons that owe the proprietors either pay the mon Renew their notes with good security — — voted to allow Samuel Kimball & Josiah Stearn one doller & fifty cents each for Reckoning with the treasurer — — — — Voted to allow Benja Johnson ninety eight cents for providing for this meeting & twenty five cent for attending said meeting voted to Benja Goodridge twenty five cents for a tending this meeting	all per- ey or to as th 3 00 or ts 1 23 t-
on the 26 day of May 1813 Brought fordard — Voted that the Proprietors treasurer call on sons that owe the proprietors either pay the mon Renew their notes with good security — — voted to allow Samuel Kimball & Josiah Stearn one doller & fifty cents each for Reckoning with the treasurer — — — — Voted to allow Benja Johnson ninety eight cents for providing for this meeting & twenty five cent for attending said meeting voted to Benja Goodridge twenty five cents for a tending this meeting to allow Eleazer Houghton five dollers for his see	all per- ey or to as th 3 00 or ts 1 23 t- 25
on the 26 day of May 1813 Brought fordard— Voted that the Proprietors treasurer call on sons that owe the proprietors either pay the mon Renew their notes with good security——— voted to allow Samuel Kimball & Josiah Stearn one doller & fifty cents each for Reckoning with the treasurer———— Voted to allow Benja Johnson ninety eight cents for providing for this meeting & twenty five cent for attending said meeting voted to Benja Goodridge twenty five cents for a tending this meeting to allow Eleazer Houghton five dollers for his se vice as treasurer up to this time & twenty five	all perey or to  as th 3 00 or ts 1 23 t- 25 r- ve
on the 26 day of May 1813 Brought fordard— Voted that the Proprietors treasurer call on sons that owe the proprietors either pay the mon Renew their notes with good security——— voted to allow Samuel Kimball & Josiah Stearn one doller & fifty cents each for Reckoning with the treasurer———— Voted to allow Benja Johnson ninety eight cents for providing for this meeting & twenty five cent for attending said meeting voted to Benja Goodridge twenty five cents for a tending this meeting to allow Eleazer Houghton five dollers for his se vice as treasurer up to this time & twenty five cents for attending this meeting	all per- ey or to  as th
on the 26 day of May 1813 Brought fordard— Voted that the Proprietors treasurer call on sons that owe the proprietors either pay the mon Renew their notes with good security——— voted to allow Samuel Kimball & Josiah Stearn one doller & fifty cents each for Reckoning with the treasurer———— Voted to allow Benja Johnson ninety eight cents for providing for this meeting & twenty five cent for attending said meeting voted to Benja Goodridge twenty five cents for a tending this meeting to allow Eleazer Houghton five dollers for his se vice as treasurer up to this time & twenty five cents for attending this meeting to allow Stephen Whitney twenty five cents for	all per- ey or to  as th
on the 26 day of May 1813 Brought fordard— Voted that the Proprietors treasurer call on sons that owe the proprietors either pay the mon Renew their notes with good security——— voted to allow Samuel Kimball & Josiah Steam one doller & fifty cents each for Reckoning with the treasurer———— Voted to allow Benja Johnson ninety eight cents for providing for this meeting & twenty five cent for attending said meeting voted to Benja Goodridge twenty five cents for a tending this meeting to allow Eleazer Houghton five dollers for his service as treasurer up to this time & twenty five cents for attending this meeting to allow Stephen Whitney twenty five cents for attending	all per- ey or to  as th
on the 26 day of May 1813 Brought fordard— Voted that the Proprietors treasurer call on sons that owe the proprietors either pay the mon Renew their notes with good security——— voted to allow Samuel Kimball & Josiah Stearn one doller & fifty cents each for Reckoning with the treasurer———— Voted to allow Benja Johnson ninety eight cents for providing for this meeting & twenty five cent for attending said meeting voted to Benja Goodridge twenty five cents for a tending this meeting to allow Eleazer Houghton five dollers for his se vice as treasurer up to this time & twenty five cents for attending this meeting to allow Stephen Whitney twenty five cents for attending	all per- ey or to  as th

to allow Samuel Kimball twenty five cents for at-

tending	25
to allow Josiah Stearns twenty five cents for at- ting this meeting & twelve cents for recording f	37
Voted to adjourn this meeting to monday the 3	$1^{\rm st}$
day of May Instant at four oclock in the after noon	
meet at the dwelling house of Mr Benja Johnson in Lun	en-
burg	
Benja Goodridge Moderator	
attest — Josiah Stearns Proprietors clerk	
1813	
May 31 The proprietors met according to adjournmen	t
Voted to Excuse Mr Eleazer Houghton from server	
Treasurer — —	
Voted & choose Mr John Hartwell Treasurer for	the
proprietors to serve untill another Treasurer is choosen	
his Room — — (and said Hartwell was duly sworn	at
the same time)	
Voted to allow the expence of this meeting as use	ual
and that the clerk enter the same —	
to allow Benja Johnson for providing for this meeting	58
and for attending said meeting $-$	25
to allow Benja Goodridge for attending this meeting	25
to allow Eleazer Houghton for ditto	25
to allow Stephen Whitney for do — —	25
to allow Samuel Kimball for do — —	25
to allow John Hartwell for do	25
to allow Josiah Stearns for do & for Recording —	38
Voted to adjourn this meeting to the last wednesd	
of May next to two o clock in the after noon to meet	at

the dwelling house of Mr Benja Johnson in Lunenburg

Benja Goodridge Moderator

attest -- - Josiah Stearns proprietors clerk

[139] 1814

May 25 The proprietors met at the house of  $M^{\rm r}$  Benja Johnson in Lunenburg agreeable to adjournment

voted that the treasurer pay one doller & fifty cents on the grant made on the  $27^{\rm th}$  May 1812--

voted to allow each of the proprietors fifty cents for attend this, and all future meeting that they shall attend

voted to allow Mr Benja Johnson one doller for pro-		
viding for this meeting $$	1	()()
voted that the expence of this meeting be paid by		
the proprietors—viz to Benja Goodridge for at-		
tending this meeting		50
to Eleazer Houghton for do		50
to Stephen Whitney — —		50
to Samuel Kimball — — —		50
to John Hartwell — —		50
to Josiah Stearns for recording and attending —		62
voted to allow Benja Goodridge for going to the		
east part of the town to look for common land		
in June last — —	1	-00
voted to allow Benja Johnson for the like service	1	00
voted to allow Josiah Stearns for do & for servey-		
ing	1	50

voted to adjourn this meeting to the first Monday in Oct<sup>r</sup> next at one Oclock in the after noon to meet at the house of Decon Benja Goodridge in Lunenburg

Benj<sup>a</sup> Goodridge Moderator

attest Josiah Stearns proprietors elerk —

1814

Oetr 3<sup>d</sup> The propritors met at the house of Decon Benja Goodridge in Lunenburg agreeable to adjournment —

Voted and choose a committee to examin into the last settlement with Mr Eleazer Houghton treasurer and to ascrtain whether he was allowed fourteen dollers & thirty six cents which was granted him for what he was charged with in the settlement preceding the last, as being due on a note which Jonathan Adams owed the proprietors & was found not to be due on said note — for said committee choose Josiah Stearns & Mr Sam! Kimball —

Voted to Excuse M<sup>r</sup> Stephen Whitney from serving as one of the committee for looking up & selling proprietors land —— and choose M<sup>r</sup> John Hartwell one of said committee ——

Voted to allow Decon Benja Goodridge three dollers

& fifty cents for providing for this meeting — — \$3 50 and fifty cents for attending said meeting — — 50 to allow Mr Eleazer Houghton for attending 50

### [140] 1814

Oetr 3 <sup>d</sup> Voted to allow Mr Benj <sup>a</sup> Johnson for	attend-
ing this meeting	\$0.50
to allow Mr Samuel Kimball for do	50
to allow M <sup>r</sup> Stephen Whitney for do — —	50
to allow Mr Simon Goodridge for do	50
to allow Mr John Hartwell for do	50
to allow Josiah Stearns for do & for recording	63

Voted to adjourn this meeting to the last Wednesday in May next at two o clok in the after noon to meet at the House of  $M^r$  Benja Johnson in Lunenburg

Benj<sup>a</sup> Goodridge Moderator attest Josiah Stearns proprietors elerk

#### 1815

May 31 The proprietors met at the house of Mr Benjamin Johnson in Lunenburg agreeable to adjournment

Voted that the treasurer pay to Mr Eleazer Houghton (the late treasure) fourteen dollers & thirty six cents which was allowed him on the twenty Eighth day of April 1806 -- with interest for said sum from that date, his not haveing been allowed that sum in the last Reckoning -- -- --

Voted that the mortgage deeds from Benja Goodridge Eleazer Houghton & Josiah Stearns be lodged in the office of the proprietors treasurer -- --

Voted to choose a committee to Reckon with the proprietors treasurer, and choose Josiah Stearns & M<sup>r</sup> Samuel Kimball for said committee

Voted to allow Decon Benja Goodridge for attend-	
ing this meeting	50
to allow Mr Eleazer Houghton for do	50
to allow Mr Stephen Whitney for do	50
to allow Mr Samuel Kimball for do	50
to allow Mr Simon Goodridge for do	50
to allow Mr John Hartwell for do	50
to allow Mr Benja Johnson for attending & provid-	
ing for this meeting	3.50

to allow Josiah Stearns for attending, and recording this meeting —

62

13 75

Voted To adjourn this meeting to Monday the second day of October next at one oclock in the after noon to meet at the House of Mr Benja Johnson in Lunenburg —

Benja Goodridge Moderator

attest Josiah Stearns proprietors clerk

### 1815 Octo 2d

The proprietors met at the House of M<sup>r</sup> Benj<sup>a</sup> Johnson agreeable to adjournment —

Voted that after deducting from the money that shall be collected the amout of all sums that shall be due from Individuals, other than for shares, that we will make a new dividend on the number of shares that have not [141] Received their dividend of fifteen dollers & eighteen cents, and pay out the same to the owners of such shares, or to their legal Representatives as soon as may be convenient

Voted To choose a committee to asertain all sums of money due from the proprietors to individuals, other than for dividends on shares; and also the number of shares that have Rec<sup>d</sup> their dividend of four pounds, that have not Rec<sup>d</sup> their dividend of fifteen dollers & Eighteen cents each

Voted and choose Josiah Stearns Decon Benja Goodridg &  $\mathbf{M}^{\mathrm{r}}$  Samuel Kimball for said committee — —

Voted To allow Mr Benja Johnson for providing for this meeting and for attending said meeting — 3 50  To allow Decon Benja Goodridge for attending said meeting 50  To allow Mr Eleazer Houghton for do — — 50  To allow Mr Stephen Whitney for do — — — 50  To allow Mr Samuel Kimball for do — — 50  To allow Mr Simon Goodridge for do — — 50  To allow Mr John Hartwell for do — 50  To allow Josiah Stearns for do & for recording — 62  To allow Mr John Hartwell for his service as treas-	and the second s	
To allow M <sup>r</sup> Eleazer Houghton for do — — — 50 To allow M <sup>r</sup> Stephen Whitney for do — — — 50 To allow M <sup>r</sup> Samuel Kimball for do — — — 50 To allow M <sup>r</sup> Simon Goodridge for do — — 50 To allow M <sup>r</sup> John Hartwell for do — — 50 To allow Josiah Stearns for do & for recording — 62	this meeting and for attending said meeting	3 50
To allow $M^r$ Stephen Whitney for do $$ 50 To allow $M^r$ Samuel Kimball for do $$ 50 To allow $M^r$ Simon Goodridge for do $$ 50 To allow $M^r$ John Hartwell for do $$ 50 To allow Josiah Stearns for do & for recording $$ 62	meeting	50
To allow M <sup>r</sup> Samuel Kimball for do — — — 50 To allow M <sup>r</sup> Simon Goodridge for do — — 50 To allow M <sup>r</sup> John Hartwell for do — — 50 To allow Josiah Stearns for do & for recording — 62	To allow M <sup>r</sup> Eleazer Houghton for do — —	50
To allow $M^r$ Simon Goodridge for do $ -$ 50 To allow $M^r$ John Hartwell for do $-$ 50 To allow Josiah Stearns for do & for recording $-$ 62	To allow Mr Stephen Whitney for do	50
To allow M <sup>r</sup> John Hartwell for do — 50 To allow Josiah Stearns for do & for recording — 62	To allow Mr Samuel Kimball for do — — —	50
To allow Josiah Stearns for do & for recording $-$ 62	To allow M <sup>r</sup> Simon Goodridge for do — —	50
To allow Josiah Stearns for do & for recording $-$ 62	To allow M <sup>r</sup> John Hartwell for do — —	50
		- 62

urer in full to this time - - -

Voted To adjourn this meeting to Monday the 30 day of october Instant at one O clock in the after noon to meet at the House of  $M^r$  Benja Johnson in Lunenburg —

Benja Goodridge Moderator

attest - - Josiah Stearns proprietors elerk -

## 1815 octo 30

The proprietors met according to adjournment at the House of  $M^r$  Benj $^a$  Johnson

3 3		
Voted To allow M <sup>r</sup> Benj <sup>a</sup> Johnson for providing fo meeting and for attending said meeting —		
to allow Decon Benja Goodridge for attending this	1	30
meeting —		50
and for attending on a committee appointed at		
the last meeting —		50
to allow Mr Eleazer Houghton for attending this		
meeting		50
to allow Mr Stephen Whitney — —		50
to allow M <sup>r</sup> Samuel Kimball for do — — —		50
to do for Reckoning with the treasurer and for his service as one of a committee appointed at the		
last meeting — —	1	00
to allow Mr John Hartwell for attending said meet-		
ing		50
to allow Josiah Stearns for attending & Recording		
this meeting		<b>7</b> 5
& for his service in Reckoing with treasurer and		
for his attendance on a committee appointed at		
the last meeting —	1	00

Voted to accept the Report of the committee appointed to Reckon with their Treasurer which Report is in the following words We the subscribers appointed by the proprietors to Reckon with Mr John Hartwell their treasurer have attended their service—and find the treasure charges himself with haveing Rec! the proprietors money as follows viz

on Caleb Lealands & Eben <sup>r</sup> Lealands note	\$6.95
[ <b>142</b> ] Brought over — — —	6 95
on Mary Chases note — — — —	16.36

Tropritions Accords.	011
on John Goodridges & John Goodride Juns note	6 00
on Kendall Bouttells note — — — —	37.05
on Asa Johnsons note — — — —	91.81
on Jacob Gibsons note — — — —	40 00
Interest on money whilest in his hands	4 50
Whole amount — \$	202 67
The treasurer accounts for the money so Received	
as follows viz By paying on the several grants	
made by the proprietors up to this date — —	80 57
To paying M <sup>r</sup> Eleazer Houghton — —	3 34
To paying Abijah Bigelow Esqr on two bills of	
cost	27 - 50
to paying Abel Carter for going to Dorchester	2.00
by money on hand $   -$	89 26
\$	202 67
· ·	
The committee also finds that there are in the treas	
urers hands notes against the following persons	
for the sums affixed to their names viz Jacol	
Gibson — —	7 50
John Billings — — — —	51 76
Thomas Gould & Samson Gould — — —	57 96
Also notes against the following persons tl	iat are
doubtfull viz Caleb Lealand & Ebenr Lealand now	in Ex-
ecution	
John Goodridge & John Goodridge Junr — —	36 67
Edward Scott — — —	30 13
James Richardson — — —	19 91
Interest on the above notes is east up to the	26 dav
of October $1815$ all which is submitted by	•
October 30—1815  Josiah Stearns Comr Samuel Kimball	nittee

Voted To adjourn this meeting to Monday the first

Benja Goodridge Moderator attest – Josiah Stearns proprietors elerk

#### 1816 -

Jan.y 1st-The proprietors met at the Dwelling house of Decon Benja Goodridge agreeable to adjournment — Voted To allow Mr John Hartwell their treasurer the sum of seven dollers and sixty three cents for paying the amount of their grants made on the 3 day of October 1814 — that was not allowed him in the last Reckoning — — 7.63

*first judgment	\$196,,33 debt
Cost — — — —	16,,93
	213,,26
Second judgt	226,,04 debt
	9, 25 Cost
	25. Exon.
Officers fees for selling equity of Redemption	17, 00
for recording deed —	1, 00 —
Cost of first suit —	\$16,,93
of second suit —	9, 50
Officers fees —	17,00
recording deed	1, 00
	\$44,,43

# [**143**] 1816

Jany 1 Brought up

Voted To adjourn this meeting to Monday the fifth day of Febrary next at one Oclock in the afternoon to meet at the dwelling house of Mr Benja Johnson in Lunenburg —

Beja Goodridge Moderator attest — — Josiah Stearns proprietors clerk

#### 1816

Feb.y 5 The proprietors met according to adjournment at the House of Mr Benja Johnson in Lunenburg

Voted to allow Decon Benja Goodridge for providing for the meeting on the first day of Jan, last \$2 90

<sup>\*</sup>This is a slip affixed to the top of page 143.

to do for attending the last and the present meet-	
ing & for two & a half days time in looking	
up common land — — —	3 50
to allow Mr Benja Johnson for attending two meet-	
ings and for two & a half days in looking up	
common land, and for providing for this meet-	
ing the sum of —	4 31
	Ŧ 31
to allow Mr Stephen Whitney for attending two	4
meetings — —	1
to allow Mr Samuel Kimball for attending two	
meetings	1
to allow Mr Simon Goodridge for attending two	
Meetings	1
to allow Mr John Hartwell for attending two meet-	
ing and for paying capt Harris, Leut Peirce &	
Mr Amos Peirce one doller & thirty seven cents,	
& for eash paid for expences when looking up	
Common land, and for his time in doing that	
buisness —	5 41
to allow Josiah Stearns for attending & recording	
two meetings and for two & a half days sur-	
veying common & other land	3 75
Voted to adjourn this meeting to the last wed	nsday

Voted to adjourn this meeting to the last wednsday in May next at one o clock in the after-noon, to meet at the House of Decon Benja Goodridge in Lunenburg — —

Benja Goodridge Moderator

attest Josiah Stearns proprietors clerk —

#### 1816

May 29 The proprietors met at the house of Decon Benjamin Goodridge agreeable to adjonment

Voted that the committee for laying out Common land Examine the land on the north easterly side of the meadow lots laid out to John Heywood, William Clark & George Wheeler below Cataconemug pond, and ascertain Whether there is any Common land between those lots and the ministeril lot that was laid out on the east side of those lots

Voted to allow Capt Joshua Walker of Rinde seven dollers for the Expence that he has been at in

as etaining the lines of the land that he bought of Henry $ -$	7 00
Voted to allow Decon Benjamin Goodridge for af-	•
sisting in laying out land near Cataconymug	
pond,, 50, for providing for, and attending this	
meeting $2.83$	3 33
to allow Mr Eleazer Houghton for attending this	
meeting	50
to allow Mr Stephen Whitney for do	50
to allow M <sup>r</sup> Samuel Kimball for do	50
54447 4042	
[144] 1816	
Brought over —	
Voted to allow Mr Benjamin Johnson for assisting	
in laying out land near Cataconemug pond &	
for attending this meeting — —	1 00
to allow Mr John Hartwell for money paid out for	
the use of the proprietors, for assisting in lay-	
ing out Common land, and for attending this	
meeting — — —	$2 \ 25$
to allow Josiah Stearns for surveying Common land	
and for making plans &e, and for attending &	
Recording this meeting	1 62
Voted to adjourn this meeting to Monday the	tenth
day of June next to meet at two o clock in the afte	
at the house of Mr Benjamin Johnson in Lunenburg	
Benja Goodride Moderat	

attest Josiah Stearns proprietors elerk — —

1816

June 10 The proprietors met according to adjournment at the house of Mr Benja Johnson in Lunenburg — — —

Voted to direct the committee for laving out Common land, to make further examination Respecting any Common land below Cataconamug pond, adjoining the brook

Voted to adjourn this meeting to the first Monday in Octr next to meet at the dwelling House of Mr Benja Johnson in Lunenburg at one o clock in the after noon

Benja Goodridge Moderator

Josiah Stearns Proprietors clerk attest

1816

Oetr 7 The proprietors met at the House of  $\mathbf{M}^{r}$  Benja Johnson agreeable to adjournment —

Voted to accept the following report of this land laid the Committee for laing out Common land out a new viz September 28th 1816 laid out for the proprietors of the original Township of Lunenburg a piece of land on the southerly side of Cataconamug pond & brook containg about fifteen acres Begining on the south side of the brook 26 rods from Shirley line, thence North 35 west 50 rods by ministeral land to the Edge of the swamp, thence north 83 west 24 rods to the north East corner of meadow lot Nº 6 laid out to William Clark Esgr, thence north 49° west by said meadow 18½ rods to the corner of meadow lot No 5 laid out to John Hevwood thence north 39 west by said meadow No 5-16 rods thence south 39° west by said meadow 38 rods to a heep of stones on the side of the Ridge hill, thence South 392 East on up land 71/2 rods to the south west eorner of meadow lot No 6, thence south 34° East, to the corner of land laid out to Ephraim

[145] 1816

Oetr 7

Peirce, thence south 87 west by land laid out to Joshua Goodridge, twenty five rods to land laid out to Nathaniel Page, thence North  $6^\circ$  west 75 rods to a heep of stones on the ridge hill near the pond, thence, south 87 west by Pages lot 12 to land laid out to Edward Hartwell Esqr thence North 39 west 4 rods thence North 15 west 12 rods to the brook, thence down the brook to the pond, thence on the westerly & southerly sides of the pond untill it comes to the brook below the pond, thence down the brook, to where it began —

Serveyed by Josiah Stearns

approved by the Committee viz Benja Goodridge Benja Johnson & John Hartwell — —

Voted that M<sup>r</sup> John Hartwell the proprietors treasurer use all proper means for recovering the debt due from Caleb & Ebenezer Lealands, by attending to it himself, or by appointing some other person or persons for

that purpose, and to give any deed, or acquitance in behalf of the proprietors that may be necessary & proper in case the Right of Redemtion should be sold —

Voted to allow Decon Benja Goodridge for two	
days looking up common land, and for attend-	
ing this & the last meeting — —	\$3 00
to allow Mr Benja Johnson for looking up Common	land
and for attending this & providing for this and	
the last meeting — — —	3 92
to allow Mr John Hartwell for attending this &	
the last meeting & for two days looking up	
common land and for going to Wm Kilburns &	
eash paid out —	3 50
to allow Mr Stephen Whitney for attending this &	
the last meetings	1 00
to allow Mr Saml Kimball for attending this & the	
last meetings — — —	1 00
to allow Mr Eleazer Houghton for attending this	
meeting	0.50
to allow Josiah Stearns for surveying &c and for	
attending and recording this and the last meet-	
ings — —	3 75

Voted to adjourn this meeting to the first monday in February next at one o clock in the after noon to meet at the House of  $\mathrm{M}^r$  Benja Johnson in Lunenburg

Benja Goodridge Moderator

attest Josiah Stearns proprietors clerk —

#### 1817

February  $3^{\underline{d}}$  . The proprietors met at the house of  $M^{\mathrm{r}}$  Benja. Johnson agreeably to adjournment —

Voted that M<sup>r</sup> Eleazer Houghton is hereby requested to raise a sum of money sufficient to pay two mortgages on the Estate of Ebenezer Lealand of Roxbury and that if the estate does not sell for enough to pay him

# [146] 1817

Febry 3

The proprietors will make good to him the deficiency and reasonable pay for his trouble —

Voted that Josiah Stearns make application to Mr Houghton to perform the aforegoing service for the proprietors

Voted to adjourn this meeting to monday the 10 Instant at one O clock in the after noon to meet at the House of M<sup>r</sup> Benj<sup>a</sup> Johnson in Lunenburg — — attest — Josiah Stearns proprietors clerk

Feby 10 The proprietors met according to adj	
ment at the House of Mr Benja Johnson in Lunenbur	rg
Voted to allow Decon Benja Goodridge for attend-	
ing two meetings, and for going to Leominster	
to see Esqr Bigelow & Esqr Laurence respect-	
ing Ebener Lealands Estate and for going to	
Fitchburg to look up a peice of Common land	1 50
to allow Mr Benja Johnson for attending two meet-	
ings & for providing for two meetings and for	
his horse to Mr Houghtons	362
to allow Mr Stephen Whitney for attending two	
meetings — — —	1
to allow M <sup>r</sup> Samuel Kimball for do —	1
to allow M <sup>r</sup> John Hartwell for do — —	1
to allow Josiah Stearns for attending two meetings	
and for recording, and for going to Mr E	
Houghton	<b>1</b> 50

Voted to adjourn this meeting to Wednesday the 28 day of May next to meet at two o clock in the afternoon at the House M<sup>r</sup> Benja Johnson in Lunenburg

Benja Goodridge Moderator attest — — Josiah Stearns proprietors elerk

#### 1817

May 28 The Proprietors met at the House of M<sup>r</sup> Benj<sup>a</sup> Johnson according to adjournment — —

Voted and choose Josiah Stearns an agent to confer with the owners of land adjoining the land that the proprietors have lately laid out on the southerly side of Cataconemug pond & brook, and request them to show the bounds of their lands

carried up

E1483 1017

Lia	# • 1 101 t	
	May 28 Voted to allow Decon Benjamin Goods	ridge
for	attending this meeting	$0.\overline{50}$
to	allow Mr Eleazer Houghton for attending this	
	meeting —	50
to	allow Mr Stephen Whitney for attending this	
	meeting	50
to	allow Mr Benja Johnson for attending, and pro-	
	viding for this meeting — — —	2 80
to	allow Mr Samuel Kimball for attending this	
	meeting	50
to	allow Mr John Hartwell for attending this	
	meeting	50
to	allow Josiah Stearns for attending & recording	
	this meeting	63

Voted to adjourn this meeting to Monday the  $6^{th}$  day of Oetober next, at one o clock in the after noon, to meet at  $M^r$  Benja Johnson in Lunenburg

Benja Goodridge Moderator attest Josiah Stearns Proprietors clerk

October 6 The proprietors met according to adjournent — -

Voted that the proprietors Committee for making Sale of Common land, are directed to make, or Renew all the necessary bounds of the land lately laid out by Cataconeymug pond and brook; or in any other place where it is necessary — —

Voted to choose a committee to Reckon with the Executor or administrator of the Estate of  $\mathbf{M^r}$  John Hartwell deceased (the late treasurer) and to Receive the money or obligations that belong to the proprietors and to Settle, and Receipt for the same —

Voted and choose Josiah Stearns, Mr Samuel Kimball & Mr Simon Goodridge for said Committee — —

Voted and choose  $M^r$  Simon Goodridge for one of the Committee for looking up, and making sale of Common land in the Room of  $M^r$  John Hartwell deceased — —

Voted to adjourn this meeting to Monday the fifth

day of January next to meet at the House of  $M^r$  Benjamin Johnson at one o clock in the after noon —

Benj<sup>a</sup> Goodridge Moderator Josiah Stearns proprietors elerk

#### 1818

attest

Jany 5 The proprietors met according to adjournment at the house of Mr Benja Johnson in Lunenburg

Voted and choose Mr Samuel Kimball moderator protem

Voted to accept the Report of the committee appointed to Reckon with the administratrix of the Estate of Mr John Hartwell their late treasurer which is as follows viz

## [148] 1818

January 5 Brought forward — — We the subsc	eribers
appointed by the original proprietors of the towns	hip of
Lunenburg to Reckon with the administratrix of	of the
Estate of Mr John Hartwell late of Lunenburg dec	eased,
their late treasurer have attended that service; fine	d that
he had Reed the following sums — of John Billings	$58 \ 49$
of Thomas Gould — — —	38 99
money in his hands on the last Reckoning — —	89 26
interest on the last sum — — —	11 60
_	

It appeared that the treasurer had paid out the following sums viz to Abijah Bilelow Esqr 10 on the bill granted February 1816 — — 21.87 on two bills for May & Octo 1816 - - -33 37 also a bill allowed to Mr Hartwell — — 7 63 interest on the money paid out - -6 23 allow for said Hartwells attending three meeting as pr book 1.50 Recd in money - -17 74 Recd Miss Hartwells note — — 100

198 34

198 34

The committee finds notes against the following persons viz Jacob Gibson — interest now due from the last Settlement 7 50

Thomas Gould Jur — — —	26	11
Edward Scott — — —	30	13
James Richardson — — —	19	91
due on the debt of Caleb Lealand & Eber Lealand		
supposed not Recoverable — — —	253	54
Dec 29-1817-all which is submitted by		
Samuel Kimball \ Com-	:44.	
Samuel Kimball   Comp Simon Goodridge	mete	е

Voted to accept the laying out of the following peice of land that was laid out by the committee on the 8 day of octo 1817

Begining at three maple trees on the southerly side of the brook below Cataconemug pond—thence South 54° west thirteen rods by land of Ezra Cowdry thence north 49 west 18½ rods by land of E Warren Jur thence South 54° west Eight rods to a Juniper tree marked thence north 39° west sixteen rods by land of said Cowdrythence South 39° west thirty eight rods—thence south 39° East Seven and a half rods—thence north 54° East three rods to Warrens South west corner—thence south 34 East Eighteen rods to the heep of stones where the pine tree stod that was the ancient corner of Wm Clarks, George Wheelers & Ephm Peirces meadow lots thence South 872 west twenty five rods over the Ridge hill to the line of the land lately owned by Henrys-thence north 6° west by said Henrys land to a pilliar of stons on the Ridge hill being about 75 rods—thence south 87 west twelve rods to capt Harrises land, thence n 39 E four rods thence north 15 W twelve rods by Harrises land to the brook thence down the brook to the pond, thence on the West and Southerly side of the pond to the brook below the pond thence down the brook to where it began

# [149]

January 5 1818 brought fordard -

Voted and choose M<sup>r</sup> Simon Goodridge Treasurer— Sworn at the same time

Voted that the present treasurer pay M<sup>r</sup> Simon Goodridge one doller that is his due one the

grant of Febry 5—1816 that sum not having been paid to him by the late treasurer — —	1
Voted to allow Decon Benja Goodridge for attend-	
ing this meeting, and for one day laying out	
Common land —	1.50
to allow Mr Eleazer Houghton for attending this	
and the last meetings	1
to allow Mr Stephen Whitney for attending the	
last meeting —	50
to allow Mr Benja Johnson for attending and pro-	
viding for two meetings — and for one day	
lay out common land	3 62
to allow Mr Samuel Kimball for attending two	0 0-
meetings and for Reekoning with the adminis-	
	0
tratrix of the late treasurer —	2
to allow Mr Simon Goodridge for attending this	
and the last meetings and for one day laying	
out Common land — and for Reckoning With	
the treasurer — —	3.50
to allow Josiah Stearns for going to Shirly, to notify Mr Ames — for going to Alexanders,	
Warrens & Cowdrys, and Surveying almost	
most two days, and for making plans, for pay-	
ing Mr David Kilburn 75 cents; and for at-	
tending and recording two meetings	6 32
Voted to adjourn this meeting to the last wedn	iesday

Voted to adjourn this meeting to the last wednesday in May next to meet at the house of Mr Benja Johnson in Lunenburg at one O clock in the after noon

Samuel Kimball Moderator pro tem attest Josiah Stearns proprietors clerk

#### 1818

May 27 the Proprietors met accorning to adjornment at the house of Mr. Benja Johnson in Lunenburg —

Voted and Chose Sam! Kimball Clark Pro Tem:

Voted to adjorn this meeting to monday the fifth Day of October Next at one of O clock in the after noon at the house of Mr Benja Johnson in Lunenburg — —

Benja Goodridge Moderator attest Saml Kimball Proprietors Clerk Pro Tem:

Worcester fs May 27—1818 personally appeared Mr Samuel Kimball and made solemn oath that as clerk Protem of the proprietors of the original township of Lunenburg that he would act faithfully and impartially according to the best of his abilities

Josiah Stearns Just peace

## [150] 1818

October 5 The Proprietors Met according to adjornment at the house of Mr Benja Johnson in Lunenburg

Voted to allow Mr Benja Johnson for attending	
and providing for two meetings	\$5.35
and also for going to Shirley & m! Kilborns	1 50
Voted allow Deen Benja Goodridge for attending	
two meetings — —	1 00
Voted to allow Mr. Eleazr Houghton for Ditto -	1 00
Voted to allow Mr Stephen Whitney for Ditto -	1 00
Voted to allow Mr. Simon Goodridge for attending	
two meetings and for going to Shirley and to	
Mr Kilborns — —	-2.00
Voted to allow Sam! Kimball for attending two	
meeting and for recording the same	1 25

Voted to adjorn this meeting to Last Wednesday in may Next to meet at the house of Mr Benja Johnson in Lunenburg at one O Clock in the afternoon —

Ben<u>ia</u> Goodridge modertor attest Sam! Kimball Clark Pro tem

May 26 1819

the Proprietors met at the honse of M<sup>r</sup> Benja Johnsons according to adjornment — —

the committee for the sale of Common Land Report that they have sold a piece of Common land near Catacolamug Brook & pond to Mr. Mofes Carleton for sixty four Dollars and Recd Sd Carltons Note Dated october 26 1819 for the same payable to the Treasurer to him or his succefer in Sd office for the use of the Propietors of the township of Lunenburg

Benja Johnson Simon Goodridge Comittee Voted to accept the above Report and order the Same

to be Recorded — —		
Voted to allow Mr Benja Johnson for attending and providing for this meeting and Eighty		
seven Cents not allowed the Last meeting	\$3	9
Voted to allow Deen Benja Goodridge for attend-		- 0
ing this meeting — —		50
Voted to allow M <sup>r</sup> Elez <sup>r</sup> Hougton for Ditto — Voted to allow M <sup>r</sup> Simon Goodridge for attending this meeting and seventy five Cents money ad-	0	50
vanced —	1	25
<ul><li>[151] 1819</li><li>May 26 Brought forward</li><li>Voted to allow Sam! Kimball for attending this meeting and Recording the same</li></ul>	\$00	62
Voted to adjorn this meeting to the Last wee in may Next to meet at the house of Deen Benja ridge in Lunenburg at one O: Clock in the after no Benja Goodridge Modera attest Sam! Kimball Proprietors Clerk pro to	∃ Go oon ator	od-
1820		
May 21st the propieters of the original township	of	Laa.

May 31<sup>ft</sup> the propieters of the original township of Lunenburg met according to adjornment at the house of Dec<sup>n</sup> Benj<sup>a</sup> Goodridges in Lunenburg

Voted to allow Deen Benja Goodridg for attending		
and providing for this meeting $$ $-$	3.	08
Voted to all Mr Eleazar Houghto for attending		
this meeting — —	Ō	50
Voted to allow Mr Benja Johnson for Ditto — —	0	50
Voted to allow Mr Simon Goodridge for Ditto —	0	50
Voted to allow Sami Kimball for attending this		
meeting and Recording the Same —	$0\bar{0}$	63

Voted to adjorn this meeting to monday the Second Day of october Next to meet at the house of Deen Benja. Goodridges in Lunenburg two O Clock in the after noon—Moderator

Attest Saml Kimball Clark Pro Tem

1820

October 2<sup>d</sup> the Proprietor met at the house of Deen Benja Goodridges agreeable to adjornment and Voted the Treasurer Call on Mr. Moses Carlton to pay his Note Given to S<sup>d</sup> Treasurer Renew it with a good bondsman

Voted to allow Deen Benja Goodridge for attending this meeting — — — \$0.50 to allow Mr Eleazr Houghton for Ditto — — 0.50 to allow Mr Simon Goodridge for Ditto — 0.50 to allow Sam! Kimball for Ditto & Recording — 0.62

Voted to Choofe a Committee to recon with the Treafurer and Chofe Mr Eleaz! Houghton and Sam¹ Kimball

Voted to adjorn this meeting to the thursday after the Last wenday in may Next at one O clock P. m. to meet at the house Mr. Simon goodridges in Lunenburg Benja Goodridge Moderator

attest Sam! Kimball Cark P T

[152] May 31d 1821 the Proprietors Mett att the house of Mr Simon Goodridge according to adjornment

Voted to accept the Report of the Committee for Reconing with the treafurer and to have the Same Recorded

we the subscribers appointed a Committee by the Propretors of the township of Lunenburg to Recon with their treafurer have attended that Sevice and find that he has Rec<sup>d</sup> of the proprietors money the following Sums.

viz of Mrs. Hartweell — — —	\$17 72
of Thos Gould — — —	27 28
of Jacob Gibson — —	9 45
of Mrs Hartwell — — —	104 00
interest on the same to this Date	15 46
M <sup>r</sup> Mofes Carlton — — —	64 00
interest on the Same to this Date — —	9 49

247 40 60 39

187 01

it appears the treafurer has paid out on Sundry bill to the amount of. — —	60	39
and that the Notes against Sundy persons		
viz — Calvin Eaton — —	67	20
interest on the Same to this Date — —		92
Col <sup>o</sup> Cufhing — —	30	
interest to this Date — —	4	46
Col <sup>o</sup> Edmon Cufhing — — —	72	
intereft to this Date — —		53
Cash on hand — —		90
	187	01
Note Desperate. Edward scott — — —	30	18
James Richardson — — —	19	91
Lealands Debt —	253	44
all which we Submit		
Eleazr Houghton) co	mitte	e
Voted to allow Mr Elezr Houghton for Reconing		
with treasurer — —	0	75
and Sam <sup>1</sup> Kimball for the Same Sevice	U	75 75
and Mr Simon Goodridge for his attendance on		13
that Sevice — —		75
Voted to allow Simon Goodridge for his Sevice		.0
as treasurer and Going to Shirley Leominster		
and the same of th		
& Fitchburg for his Sevice to this Date — —	9	00
& Fitchburg for his Sevice to this Date — — Voted to allow Dec. Benja Goodridge for attend-	9	00
Voted to allow Decn. Benja Goodridge for attend-		00 50
Voted to allow Decn Benja Goodridge for attending this meeting — —	Ō	
Voted to allow Decn. Benja Goodridge for attend-	0	50
Voted to allow Decn. Benja Goodridge for attending this meeting — — — to allow Mr. Elezt Houghton for Ditto —	0	50 50
Voted to allow Decn. Benja Goodridge for attending this meeting — — — to allow Mr. Elezt Houghton for Ditto — to allow Mr. Stephen Whitney for Ditto — —	0 0 0	50 50 50
Voted to allow Dec. Benja Goodridge for attending this meeting — — — to allow Mr Elez! Houghton for Ditto — to allow Mr Stephen Whitney for Ditto — — to allow Mr Benja Johnson for Ditto — —	0 0 0	50 50 50 50
Voted to allow Dec. Benja Goodridge for attending this meeting — — — to allow Mr Elez. Houghton for Ditto — to allow Mr Stephen Whitney for Ditto — — to allow Mr Benja Johnson for Ditto — — to allow Mr Simon Goodridge for Ditto — —	0 0 0	50 50 50 50

[153] 1821 May 31 Voted to allow Sam! Kimball for attending this meeting — — — — — 0.50 and for Recording the meeting and Reconing with treafurer — — — — — — — — — — — — — — — — — —
May 30 1822 the Proprietors met at the house of Mr. Simon Goodridges according to adjornment
Voted to allow Elez <sup>r</sup> Houghton for attending this meeting 0.50 to Deen Benja Goodridge for Ditto — 0.50 to Mr Simon Goodridge for attending this meeting and Providing for the same — 1.40 to Sami Kimball for attending this meeting and Recording and paying Esqr Stearns — 0.92 Voted to allow the abov Voted to adjorn this meeting to thurfday after the the Laft wednefday in may Next to meet at the houfe of Mr Simon Goodridges in Lunenburg one o Clock after noon Benj Goodrige Modrator Sami Kimball Clark Pro Tem
May 29 1823  the Propieters met according to adjornment at the house of Mr. Simon Goodridges in Lunenburg and agreed that Doct Aaron Beard and Mr. Sam! Johnson be admitted to act on the Rights of Mr. Benja Johnson, Dect Voted and Chose Mr. Simon Goodridge Moderator Pro Tem Voted — and Chose Sam! Kimball as agent for the proprietors to afertain what money has ben paid by the Treasurer as Devidens and for other purposes — —
Voted to allow Simon Goodridge two Dollars forty Eigt Cents for providing for this meeting fifty Cents for attending s <sup>d</sup> meeting 2 98 Voted to allow Doer Aaron Bard fifty Cent for at-

0.50

tending this meeting

Voted to allow Sam <sup>1</sup> Johnson fifty cents for attend	
this meeting — —	0.50
Voted to allow Sam! Kimall Seventy five Cents for	
Recoding and attending this meeting	0.75

Voted to adjorn this meeting to thursday the twenty Sixth Day of June Next to meet at the house of Simon Goodridge in Lunenburg at two of the Clock in the after Noon

Simon Goodridge Mod<sup>r</sup> Pro Tem atteft Sam<sup>t</sup> Kimball Clerk P T

[154] 1823 June 26 the proprietors of the town-ship of Lunenburg met at the house of Mr Simon Goodridges according to adjornment

Voted to Chuse an agent to enqure and asertain if the proprietors Common Land be ever out lawed and to furnish s<sup>d</sup> agent with money to Defray the Nesary Expence of the same

Voted and Chose Doe! Aaron Bard for s! agent

Voted to allow Mr Simon Goodridge for providing and attending meeting	2 92
Voted to allow Deen Benja Goodridge for attend-	
ing this meeting	0.50
Voted to allow Mr. Eler Houghton for Ditto — —	0.50
Voted to allow Doct Aaron Bard for Ditto — —	0.50
Voted to allow Sam <sup>1</sup> Kimball for services and at-	
tending this meeting	$2\ 25$

Voted to adjorn this meeting to the first monday in Sep! Next at one O clock in the after noon to meet at the house M! Simon Goodridges —

Benj<sup>a</sup> Goodridge Moderato attest Sam<sup>1</sup> Kimball Clerk Pro Tem

1823 Sept 1st the proprietors of the Township of Lunenburg met at the house of Mr Simon Goodridges according to adjornment

1 Voted and Chofe Mr Elear Houghton Moderator Pro Tem

- 2 Voted that Mr. Eleaz. Hougton be annexed to the Comittee to Search for common Land belonging to the proprietors of Lunenburg
- 3 Voted that the aforesaid Committee Search and Look up all the Common Land and employ a Survayor to Lay out all the their Land
  - 4 Voted to allow the following account -

to Mr. Simon Goodridge for providing & attending	
this meting	\$2.79
to Mr. Eleaz! Houghton for attending this meeting	0.50
to Doc! Aaron Bard for Ditto Ditto	0.50
to Sam! Kimball for attending & Recording this	
meett	0.75

5 Voted to adjorn this meeting to monday the thirteeth Day of October Next one of the Clock after noon to meet at this place

Eleazer Houghton Moderator P in atteft Sami Kimball Clerk Pro Tem

### 1823 Octr 13

the Proprietors of the Township of Lunenburg met according to adjornment at the house of Mr. Simon Goodridges in sd. Lunenburg —

Voted  $1^{\text{ft}}$  and Chofe M. Simon goodridge moderator Pro Tem

$2^{\mathrm{d}}$	to allow Mr Simon Goodridge for Providing	
	and attending this meeting and other Services	\$3.0
$3^{\rm d}$	to allow Doe <sup>r</sup> Aaron Bard 25° for Cash paid	
	and for attinding this meeting $.50$	0.75
$4^{th}$	to allow Mr Sam! Johfon for Attending this	
	meeting	0.50
$5^{\rm th}$	to allow Sam! Kimball for attending this meet-	
	ing and other Services — —	1 50

Voted 6 to adjorn this meeting to the Laft thursday in may next to meet at this place at one oclock after noon

Simon Goodridge Moderator, P T atteft Sam! Kimball Clerk Pro Tem

[155] 1824 May 27 the Proprietors met according to adjornment at the house of Mr. Simon Goodridge in Lunenburg

Voted and Chofe Simon Goodridge Moderator P Tem and Voted to allow the following Sums to the Several perfon here after mentioned

to Mr David Kilborn for Survaying — —	\$3, 00
Mr Simon Goodridge for Proiding & Services	
and attending — —	<b>.</b> 8. 30
Mr Eleazr Houghton for Services & attending	3 50
Doc! Aaron Bard for attending	0.50
Mr Sam! Johnson for attending — — —	0.50
Sam! Kimball for services and attending -	5 00

Voted the Treafurer Pay out the Same

Voted to Chufe a New Clerk

Voted and Chofe Doe! Aron Bard Clerk

Voted to adjorn this meeting to the Last thursday in may 1825 to meet at this place at one oClock in the after Noon

## Sam! Kimball Clerk P T

Worcester fs. May 27th 1824. Personally appeared Doct Aaron Bard and made solemn oath that as Clerk of the proprietors of the original Township of Lunenburg he would act faithfully and impartially according to the best of his abilities before

# Esek Whiting Justice of the Peace

### 1825

May 26th The Proprietors of the town of Lunenburg met according to adjournment at the house of Simon Goodridge in Lunenburg

Voted to allow Simon Goodridge for providing for	
this meeting — —	1 78
Voted to allow Simon Goodridge for attending	
this meeting — —	1 00
Voted to allow Samuel Kimball for attending this	
meeting —	1 00
Voted to allow Aron Bard for attending this	
meeting —	1 00
Voted to allow Aron Bard for recording the pro-	
ceeding of the Proprietors	0.25

Voted to adjourn this meeting until the Thursday next after the last Wednesday in May AD 1826 at two of the clock in the afternoon then to meet at Simon Goodridge in Lunenburg

attest Aron Bard Proprietors Clerk

1826

June 1st The Propritors of the town of Lunenburg met at the house of Simon Goodridge in said town according to adjournment and choose Simon Goodridge Moderator of the meeting

Voted to accept of Artimas Goodridge as a proprietor of said town Benjamin Goodridge having resigned being a member of the committee to look up and sell proprietors land

Voted and choose Artemas Goodridge in the stead of said Goodridge to look up and sell the common and undivid land not yet disposed of belonging to the propietors

[156] Voted to dismiss Eleazar Houghton from serving as committee Man to look up and sell proprietors Land

Voted and choose Aron Bard for one of the committee to look up and sell the common and undivided lands belongin to the proprietors

Voted That the Proprietors who have attended this meeting be allowed to receive one dollar each for his attendance this day.

Voted To pay a bill for attendance of the Proprietors at this meeting Samuel Kimball for selling land in Fitchburg to Jeremiah Kinsman to Aron Bard for box for proprietors book to Simon Goodridge for refreshment amounting to \$11.09

Voted and chose Aron Bard a committee man to recon with the treasurer

Voted and choose Artemas Goodridg a committee man to recon with the treasurer

Voted to adjourn this meeting untill the Thursday next succeeding the last Wednesday in May at two of the clock in the after noon at the House of Simon Goodridge

Attest Aron Bard Proprietors Clerk

The Proprietors committee appointd to recon

# 1827 May 31

with there Treasurer make the following report
That they find due to the proprietors the sum of 242 85
and that the Charge of their Treasurer
for his Services as Treasurer and at-
tending meeting Paying the Members
for attending providing for Meetings
and looking up Common Lands for
the space of Six years amounts to
the sum of \$129 60
Including the following Bill
To Simon Goodridge serving treasurer 6

To Simon Goodinge serving creasurer o		
years	18	
To Simon Goodridge going to Fitchburg		
after Land	1 12	
Providing for and attending this meeting		
Simon Goodrid	3.04	
Samuel Kimball attending the last meet-		
ing	1.00	
Aaron Bard going to Fitchburg and at-		
tending meeting	2.75	
Samuel Johnson attending this meeting	1.00	
Artemas Goodridge going to Fitchburg		
attending	2 36	
_	29 27	129 60

Leaving a Ballance Due the 31st May 1827 of 113 25

Aron Bard

Artemas Goodridge

Voted to adjourn this Meeting until the 29<sup>th</sup> Day of May 1828 at two of the clock in the afternoon at the Dwelling house of Aron Bard

attest Aron Bard Clerk

1828 May 29th The Proprietors of the the Town of Lunenburg met at the Dwelling House of Aron Bard according to adjournment and chose Simon Goodridge Moderator of the Meeting

Voted to pay the Proprietors who atted this meeting the sum of one dollar each Viz

To Simon Goodridge the sum of one Dollar —	1	,,
To Samuel Kimball the sum of one Dollar	1	,,
To Aron Bard for attending one Dollar recording		
twenty five Cts.	1	25
To Samuel Johnson the sum of one Dollar —	1	,,
To Artemas Goodridge the sum of one Dollar	1	,,
To Aron Bard for providing	2	05

## [157] 1828

amounting to the sum of seven Dollars thirty five cents \$7.35

Voted That the above sum be paid out of the Treasury Voted To adjourn this Meeting until Thursday the twenty eight day of May AD 1829 to the Dwelling House of Simon Goodridg in said Lunenburg at three of the Clock in the after noon

Attest Aron Bard: Proprietors Clerk

#### 1829

May 28 The Proprietors of the Town of Lunenburgh met at the Dwelling-House of Simon Goodridge in Lunenburg agreeable to adjournment and chose Simon Goodridge Moderator Pro Tem

Voted To pay those who attend this Meeting one Dollar each

Voted To allow Simon Goodridge for attend-	D.	ets	D ets
ing this meeting the sum of one Dollar	1	00	
Voted To allow Simon Goodridge for exam-			
inging Warrens and Cowdry,s lines the			
sum of one Dollar	1	00	
Voted To allow Artemas Goodridg for attend-			
ing this meeting the sum of one Dollar —	1	00	
Voted To allow Artemas Goodridge for ex-			
aminging Warren,s and Cowdry,s lines			
the sum of one Dollar	1	00	
Voted To allow Samuel Kimball for attend-			
ing this meeting the sum of one Dollar —	1	00	

Voted To allow Aron Bard for attending this meeting and recording the sum of one		
Dollar twenty five cent	1	25
Voted To allow Samuel Johnson for attend-	1	00
ing this meeting the sum of one Dollar Voted To allow Simon Goodridge for provid-	1	OO
ing for this meeting the sum of fifty five		
cents	0	55
	7	80

Voted That the above sum of seven Dollars and eighty cents be paid out of the Treasury

Voted To adjourn this meeting until Thursday the twenty seventh day of May next at three of the Clock in the afternoon at the Dwelling House of Aron Bard in Lunenburg

attest Aron Bard ( proprietors ) Clerk

[158] 1831 The Proprietors of the Town of Lunenburg met at the dwelling house of Aron Bard in Lunenburg agreeable to adjournment and chose Simon Goodridge Moderator

Voted	To allow Simon Goodridge as Treasurer	7	00
	To allow Aron Bard for attending meeting		
	and reording —	1	25
	To allow Simon Goodridge for attending	1	00
	To allow Artemas Goodridge for attending	1	00
	To allow Samuel Johnson for attending	1	00
* *	To allow Samuel Johnson for providing		33
		11	58

Voted That the above sum of eleven dollars and fifty eight cents be paid out of the Treasury

Voted To adjourn this meeting until Thursday the twenty sixth day of May AD 1831 at the dwelling house of Simon Goodridge in Lunenburg at three of the Clock afternoon

attest

Aron Bard Proprietors clerk [**159**] 1833

May 28. The Proprietors met at the Dwelling-house of Aron Bard

Choose Samuel Johnson Moderator Pro tem Choose Aron Bard Treasurer

The Proprietors having receoned with the former Treasurer find due from him the sum of one hundred and nine dollars thirty four cents — — — 109 34 Voted to pay Aron Bard Simon Goodridge

Artemas Goodridge Samuel Johnson for attending two meetings each two dollars
Voted to pay Artemas Goodridge Samuel

Johnson Aron Bard for attending one meeting each one dollar —

3 00

8.00

Voted to adjourn this meeting until May 29th 834 at the Dwelling house of Aron Bard at four of the Clock in the afternoon

[The remainder of the book is blank, with the exception of the last leaf, on the first page of which is the following "Sum of Accounts," and on the reverse the single line relating to interest.]

Sum of accounts Due from the Propriaty of Lunenburg July  $v^{\rm c}$  9  $^{\rm th}$  1781

Eleazer Houghton — in Silver £2 00 0

Ben $^{\underline{a}}$  Redington — — 3 17 9

Philip Goodridge — — 3 7 6

Aaron Willard — — 13 4 10

Thomas Cowdin — — 1 4 0

Ephraim Weatherbee — — 0 6 0


Philip Goodridge Store — — 0 19 0

May 7<sup>th</sup> 1781 Phenehas Hartwell — — 0 6 0 Edward Hartwell — — 2 8 0

this account taken of one of the papers on file and Recorded the  $2^d$  Day of october 1781 by order of the propriators of Lunenburg

pr Joseph Hartwell Propriators Clark

Feby 22 1810 - paid Interest & one doller & ten cents





# INDEX.

The references of the more prominent proprietors have been classified, the first series containing only those relating to lands.

Alexander, 351. ---, Francis, 86, 87. —, William, 23, 86, 87, 94, 232, 238, 239. Allen, Hon. Jeremiah, 2, 12, 42, 73– 76, 157, 236, 244. Ames, 351. Apple Tree Hill, 18, 22, 43, 54, 84, 100, 102, 116, 131, 139, 151, 215, 224, 233. Ashby, 255, 260, 264, 265, 267, 27Ğ. Attendance on meetings to be paid for, 294. Austin, Daniel, 16, 17, 20, 21, 40, 74, 76, 79, 83, 118, 239, 254. Samuel, 144. Bailey, Jedidiah, 256, 257. —, Josiah, 29, 30. Ball, Jonathan, 138–141, 214, 224, 256. (See Wheeler and Ball.) Bard, Dr. Aron, 356-364. Beard, see Bard. Beaver Dam, 94, 201, 232. Pond Meadows, 102. Beath, Walter, 3, 38, 88-91, 101, 170, 204, 211, 238, 245. Beeth, see Beath. Belcher, Jeremiah, 254. Bellows, Benjamin, Jr., 61, 235, 236. Bellows, Col. Joseph, 257, 273. Bennet, Samuel, 117. Bigelow, Abijah, 341, 347, 349. Billing, Samuel, 287. Billings, John, 335, 341, 349. —, Joshua, Jr., 32.

Adams, Francis, 181-184.

—, —, Jr., 312.

copy of, 261.

—, Zabdiel B., 329.

---, Jonathan, 254, 325, 337.

— of Dividends ordered, 298.

Advertisement of Common Land,

Billings, Reuben, 32. Bird, Benjamin, 45, 53, 160. Bleaney, Capt. Benjamin, 235. Blunt, William, 79. Borman, 70, 105-107, 110, 111. 118, 125. Boston, Residents of, see Allen, Jeremiah, Clark, William, Fitch, Zachariah, Hill, John, Willard, Madam Hannah, Willard, Hon. Josiah. Bounds, Present, established, 321. Boutell, James, 250, 251, 254–256, 258, 259, 276, 284. Kendall, 259, 335, 341. Bowman, Jonathan, 320. Boynton, Benoni, 99, 104, 138, 145; 9, 15, 21, 23, 57, 90, 96, 125, 143, 171, 173, 175, 177, 209. —, Eleazer, 82. —, Hilkiah, 2, 146; 15, 18, 21, 24, 68, 78, 79, 96, 100, 119, 122, 124, 125, 143, 151, 170, 171, 173, 175, 177, 217. Brandon, Joseph, 65. Brewer, John, 10, 27, 53–55, 116, 120, 122, 132, 134, 158, 161, 166, 215, 237. Bridge, Ebenezer, 247, 252, 258. —, John, 328. Brown, 236, 246, 249. —, Лагон, 22, 93. —, Col., Hon. Samuel, 33, 34, 37, 42, 109, 132, 137, 156-159, 163, 199, 205, 214, 223, 230, 234. -, William, 75. Burbeen, James, 8, 11–13, 17, 74, 76, 141, 162, 163, 220, 244. Burying Place, 172, 174, 178. Buss, John, 243. Calf, John, 30, 34, 35, 228, 229. Carleton, see Carlton.

Carlile, David, 241.

Carlton, Moses, 352, 354.

Carter, Abel. 341. Cataconamong\*, 6, 39, 70–73, 111, 118, 121, 127, 150–152, 198, 202, 226, 227, 330, 343–345, 347, 348, 350, 352. Chapman, Daniel, 257, 258. Charlestown, see Dowse, Jonathan. Chase, Mary, 335, 340. Clark, Jonas, 34, 36, 37, 45, 160. Robert, 22, 23, 87, 93, 108. 231, 232. –, William, 13, 25, 38, 42, 66, 88. 90, 140, 152, 156, 157, 197-202, 205, 206, 222-224, 256, 330, 343, 345, 350. Clay Pit Meadows, 12, 20, 40, 79, Sõ, S3. Cobit, 244. Colbern, James, 7-9, 24, 142, 175, 214. Colbourn, see Colbern. College Land, 155, 221, 239, 254, 293, 329, Comin, see Commings. Commings, Robert, 41, 45, 109, 132, 159, 16ō. —, Thaddeus, 262, 277, 279, 283– 286, 288, 290, 292, 293, 295, 300– 302, 304, 308-310, 314-316, 318, 320, 322, 326, 329, 332, 333. Concord, see Commings, Robert, Lee, Dr. Joseph, Prescott, Jonathan. Cory, Benjamin, 5, 7, 63, 66–68, 124, 170, 210, 212.

124, 170, 210, 212. County Road, 250. Cowdin, Capt. Thomas, Jr., 247, 249–252, 259, 262, 271, 272, 296,

297, 364. Cowdry, Ezra, 350, 351, 362. Conningham, William, 325, 326

Cunningham, William, 325, 326. Cushing, Col. Edmon, 355.

Danforth, Benjamin, 328. —, Nicholas, 246, 252. Davies, Samuel, 24.

Densmöre, see Dunsmore. Divoll, John, 115, 231.

Đodge, Noah, 178, 227.
 Đorchester, 341; see Tailer, Col. Wm.
 Farm, 46, 98, 113, 114, 124,

130, 133, 209, 248, Downes, Col. Samuel, 241, 249–251, Dowse, Jonathan, 3, 28, 47, 48, 223.

Dunsmore, John, 254. —, Phinehas, 307, 308, 312.

Eaton, Calvin, 355. —, Person, 273. Eighty acres laid out, 185.

Emerson, Edward, 130–132, 134 158, 160, 320.

Estebrook, Jedediah, 261, 263–269. Evans, Thomas, 32.

FARNSWORTH, 62, 110, 114, 120.

—, Isaac, 71, 141–143; 23, 25, 32, 49, 77, 97, 116, 165, 169, 175, 177, 178, 180, 209, 213, 216, 225.

—, Joshua, 218. —, Samuel, 113, 114, 216.

Ffvfe, see Fvffe.

Fisk, John, 16, 20, 77–83, 155, 170, 221, 222, 238, 245.

Fitch, Capt. Joseph, 241.

—, Col. Thomas, 122, 159, 212, 228. —, Zachariah, 181, 182, 184. Eitelburg, 10, 28, 196, 241–244.

Fitchburg, 10, 28, 196, 241–244, 246, 247, 251–253, 255, 259–265, 267, 270–272, 276, 296, 297, 313, 329, 347, 355, 360, 361.

— Meeting House, 242, 247, 249, 253, 262.

Flagg, Maj. Elcizer, 9.

Flat Hill, 8, 21, 57, 58, 65, 75, 86, 87, 101, 142, 146–148, 204, 217, 218.

— Rock Hill, 253.

Forster, Mexander, 162, 229.

Foster, Isaac, 239.

Fox, 253. Frost, 246.

—, Benjamin, 28, 253.

Fullam, Col. Francis, 164, 165, 180.

—, Phinchas, 244.

—, see Fullum,

Fuller, 256.

Fullum, 242, 250.

—, see Fullam.

Fysic, Robert, 17-19, 44, 60, 212.

Gardner, Rev. Andrew, 1, 38-40, 43, 46, 83, 88, 89, 144-146, 223. General Court, Petitions to, 275, 282, 304.

Court's Committee's Farm, 129, 164, 165, 179-181, 187, 188, 244, 249.

Gibson, Arrington, 53, 59.

—, Isaac, 242, 252.

—, Israel, 32, 329.

—, Jacob, 335, 341, 349, 354.

—, Capt. John, 109, 230.

—, Jonas [error, see Gilson].

—, Capt. Reuben, 109, 264, 266, 268.

The spelling here followed is the one most frequently used of the thirteen forms which appear on the records,

Gibson, Timothy, 6, 46, 61-64, 68, 110, 112, 114, 149, 150, 157, 229, 230, 234, 241.

Gill, Lawyer, 299.

Gilson, Jonas, 22, 80, 86, 87, 93–95, 232, 233.

Goodale, 250.

Goodridge, Artemas, 360-364.

- —, Capt. Benjamin, 5, 36, 62, 109, 113-117, 120, 125, 149, 153, 154, 178, 184, 212, 228, 237-240, 245, ..., Capt., bea. Benjamin, 248, 262, 313; 192, 195, 247-253, 257-262, 264, 266, 268, 276-286, 290, 292, 293, 295, 300-302, 304-349, 351-
- 357, 360. —, David, 192.

—, John, 52.

—, John and John, Jr., 335, 341.

Joshua, 109, 112, 115, 120. 121, 231, 345.

Lieut. Philip (d. 1729), 115, 120, 122-124, 235.

- Lieut, Philip, 237-239, 245.255, 257, 262, 263; 191-193, 195, 196, 247, 249, 256, 259, 260, 266, 268-275, 277-304, 311, 317, 318, 323, 325, 326, 364; his store, 364.
- -, Simon, 324, 326, 329, 333, 334, 338, 339, 343, 348, 350-364. Gordon, James, 108, 219, 226, 233, 236, 254, 255, 258. Gould, 257, 258. —, David, 66.

\_, Jacob, 80, 85, 87, 137, 172, 217, 233, 238.

-, Capt. Joseph, 6, 15, 16, 27, 28, 49-51, 68, 72, 73, 76, 110, 112, 121, 152, 167, 220, 236.

—, Moses, 85, 86.

—, Samson, 335, 341.

—, Thomas, 335, 341, 349, 354. —, Thomas, Jr., 350.

Great Brook, 229.

Groton, see Parker, Phineas. - Line, 8, 11, 17, 60, 72, 74, 102, 136, 146-148, 167, 219, 226, 236, 237.

Meeting at, 180, 181.

— Road which goeth to, 90.

— Southwest Corner, 72. Grout, John, 39, 143, 144.

Haistings, John, 108, 169, 224. —, Nathaniel, 258.

Hale, Dr., 243.

Thomas, 26, 34, 36-38, 89, 163. Harkness, Thomas, 217, 218, 255, 257, 289.

Harrington, Ebenezer, 10. Harris, 250.

—, Capt., 331, 343, 350.

Nathaniel, 55-60, 112, -120.134, 154.

Hartwell, Lieut, Edward, 5, 43, 44, 67, 69, 99, 110-112, 121, 123-127, 152, 162, 168, 169, 175, 189, 190, 204, 207, 215-220, 227, 234, 237, 239-241, 248, 345; 1-75, 77-88, 90-117, 119-185, 187-246, 265-267, 273, 364.

—, John, 329, 333, 335-349.

—, Joseph, 192, 253–261, 263, 272– 322, 324, 364.

—, Miss, 349.

-, Mrs., 354. -Phinehas, 10, 246, 289, 364.

Harvard College, see College Land. Harward, 258.

Harwood, Nathaniel, 74, 75, 101-103, 113, 219, 237, 254.

–, Peter, 100.

Haskel, Dr. Abraham, 312.

Hastings, 107, 153, see Haistings.

Heal, see Hale.

Henry, 354, 350.

Heywood, John, 4-7, 36, 63, 67-69, 73, 124, 137, 166, 170, 178, 202, 228, 241, 343, 345.

-, Nathan, 5, 7, 68-72, 105, 112, 124, 215, 220; 1-60, 62-75, 77-88, 

59, 62, 64, 65, 67, 68, 70, 74-78, 80, 86-88, 90, 93, 95, 101, 113, 119, 125, 130, 132, 138, 139, 141, 143, 145-148, 151, 164, 166, 177, 179, 204, 214, 216, 218, 220, 223, 230, 231, 233-236, 238-242, 244, 250, 251, 253, 255, 319-321, 330. Hill, John, 7, 8, 24, 25, 29-34, 142,

192, 205, 217, 236. -, Thomas, 24, 25.

—, Zaccheus, 24-26, 137, 163. Hingham, see Thaxter, Samuel.

Horsemeat Meadows, 9, 142.

Hosmer, Stephen, 244.

Hospital Farm, 262, 272.

Houghton, Eleazer, 36, 39, 43, 106, 110, 118-120, 122, 149, 154, 198, 201, 228, 258, 259.

—, Eleazer, Jr., 262, 272; 28, 192, 247-252, 257, 277, 279, 294, 295, 300, 303, 305, 308-310, 315, 316, 320-323, 325, 326, 329, 331-341, 344, 346-348, 351-360, 364.

–, Jonas, 113, 125, 131, 178, 210.

Handton Innethan 179	Hanny Late Combutate
Houghton, Jonathan, 178.	House Lots—Concluded:
House Lots:	55-148, 201, 204, 207.
1-1, 38, 88, 89, 145, 200, 222,	56-95, 96, 98, 206, 214.
234.	57-44, 96, 97, 209, 214.
	50 0 00 150 999
2-2, 3, 153, 154.	58-8, 99, 156, 333.
3-2, 4, 13, 89, 197, 222, 332.	59-100-103, 140, 332.
4-2, 4, 161, 162.	60-44, 269, 214.
5-4, 28, 199.	61-54, 55, 332.
6-4, 5, 7, 235, 236, 240.	62—105-107, 206.
7-7, 8, 156, 157, 333.	63-140, 224.
8-9-11, 240, 242, 332.	64
9-11, 12, 332.	$65-109, 33\overline{2}.$
10-11, 13, 84, 203, 332.	66-113, 332.
11 11 10 150 999	
11-14-16, 156, 333.	67-114, 116, 117, 237.
12-15-19, 143.	68-149, 151, 158, 333.
13-20, 21, 204.	69-117-119.
14-3, 40, 167, 332.	70—120.
15—24, 25, 332.	71-57, 134, 332.
16-3, 26, 199.	72-61, 63, 158, 333.
17—198, 199.	73—43, 123, 124, 127, 215.
18-29, 156, 157, 333.	74—127-129, 165, 166.
10 19 90 80 107 999 999	75—13, 89, 130, 197, 223, 332.
19—13, 29, 89, 197, 223, 332.	
20-30-32, 34, 51.	76—133, 134, 332.
21-34, 36, 332.	77-209, 210, 214.
22-36, 37, 145, 243.	78—130-132.
23-144, 145, 203, 243.	79-135-137, 170, 171, 332.
21 10 12 1 15	
24—40-42, 145.	80-104, 332.
25—41, 159.	81—138-140, 224.
26-44, 46, 332.	82-141, 143, 159.
27-47, 48.	83-54, 55, 141, 143, 144.
28—49, 51.	
20-19, 31.	84-38, 39, 89, 143, 144, 223.
29-52, 53, 156, 333.	85-43, 89, 204, 208, 332.
30-53-56, 332.	86-43, 89, 204, 208.
31-53, 55-57, 134.	87-44, 123, 125-127, 138, 168,
32-56, 59-61, 214.	169, 215, 216, 218, 240.
33-61-64, 158, 333.	88-110-112, 150, 332.
34-62, $64$ , $65$ , $156$ , $157$ , $333$ .	89-135, 136, 163, 332.
35-45, 46, 64, 65, 332.	Hubbard, Jonathan, Jr., 24, 165,
36-2, 45, 65-67, 153, 156, 157,	187, 188, 190.
333.	Hunt, Samuel, 233.
37-45, 66, 67, 69, 207.	Hutchens, Benjamin, 3.
38-46, 67, 69, 70, 158, 220, 333.	Hutchings, Lieut. Phinchas, 191.
39	Hutchins, Joshua, 13-16, 75, 89, 170,
40-73, 235, 236, 240, 244, 332.	173, 175, 177; 3, 17, 53, 54, 56,
	57, 91, 108, 112, 124, 125, 127,
41-76, 77, 156, 158, 333.	
42-77, 79, 170, 171, 207.	134, 143, 173, 175, 225.
$43-81, 159, \overline{2}13, 214.$	
44-72, 81-83, 85.	Indian Field, 209.
45-72, 80, 156, 158, 333.	Islands, 247.
46—43, 72, 84, 89, 204, 208.	1
40-40, 72, 04, 00, 204, 200.	1 1 007
47-86, 214.	Јадити, Јасов, 327.
48-88, 197, 198, 223.	Jewell, James, 2, 109, 122, 153-155;
49-89.	93, 135, 165, 178, 180, 187, 203.
50-91, 92, 332.	Johnson, Asa, 335, 341.
51-22, 23, 159.	—, Benjamin, 258, 313, 323-340,
52-22, 152, 159, 231.	342-349, 351-356.
53-43, 93, 94, 146, 147, 156,	—, Dea. Samnel, 4, 172, 235.
157, 333.	—, Dea. Samnel, 4, 172, 235. ————————————————————————————————————
54-89, 148, 164, 200, 204, 205,	284, 290-293, 295-297, 301, 304-
208.	306, 308, 311-313.

Johnson, Samuel, 356-359, 361-364. Jones, Elnathan, 127, 128.

—, Lieut. Josiah, 62, 64.

—, Samuel, 101, 124, 130, 179, 181, 187-190, 204, 217, 234, 235. —. William, 53, 59, 172.

Kamp. 253.

Kendall, Asa, 32.

—, Jonas, 243, 250, 298.

Kibby, James, Heirs of, 184, 242.

Kilborn, 258, 352.

Kilburn, David, 258-261, 311, 313, 319, 329, 330, 333, 351, 359.

—. William, 346.

Kimball, 253.

—, George, 28, 246, 256, 257.

——, Samuel, 325, 326, 328-331, 333-341, 343, 344, 346-362.

—, Thomas, 26.

Kinsman, Jeremiah, 360.

LANCASTER, see Wheeler, Jonathan. —, Line, 7, 57, 68, 69, 72, 112, 115, 117, 153, 155, 211, 241.

New Grant, 69, 96, 99, 105, 125, 130, 131, 170, 171, 209-211,

- North River, North Branch of, 126.

Laurence, Esq., 347.

Lawrance, William, 14-16.

Lealand, Caleb, 335, 340, 341, 345,

 Ebenezer, 335, 340, 341, 345-347, 350, 355.

Lee, Dr. Joseph, 289, 296. Leominster, 270, 271, 347, 355.

 Line, 239, 243, 248. See South Line.

- Road leading to, 241.

Little Pond, 112.

Low, 313.

—, Joseph, 252, 263.

MacFedrich, Macfedris, Mackfeddrich, Mackfadrich, Macpheadris, Archibald, 21, 59-61.

MacIntire, 246.

Manoosnock, 12, 59, 162, 216, 229, 262, 267.

Manosnet, see Manoosnock.

Martin, Joshua, Jr., 257, 262, 275-

Mashapoag, Mashapooge, see Massapog.

Massapog, 39, 115, 117, 121, 125, 230.

Meadow Lots:

Beaver Pond, 1, 102.

Cataconamoug, 1, 39, 198; 2, 39, 198; 3, 201; 5, 6, 202, 345; 6, 345.

Clay Pit, 1, 83; 2, 80; 3, 79; 4, 20; 6, 12; 7, 12.

Horsemeat, 2, 9; 3, 142. Massapog, 4, 230.

Mulpus, 1, 38; 5, 66; 11, 217; 14, 47. Lower, 1, 161; 2, 2, 160, 240; 3, 35, 160; 4, 18; 6, 202; 7, 4; 8, 3; 9, 3. Upper, 1, 49; 2, 32; 3, 15, 29, 33; 4, 15, 29; 5, 15, 104; 6, 129; 7, 96, 100; 8, 96, 100, 249: 9, 52.

Pearl Hill, 1, 236; 3, 1; also 14. 41, 75.

Perham's, 27, 48.

Turkey Hill, 1, 232; 2, 232; 3, 94; 4, 232.

Meeting House, 176, 214.

— in Fitchburg, Road leading to, 242, 253. - — Land. 7.

Menoosnock, see Manoosnock.

Mills, 118, 119, 170, 172, 247, 262.
Ministerial Land, 1, 9, 24, 71, 72, 91, 141, 142, 145, 196, 200, 254-256, 277, 293, 312, 313, 345.

Mitchel, Andrew, 108, 231, 258.

-, Moses, 23, 87, 231, 233.

Moffet, Joseph, 87.
—, William, 87.

Monoosnock, Monosnet, Moonosusnock, Moonussnouck, see Manoosnock.

Moor, 247, 253.

—, Jonathan, 166.

Mulpus, 2, 3, 14, 15, 18, 21, 29, 32, 35, 38, 47, 49, 66, 79, 89, 96, 100, 104, 129, 147, 160, 170, 172, 202, 217, 235, 236, 249, 329.

Neesepegesuck Ponds, 38, 89, 140, 141, 329.

Nepesegaset, see Neesepegesuck. Newbury, see Poor, Jonathan. Norcross, Jeremiah, 172.

North Range of Lots, 28, 31, 37, 40, 41, 54, 56, 62, 203.

Town Line, 3, 11, 14, 27, 30, 35, 42, 48, 50, 75, 97, 99, 106, 128, 131, 134, 140, 141, 155, 156, 161, 206, 214, 221, 224.

Northeast Corner, 11.

Northfield Road, 24, 30, 34, 41, 44, 56, 69, 130, 145, 268, 272, 319-321.

290, 296, 306.

Proprietors' Debts, 116, 176. Northwest Corner, 156, 158. - Meetings, 169-196, 261, 364. OLIVER, Hon. Andrew, 2, 166, 233, — —, Attendants to be paid, 294. Puffer, Jacob, 32. Punch Brook, 233, 249. 240, 242. Orsborn, 253. Putnam, Daniel, 252, 263. Page. 40, 79. —, David, 218. —, Esquire, 313. —, Jonathan, 152, 243. REDINGTON, Benjamin, 262, EDINGTON, Benjamin, 202, 212, 275; 192, 195, 247, 250-253, 256, 258-261, 264, 266, 268, 277-280, 284-286, 293, 295, 299, 300, 304, 305, 307-311, 313, 314, 318, 364. -, Joseph, 13, 17, 20, 50, 73, 74, 76-78, 235, 236. -, Nathaniel, 23, 73, 87, 111, 121, 152, 231, 333, 345. -, Samuel, 18, 22, 23, 39, 93-95, Rendezvous Lower Meadows, 214. 107, 170, 177, 215, 225, 231, 232. Richards, John, 108, 255. Park, John, 252. Richardson, Ebenezer, 110, 112, 166, Parker, Phineas, 17, 18, 308. 167, 241, Paterson, Joseph, 262. Patterson, James, 276-278.

\_\_\_\_\_, John, 335. –, Maj. James, 253-260, 262, 264, 272, 274, 276, 311, 312, 314, 323, 335, 341, 350, 355. Paul. Robert, 40. Thomas, 123. Pearce, 121, 212.
—, David, 63, 68, 109-112, 120, Rindge, see Walker, Capt. Joshua. Ritter, 238. River, 5, 18, 19, 36, 116, 120, 132, 124, 152. -, Dea. Ephraim, 62, 73, 110, 112, 114, 119, 121, 124, 132, 139, 149-151, 178, 219, 224-227, 345, 350; 11, 28, 61, 129, 156-158, 160, 162, 166, 180, 184, 187, 189, 134, 135, 139, 212, 225, 228, 233, 241, 242, 247, 249, 250, 253, 259, 260, 262. Rollstone Hill, 19, 115, 119, 122, 212, 228, 250, 252, 262, 267. 192, 199, 205, 218, 228, 229, 240, Roxbury, see Lealand, Ebenezer. 242, 243, 245. Russell, William, 61. —, see Peirce. Salem, see Brown, Samuel, and Pres-Pearl Hill, 32, 42, 63, 102, 108, 126, 131, 157, 208, 223, 224, 229, cott, Rev. Benjamin. Sanderson, 128. 230, 234, 262. — Brook, 143. — Meadows, 1, 14, 41, 75, 236. Sawmill at Mulpus Falls, 170, 172. —, Capt. Willard's, 118, 149. School Lot, 108, 109, 196, 256, 277, Peirce, Amos, 343. 293. ——, Ephraim, Jr., 117. Scott, 154. –, Lieut., 343. —, Edward, 247, 261, 262, 272, 275, 296-299, 304, 316, 323, 335, 341, 350, 355. —, see Pearce. Perham's Meadow, 27, 48. Perley, 247. —, Hugh, 33, 41, 42, 224. —, John, 59, 60, 62, 170. Phelps, Samuel, 327. Platts, Abel, 24. Pool, Poole, 7, 71, 104, 141, 142, 259. Second Divisions: 1 - 11.—, Eleazer Flagg, 16. 2-12, 221.—, John, 10, 161, 162, 217. 3 - 221.—, Jonathan, 9, 10, 129, —, Justice, 158, 161. —, Capt. Timothy, 10, 161-163, 4-10. 5 - 43.217, 229, 244. 6 - 43.7 - 135.Poor, Jonathan, 164. Pratt, David, 253, 259, 262. Prescott, 37, 41, 55, 81, 103. 8-135.9-97, 197, 206. —, Justice Benjamin, 158, 159, 215. 10 - 97.—, Rev. Benjamin, 81-85, 129, 135, 11-97, 99, 249. 168, 203, 215, 217, 218, 220. —, Maj. Jonathan, 167, 168, 203. 14-128. 15 - 3.16-153. Present Bounds Established, 321. Probate Court, 278, 280, 282, 286, 18 - 48.20 - 131.

Second Divisions—Continued:	Second Divisions — Concluded:
21—131, 132, 234.	87-149.
22-30, 134.	89—123.
23-26, 30, 226.	90—115.
24-26, 30, 106.	93—123.
	97-94.
25-50, 27, 106.	
26-35, 50.	Second Part, The, 197.
27-35, 50, 161.	Secretary's Land, 34, 242. See Wil-
28-35, 161.	lard, Hon. Josiah.
29-14, 161.	Sheple, Capt. John, 164, 180. See
	General Court's Committee.
30-41.	
31-40, 41, 153.	Shirley, 351, 352, 355.
32-40, 25, 31.	— Line, 345. See Groton and Stow.
33-62, 31.	Smith, Elisha, 104, 137, 158, 159,
	240.
34—62, 31.	
35-62, 203, 219.	—, Renben, 272.
36-56, 203, 235.	Snow, William, 243.
37-37, 56, 203.	South Line, 162-164, 216, 217, 229,
38-37, 54, 56.	235, 244, 248, 251, 259. See
	Leominster Line and Lancaster
39-37, 54.	
40-27, 28.	Line.
41-17.	— — Angle of, 229.
43-221, 236 (see No. 53).	Southeast Corner, 71, 72.
	Southwest Corner, 85, 129, 164,
44—82, 221, 235.	105 100 017
46-91.	165, 180, 217.
47-92.	Speer, Robert, 24.
49-60.	Sprage, Ebenezer, 2, 3.
50-21, 142, 217.	Stearns, Col. Abijah, 192-195.
51-21, 86, 142, 217.	—, David, 190.
52-86, 142, 217.	—, Capt. Josiah, 256, 257, 282,
53—147, 236 (see No. 43).	320, 322-349, 351, 352, 356.
54—147.	Stiles, 76.
55—148.	—, Jacob, 95-100, 248.
56-74, 148.	Stow Line, 52, 72.
57-74, 75.	Stratton, 250.
58-74, 146, 234.	Strobridge, Capt. William, 165.
59-8, 146.	Swan, John, 87.
60-8, 167.	
61-23, 231.	Tarbell, Eleazer, 217.
62-23, 231.	Tayler, Thomas, 244.
62 97	—, Col. William, 146-148, 164,
63-87.	100 001 012 Cos Conough Count's
65-58, 101.	180, 204, 213. See General Court's
66-58, 101.	Committee.
67-57, 65.	Taylor, Dr. John, 275.
68-58, 65.	Thaxter, Col. Samuel, 147, 148, 164,
	180, 204. See General Court's
69-63.	
70-210, 212.	Committee.
71-67.	Thayer, Col., 144.
72-5.	Third Division laid out, 174, 175.
	Thirstin, Richard, 239.
73-69.	Thirsein, Kichard, 200.
76-52, 244.	—, see Thurstin.
77—45, 160.	Thurlo, Capt. William, 251, 262.
78 <b>—1</b> 60.	Thurstin, Thurstain, 19, 38, 81, 89,
79—200, 205.	238, 245, 246, 254, 255, 311.
	Doniel 14 01 09 100
80-1, 38, 80, 200.	—, Daniel, 44, 91-93, 166.
81-200, 201, 207.	—, Dea., 261.
82-28.	Tophet Swamp, 196, 259.
83—138.	Town of Lunenburg, 312, 313.
	Town's Committee 277 220
84—138.	Town's Committee, 277, 320.
85-121.	Towns, Nathan, 51.
86-111, 149, 150.	Trespasses, 195, 268.
	7

Turkey Hill Meadows, 94, 232. Whitney, Zachariah, 242, 329. Tyler, Nathan, 330, 331. Whittemore, Benjamin, 164, 181. –. David. 327. Wilder, 250. UNACHUALEM, Uncachawalonk, Uncachewalunk, Uncachulem, 210. —, Ebenezer, 178. -, Joseph, 170, 178. 248, 262.Upton, 166, 240. Willard, Col. Aaron, 195, 247-252, 261, 262, 264-273, 275, 278-280, 282, 285-291, 293, 296, 305, 323, WAIR, 243. Waite, David, 26, 37, 137, 163. Walker, Capt. Joshua, 343. 364. Nathaniel, 181, 182, 184. —, Mrs. Aaron, 278. Wallis, William, 70, 105-108, 118, 137, 170, 212, 227, 333. Warren, E., Jr., 350, 351, 362. —, Jacob, 219. —, Abraham, 253, 254, 274. —, Capt., 25, 63, 67, 149. —, Madam Hannah, 46, 65, 66, 202. —, Samuel, 29. Lieut., Ensign, Capt. Jonathan, 22, 25, 39, 43, 93-95, 103, 116, Welch, Jacob, 307, 308. 135-137, 151, 163, 166, 170-172, 174, 189, 190, 204, 213, 232-235; Wendell, Jacob, Esq., 65. West Line, 132, 156-160, 165, 199. See Westminster Line. 1-6, 8-10, 12, 13, 15-21, 24-53, 55, Westminster Line, 245, 249, 250. 56, 58, 60-74, 77-84, 86-88, 90-95, 97-108, 110-115, 117, 119-121, 123-133, 135-140, 142-175, 177-See West and South Lines. Weston, see Jones, Lieut. Josiah. W.therbee, 256. 180, 187, 189, 197-203, 205-214, 216-222, 226-236, 238-241, 246. -, Ensign Ephraim, 13-16, 20, 74, -, Capt., Col. Josiah, 28, 31, 32, 76, 141; 165, 177, 180, 189. 34, 37, 42-44, 46, 63, 67, 68, 89, —, Ephraim, 192, 251, 364. —, Hezekiah, 239. 96, 106, 113, 115, 118, 149, 156, —, Paul, 192. 164, 199, 204-214, 222, 223, 237, Wetherbee's Mills, 262. 249, 292, 328; 1, 3-10, 12-21, 23, Wheeler, Aaron, 327. 25-31, 33-47, 49-58, 60, 62-75, 77-— and Ball, 205, 222, 224, 260. —, Ebenezer, 138-141, 223, 224, 86, 88, 91, 92, 96-106, 108, 110-116, 119-152, 154-165, 167-190, 107-203, 205-208, 210-216, 221-225, 227, 228, 234.

—, Hon. Josiah, 44-46, 53, 109, 130, 160, 211, 238, Son Sonad 234. See Wheeler and Ball. —, George, 86, 150, 202, 343, 350. —, Jonathan, 3, 28, 128, 129, 165, 234. 130, 160, 214, 236. See Secreta-–, William, 86, 88. ry's Land. -, Josiah, 262, 285. White, Charles, 192. -, John, 28, 128, 132, 192, 218. Woburn Farm, 29, 30, 34, 37, 39, -, Dea. Josiah, 123, 216, 235, 248. 41, 43, 71, 109, 130, 135, 141, 143, 145, 153, 154, 210, 211. Whiting, Esek, 359. Whitney, 102, 262. —, Gore of Land by, 109. Wood, John, 44, 46, 130. ---, Abraham, 45, 52. —, John, 100, 120, 131, 133, 134. —, Jonathan, 78, 80, 81, 83, 85, –, Jonathan, 262. —, Joseph, 160, 236. Woodman, Capt. Jonathan, 27, 28, 54, 118, 128. 170, 171, 221, 227, 236. —, Jonathan, Jr., 85. —, Stephen, 314, 316, 318, 321, 326, 329, 331, 334-340, 343, 344, Woods, Nathaniel, 96, 98-100, 124. Worcester, 329. Wyman, John, 243. 346-348, 351, 352, 355.

PLATES.

frontispiece opp. 123

opp. 320


Presentation, .

Folio 64, first page, . . . Page 125 of Second Part, .



± \

3 9999 04852 958 8



.

.

